### FISCALYEAR 2025 ANNUALPLAN

INTEGRATED ECOSYSTEM RESTORATION AND HURRICANE PROTECTION IN COASTAL LOUISIANA



With the passage of Act 8 of the First Extraordinary Session of 2005 (Act 8), the Louisiana legislature mandated the integration of hurricane protection activities (e.g., levee construction) and coastal restoration activities (e.g., river diversions or marsh creation). Act 8 also created the Coastal Protection and Restoration Authority Board (CPRA Board) and tasked it with oversight of these activities. The Office of Coastal Protection and Restoration (OCPR) was designated as the implementation arm of the CPRA Board. To avoid confusion, the 2012 Louisiana legislature changed the name of the state agency from OCPR to the Coastal Protection and Restoration Authority (CPRA).

The CPRA Board, with the assistance of CPRA, is required by Act 523 of the 2009 Regular Legislative Session, amended by Act 604, to produce an Annual Plan that inventories projects, presents implementation schedules for these projects, and identifies funding schedules and budgets. This Fiscal Year 2025 Annual Plan provides an update on the state's efforts to protect and restore its coast and describes the short-term and long-term results that citizens can expect to see as the state progresses toward a sustainable coast.

Act 570 of the 2018 Regular Session, enacting La. R.S. 49:214.8.1, et seq., transferred the responsibilities of the Atchafalaya Basin Research and Promotion Board and the Atchafalaya Basin Program from the Department of Natural Resources to the Coastal Protection and Restoration Authority, which will perform and exercise the powers, duties, functions, and responsibilities of the Program as provided by law. The annual basin plan is included in the Annual Plan: Integrated Ecosystem Restoration and Hurricane Protection in Coastal Louisiana produced each year by the Coastal Protection and Restoration Authority.

Fiscal Year 2025 Annual Plan: Integrated Ecosystem
Restoration and Hurricane Protection in Coastal Louisiana.
Submitted to the Senate Natural Resources Committee; House
Natural Resources and Environment Committee; Senate
Transportation, Highways and Public Works Committee; House
Transportation, Highways and Public Works Committee by The
Coastal Protection and Restoration Authority of Louisiana.
In accordance with R.S. 49:214.5.3 and R.S. 49:214.6.1

### FISCAL YEAR 2025 ANNUAL PLAN



### ETTER FROM THE CHAIRMAN

Fellow Louisianans,

I am excited to introduce myself as Gordy Dove, Chairman of the Louisiana Coastal Protection and Restoration Authority (CPRA). Born and raised in Houma, Louisiana, I know firsthand the unique challenges Louisiana's coast faces, and I am committed to aggressively and responsibly safeguarding it for generations to come. As a legislator representing south-central Louisiana, I was proud to support the first two Coastal Master Plans, and as Terrebonne Parish President, my administration worked with CPRA to improve flood protection and create new land through various flood protection and marsh creation projects.

It is with great pride that I present the latest iteration of the CPRA Annual Plan. Although we continue to face ever-evolving challenges across our coast, Louisiana is making historic progress in preserving our fragile coastline, rebuilding what has been lost, and protecting our communities from the threat of coastal land loss.

The Fiscal Year 2025 Annual Plan is the largest single-year investment in our coast to date, with \$1.71 billion allotted to the design, engineering, and construction of 136 projects, and ongoing operation, maintenance, and monitoring of an additional 190 completed projects across coastal Louisiana.

In 2023, some of the largest, most transformational projects came to life across our coast. In August, we broke ground on the Mid-Barataria Sediment Diversion, and in May, we completed the Spanish Pass Marsh Creation and Ridge Restoration project, which created over 1,600 acres of new land near Venice, Louisiana. It is the largest dredging project by volume ever implemented by CPRA.

Construction is also underway on the Lake Borgne Marsh Creation project that, upon completion in 2025, will create over 2,700 acres of new land and will be the largest marsh creation project by acreage ever built by CPRA.

Significant strides were also made on the Morganza to the Gulf flood protection system to protect vulnerable communities along our central coast that were hit hard by Hurricane Ida in 2021. In Cameron, Calcasieu, and Vermilion parishes, the Southwest Coastal program to raise homes and create more resilient communities continues to push forward towards construction.

Progress also continues on two major projects being constructed in tandem – the West Shore Lake Pontchartrain Hurricane Protection project and the River Reintroduction into Maurepas Swamp. In January, the U.S. Army Corps of Engineers officially selected the River Reintroduction into Maurepas Swamp project as a mitigation feature for West Shore Lake Pontchartrain through an innovative partnership that will reduce overall costs for the state. Together, these projects will offer 100-year storm protection for thousands of Louisiana residents and revitalize a beloved piece of our Sportsman's Paradise.

Notably, 2023 represents a monumental milestone for CPRA and our state. In May, the Louisiana Legislature unanimously approved the latest iteration of the state's Coastal Master Plan. The plan represents CPRA's most innovative, comprehensive plan yet that outlines an aggressive response to our land loss crisis as well as future protection priorities. This Fiscal Year 2025 Annual Plan is the first to be guided by the 2023 Coastal Master Plan.

With each year, Team CPRA continues to strive for greater innovation and effectiveness in all facets of our coastal program. We take great pride and responsibility in our charge to implement impactful projects that fundamentally change the outlook of our state, letting science guide decision-making every step of the way. We are grateful for the continued support of our state's leaders and the trust Louisianans give to us to safeguard a place unlike anywhere else in the world. We look forward to another record-breaking year as we implement the projects and priorities outlined in this Annual Plan.

Sincerely,

The Water Campus 150 Terrace Avenue Baton Rouge, LA 70802 (225) 342-7308 www.coastal.la.gov Gorden & Dave

Gordon "Gordy" Dove Chairman of the Board, Coastal Protection and Restoration Authority

### OUR BOARD

Gordon "Gordy" Dove

**CPRA Chairman** 

**Tyler Gray** 

Secretary, Louisiana Department of Natural Resources

Joe Donahue

Secretary, Louisiana Department of Transportation and Development Edward Knight, Designee

**Madison Sheahan** 

Secretary, Louisiana Department of Wildlife and Fisheries Tyler Bosworth, Designee

Aurelia Giacometto

Secretary, Louisiana Department of Environmental Quality

Susan Bonnett Bourgeois

Secretary, Louisiana Department of Economic Development

Dr. Mike Strain

Commissioner, Louisiana Department of Agriculture and Forestry Joey Breaux, Designee

**Taylor Barras** 

Commissioner, Louisiana Division of Administration Gina Campo, Designee

Jacques Thibodeaux

Director, Governor's Office of Homeland Security and Emergency Preparedness **Tim Temple** 

Commissioner, Louisiana Department of Insurance

**Billy Nungesser** 

Lieutenant Governor

**Tony Alford** 

Governor's Advisory Commission

Scott Burke

Representative of Barataria Basin

**Dwayne Bourgeois** 

Representative of Terrebonne Basin

**Guy McInnis** 

Representative of Breton Sound Basin

Stephen Sagrera

Representative of Teche/Vermilion Basin

**Bill Bubrig** 

Representative of Mississippi Delta Basin

**Monica Gorman** 

Representative of Pontchartrain Basin

William "Bill" Hidalgo

Representative of Atchafalaya Basin

**Laurie Cormier** 

Representative of Calcasieu/Sabine Basin

**Senator Bob Hensgens** 

**Designee of Senate President** 

Representative Jerome Zeringue

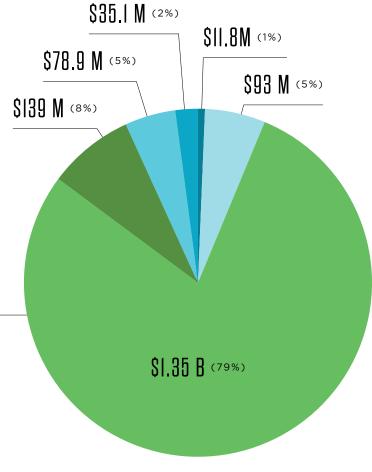
Designee of Speaker of the House



CPRA: COMMITTED TO OUR COAST	01
Annual Plan	03
History	05
Major Events	07
Funding	09
Objectives	11
PROGRESS & PLAN	13
By the Numbers	
Past, Present, & Future	
2023 Coastal Master Plan	
FLOOD PROTECTION & RISK REDUCTION	21
Morganza to the Gulf Hurricane Protection	
West Shore Lake Pontchartrain Hurricane Protection	
Lower Lafitte Tidal Protection	
Southwest Coastal Louisiana	
Southwest Coustal Edulation	23
BARRIER ISLAND & SHORELINE RESTORATION	71
Biloxi Marsh Living Shoreline	
Bucktown Living Shoreline	
Chandeleur Island Restoration	
Freshwater Bayou Shoreline Protection	
Freshwater bayou shoreline Protection	39
MARCH CREATION	41
MARSH CREATION	
Spanish Pass Marsh Creation	
Lake Borgne Marsh Creation	
LaBranche Marsh Creation	
No Name Bayou Marsh Creation	
Bayou Grande Cheniere Marsh Creation	
Long Point Bayou Marsh Creation	53
RIVER REINTRODUCTION & HYDROLOGIC	
RESTORATION	
River Reintroduction into Maurepas Swamp	
Mid-Barataria Sediment Diversion	
Mid-Breton Sediment Diversion	
Henderson Lake Water Management Unit Spoil Bank Gapping	
Central Wetlands Hydrologic Restoration	
Cameron Creole Maintenance Storm Damage Repairs Project	67
COASTAL INITIATIVES	
Recreational Use Projects	
Atchafalaya Basin Annual Plan	
Louisiana National Estuarine Research Reserve	75
FISCAL YEAR 2025	77
APPENDICES	. 123

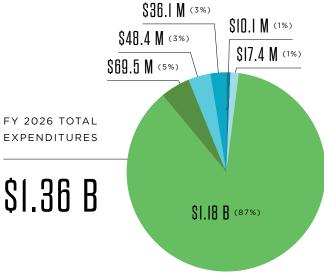
### FY 2025 SUMMARY

CPRA is required by Act 523 of the 2009 Regular Legislative Session, amended by Act 604, to produce an Annual Plan that inventories projects, presents implementation schedules for those projects, and identifies funding schedules and projected expenditures. CPRA revenues are based on projections; expenditures occur only IF and WHEN projected revenues are received.



FY 2025 TOTAL EXPENDITURES

### \$1.71 BILLION



OPERATION, MAINTENANCE & MONITORING

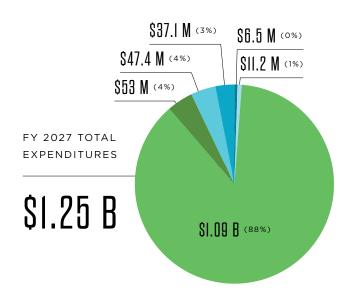
ONGOING PROGRAMS & INITIATIVES

OPERATING COSTS

PLANNING

CONSTRUCTION

ENGINEERING & DESIGN



### **ACTIVE PROJECTS**

### 136 TOTAL ACTIVE PROJECTS:

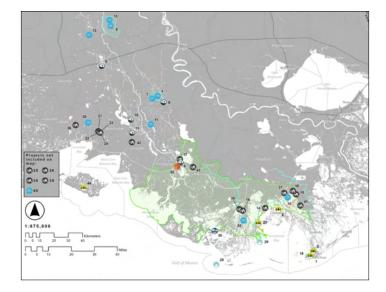
- 8 IN PLANNING
- 45 IN E&D
- 83 IN CONSTRUCTION (C)

### SOUTHWEST REGION

17 ACTIVE PROJECTS: 1 IN PLANNING. 8 IN E&D. 8 IN CONSTRUCTION (C)

### SOUTH CENTRAL REGION

44 ACTIVE PROJECTS: 3 IN PLANNING, 15 IN E&D, 26 IN CONSTRUCTION (C)



### **CWPPRA PHASE I PROJECTS**

- Sabine Refuge Marsh Creation Cycles 6 & 7
- East Cove Marsh Creation

### **CWPPRA PHASE II PROJECTS**

- No Name Bayou Marsh Creation & Nourishment (C)
- South Grand Chenier Marsh Creation Baker Tract

### WRDA PROJECTS

Southwest Coastal Louisiana (C)

### STATE-ONLY PROJECTS

- 6 Cameron Gulf Shoreline Protection (C)
- Schooner Bayou Restoration
- 8 White Lake Shoreline Protection
- 9 North Vermilion Bay Shoreline Protection (C)
- East Rainey Marsh Creation
- 11 Vermilion Parish Ridge Restoration & Shoreline Protection
- Cheniere Au Tigre Shoreline Protection Gap Closure (C)
- Cheniere Au Tigre Ridge Restoration (C) 13
- State Refuge Restoration 14

### **RESTORE PROJECTS**

- 15 Calcasieu-Sabine Large-Scale Marsh & Hydrologic Restoration (C)
- Rockefeller Shoreline Protection RESTORE Parish Matching (C)
- White Lake Conservation Area Master Plan

Bank Stabilization



Non-Structural Risk Reduction



Barrier Island Restoration



Oyster Reef Restoration



Diversion



Ridge Restoration



Hydrologic Restoration



Shoreline Protection



Landbridge



Structural Risk Reduction



Marsh Creation



Misc.

### **CWPPRA PHASE I PROJECTS**

Port Fourchon Marsh Creation

### **CWPPRA PHASE II PROJECTS**

- Island Road Marsh Creation & Nourishment (C)
- West Fourchon Marsh Creation (C)

### STATE-ONLY PROJECTS

- East Grand Lake Upper Region (C)
- Boy Scouts of America Swamp Base Boat Launch (C)
- Bayou Pigeon Boat Launch (C)
- Murphy Lake Depth Restoration
- Point Coupee Drainage Improvements (C)
- Cajun Coast Welcome Center Trail
- 10 Sandy Cove Boat Launch
- 11 Dredge Big Bayou Pigeon
- 12 Grimmett Canal
- 13 Pointe Coupee Water Flow Improvements
- Morganza to the Gulf (C)
- Larose to Golden Meadow System 15 Improvements (C)
- Reach L Mitigation (C)
- 17 St. Mary Back Lakeside Flood Protection
- 18 MTG Levee Improvements - TLCD (C)
- 19 West Belle Headland Repairs (C)
- Rodere Canal Water Control Structure (C)
- Little Valley Bayou Flood Protection Project (C)
- George Lancon Flood Protection Project (C)
- Rutton Rill Road Flood Protection Project (C)
- Stumpy Bayou Flood Protection Project (C)

### HSDRRS & OTHER FEDERAL PROTECTION PROJECTS

- Alexandria to the Gulf Feasibility Study
- Morganza Upper Basin Feasibility Study

### DEEPWATER HORIZON NRDA PROJECTS

- Terrebonne Basin Ridge & Marsh Creation - Bayou Terrebonne Increment (C)
- Raccoon Island Restoration
- Terrebonne HNC Island Restoration (C)
- Bayou Dularge Ridge & Marsh
- Chitimacha Boat Launch (C)

### **NFWF PROJECTS**

Increase Atchafalaya Flow to Eastern Terrebonne

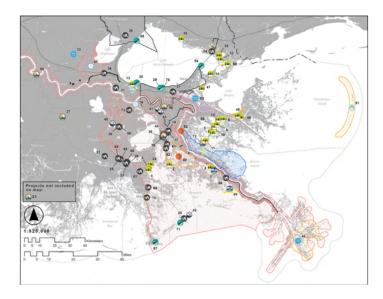
### **RESTORE PROJECTS**

- Houma Navigation Canal Lock Complex (C)
- Grand Bayou Freshwater Reintroduction

### **GOMESA PROJECTS**

- MTG Reach E Levee Lift (C)
- Recertification System
- Grand Bayou Pump Station (C)
- 38 Jefferson Canal Flap Gate (C) 39 Lakeside Project Improvements
- St. Mary Hydrologic Restoration
- 41 Section A West Improvements (C)
- 42 Bayou Teche Floodgate (C)
- Amelia Levee
- Marsh Island Barrier Marsh Creation

### 75 ACTIVE PROJECTS: 4 IN PLANNING, 22 IN E&D, 49 IN CONSTRUCTION (C)



### **CWPPRA PHASE I PROJECTS**

- Grand Bayou Ridge & Marsh Restoration Increment 2
- Northeast Turtle Bay Marsh Creation Extension
- Northwest Little Lake Marsh Creation
- Northwest Little Lake Extension
- North Delacroix Marsh Creation & 5 Terracing
- 6 Yscloskev Marsh Creation
- South Delacroix Marsh Creation

### **CWPPRA PHASE II PROJECTS**

- Grand Bayou Ridge & Marsh 8 Creation (C)
- Mid Breton Land Bridge Marsh 9 Creation & Terracing (C) East Delacroix Marsh Creation &
- 10 Terracing (C)
- 11 Breton Landbridge Marsh Creation
- Reggio Marsh Creation & 12 Hydrologic Restoration (C) 13 LaBranche East Marsh Creation<sup>1</sup>
- (C) St. Catherine Island Marsh 14 Creation & Shoreline Protection
- (C) Bayou Cane Marsh Creation (C) 15

### WRDA PROJECTS

LCA Modification of Davis Pond Diversion

### STATE-ONLY PROJECTS

- Rosethorne Tidal Protection (C)
- Pailet Basin Tidal Protection (C) 18
- Crown Point Tidal Protection (C) 19
- 20 Grand Isle Back Levee
- Plaquemines Parish Drainage Improvements (C)
- 22 Lockport to Larose Reach B1 (C)
- Ted Gisclair Lock Structure (C) 23
- Northwest Little Lake Marsh Creation Increment 2
- MTG Levee Improvements NLLD (C)
- St. Charles Parish Crawford Canal/ Sunset Pump Station (C)
- Sugar Ridge Pump Station (C)
- Industrial Park Avenue Improvements (C)
- Jefferson Parish Bucktown Living Shoreline Protection (C)
- LaBranche Shoreline Protection (C)
- Montz Pump Station (C)
- Fritchie Marsh Salt Bayou Marsh Creation
- Amite River Diversion Canal Swamp Restoration

### **HSDRRS & OTHER FEDERAL** PROTECTION PROJECTS

- 34 New Orleans to Venice (C)
- New Orleans to Venice Mitigation - Plaguemines Non-Federal (C)
- Lafitte Area Flood Risk Feasibility Study
- 37 SELA - Overall (C)
- West Shore Lake Pontchartrain, 38 Louisiana Hurricane Protection (C)
- South Tangipahoa Feasibility 39 Study

### DEEPWATER HORIZON **NRDA PROJECTS**

- 40 Mid-Barataria Sediment Diversion (C)
- Bayou Segnette State Park Improvements (C)
- Grand Isle State Park
- Improvements (C) WHARF Phase 1 (C)
- Louisiana Wetlands Education 44 Center (C)
- Des Allemands Boat Launch (C) 45
- Bird's Foot Delta Hydrologic Restoration
- Golden Triangle Marsh Creation 47 (C)
- Bayou LaLoutre Ridge Restoration & Marsh Creation (C)
- 49 Lake Borgne Marsh Creation -Increment 1 (C)
- East Orleans Landbridge Restoration
- Chandeleur Island Restoration Project

### DEEPWATER HORIZON **NFWF PROJECTS**

52 Mid-Breton Sediment Diversion

### NON-DEEPWATER HORIZON **NFWF PROJECTS**

- 53 Central Wetlands Hydrologic Restoration
- Irish Bayou Living Shoreline

### **RESTORE PROJECTS**

- Lake Lery Marsh Creation (Phase 55 2) (C)
- Lowermost Mississippi River 56 Management Program
- River Reintroduction into Maurepas Swamp (C)
- Manchac Landbridge (Rock Breakwater) Shoreline Protection (C)

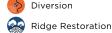
### **GOMESA PROJECTS**

- Sunset Levee Upper Barataria Risk Reduction (UBRR) (C)
- Pumping Capacity Improvements Phase 1 (C)
- Goose Bayou Tidal Protection (C)
- 62 Lower Lafitte Tidal Protection (C)
- Storm Surge Risk Reduction for 63 Reach E-North (SLLD) (C)
- Section D Storm Surge Risk 64 Reduction (C)
- 65 Ludevine Pump Station (C)
- Section F Berm Improvement (C) 66
- Port Fourchon Shoreline Protection (C)
- MTG Eastern Tie-in Levee Improvements (C)
- Bay Adams Marsh & Ridge Restoration
- Section A East Increment
- Improvement (C) Grand Isle Shoreline
- East Bank Sediment Transport
- T-Wall for Cousins Pump Station 73
- St. Tammany Storm Surge Risk Reduction
- Jefferson Parish Lakefront Shoreline Protection (C)
- Includes funding originally allocated to LaBranche Central Marsh Creation (PO-0133).





Barrier Island Restoration Oyster Reef Restoration





Hydrologic Restoration



Shoreline Protection Landbridge



Structural Risk Reduction



Marsh Creation



Misc.



# COMMITTED TO OUR COAST

### ANNUAL PLAN

A companion to Louisiana's Comprehensive Master Plan for a Sustainable Coast details a snapshot of the yearly progress of the Louisiana Coastal Protection and Restoration Authority (CPRA). The Annual Plan presents projected revenues and expenditures for the next three fiscal years, providing an opportunity to document progress toward protection and restoration and highlight anticipated project activity and implementation schedules.

The Coastal Master Plan's \$50 billion budget allows CPRA to identify, plan, and prioritize projects based on need and alignment with its objectives, yet it is important to note that the state does not possess all \$50 billion at the time the plan is created. Thus, the Annual Plan enables CPRA to lay out in greater detail the short-term goals and expected expenditures, providing a more granular representation of how available funding will be spent on an annual basis.

This methodology and process allows CPRA to compare, select, and prioritize projects for implementation—thoroughly vetting each proposed project and idea to ensure we build the best possible projects.

"Our Fiscal Year 2025 Annual Plan is another testament to **CPRA's ongoing commitment** to safeguarding Louisiana's coast using a wide array of comprehensive protection and restoration methods. Through the planning and implementation of strategic projects, from large-scale sediment diversions and regional storm protection systems to segmented breakwaters and barrier island shoreline projects. this plan articulates a clear vision forward to fortify our land, preserve our ecosystems that sustain diverse wildlife, and increase the strength and resiliency of our communities."

Glenn Ledet, CPRA Executive Director








### VIEW THE INTERACTIVE ANNUAL PLAN

AP25.COASTAL.LA.GOV





Dredging activity at Long Point Bayou

### HISTORY

After Hurricanes Katrina and Rita devastated the Gulf Coast in 2005, Louisiana formed the Coastal Protection and Restoration Authority (CPRA) as the single state entity tasked with setting priorities and overseeing efforts to achieve comprehensive coastal protection and restoration in our state. Prior to this, efforts were handled by various local and state government entities with limited budgets and minimal coordination – and our coast was paying the price.

In response, the Louisiana Legislature created CPRA and charged the agency with creating Louisiana's first-ever *Comprehensive Master Plan for a Sustainable Coast*, known as the Coastal Master Plan. For the first time in Louisiana's history, a single state authority was driving coastal restoration and hurricane protection by marshaling the expertise and resources of the Department of Natural Resources, the Department of Transportation and Development, the Department of Wildlife and Fisheries, and other state agencies to speak with one clear voice for the future of Louisiana's coast.

Working with federal, state, and local governments and agencies, CPRA's vision is to establish a safe and sustainable coast that will protect our communities, our nation's critical infrastructure, and our bountiful natural resources for generations to come.

To that effect, CPRA is required by Act 523 of the 2009 Regular Legislative Session to produce an Annual Plan that inventories projects, presents implementation schedules for these projects, and identifies funding schedules and budgets. This Fiscal Year (FY) 2025 Annual Plan provides an update on the state's efforts to protect and restore its coast and describes the short- and long-term results expected as progress is made.

The FY 2025 Annual Plan is the first Annual Plan to fall under the 2023 Coastal Master Plan, which was unanimously approved by the Louisiana Legislature in spring 2023. The 2023 Coastal Master Plan reflects a dynamic landscape that has faced major storms and accounts for completed coastal projects since the last Coastal Master Plan update in 2017.





Levee work on Lower Lafitte Tidal Protection



Bucktown Living Shoreline Construction



### MAJOR EVENTS

### SPRING 1927

### THE GREAT FLOOD OF 1927

The flooding of the lower Mississippi River Valley in 1927 is considered one of the worst natural disasters in the history of the United States. More than 23,000 square miles of land flooded, over half a million people were displaced, and nearly 250 people died.

This catastrophic event emphasized the need for a governing agency to prioritize flood control for the Mississippi River, which has led to coordinated management efforts that encompass navigation, ecosystem restoration, and more.

### MAY 1928

### FLOOD CONTROL ACT OF 1928

This act authorized the U.S. Army
Corps of Engineers (USACE) to design
and construct projects that help
control flooding of the Mississippi
River and its tributaries, putting a
historic focus on riverine flood control
through the largest public works
appropriation ever authorized.

### JANUARY 1929

### BONNET CARRÉ SPILLWAY

USACE began building the Bonnet Carré Spillway in 1929 as part of the federal Mississippi River and Tributaries Project, a flood-control program to supersede the levee system constructed in the 18th and 19th centuries. The structure was completed in 1931 and was first opened in 1937. The structure is designed to divert water from the Mississippi River to Lake Pontchartrain during times of high water to provide flood protection to downriver communities, including New Orleans.

### SEPTEMBER 1965

### **HURRICANE BETSY**

Hurricane Betsy struck New Orleans and greater south Louisiana in 1965, leaving behind major flooding, loss of life, and property damage. The storm became the first billiondollar hurricane, causing \$1.2 billion in damage. In response, Congress directed USACE to build a massive flood-protection system for New Orleans. While that became the foundation of the modern system, the effort failed 40 years later during Hurricane Katrina given a lack of adequate design, investment, and maintenance.

### **APRIL 1990**

### CWPPRA "THE Breaux act"

U.S. Senators John Breaux and J. Bennett Johnston, of Louisiana, presented their case to save the state's vanishing wetlands in 1990, persuading Congress to enact the Coastal Wetlands Planning, Protection and Restoration Act (CWPPRA). Often referred to as "The Breaux Act," CWPPRA launched the first major federal restoration efforts along Louisiana's coast. CWPPRA was the first program to provide a recurring source of federal funds.

### AUGUST/SEPTEMBER 2005

### HURRICANES Katrina and rita

Category 5 Hurricanes Katrina and Rita struck the Gulf Coast in 2005, resulting in more than 1,400 deaths in Louisiana, damaging more than 200,000 homes, displacing one million residents, and destroying 200 square miles of marsh. The hurricanes disrupted the national economy, spiking fuel prices, reducing energy reserves, and slowing global shipments.

The widespread impact of the storms highlighted the need to improve Louisiana's hurricane protection systems and restore the destroyed wetlands. Given the importance of the region to the nation, the federal government agreed to support recovery efforts in Louisiana following the hurricanes. Federal officials requested the state create a central authority for oversight of all funds and coastal restoration activities, as well as a coordinated plan of action with clear, achievable goals.

### FORMATION OF THE COASTAL PROTECTION AND RESTORATION AUTHORITY

Meeting in a special session to address recovery issues following Hurricanes Katrina and Rita, the Louisiana Legislature restructured the state's Wetland Conservation and Restoration Authority to form CPRA in December 2005.

### MAY 2007

### INITIAL COMPREHENSIVE MASTER PLAN FOR A SUSTAINABLE COAST

In its first-ever iteration of a defined plan for sustaining Louisiana's coast, CPRA outlined its strategy to coordinate small- and large-scale protection, restoration, and riskreduction efforts coastwide. This initial plan laid the groundwork for a consolidated restoration effort, established focus and guidelines for planning, and set up a framework for project implementation that ensures CPRA puts the best projects for our state on the map. Subsequent iterations were approved unanimously by the Louisiana Legislature in 2012, 2017, and 2023 with updates to reflect advancements in science and technology, along with the updated state of our dynamic coast. The 2029 Coastal Master Plan is currently under development.

### APRIL 2010

### DEEPWATER HORIZON OIL SPILL

A catastrophic oil rig explosion in the Gulf of Mexico resulted in 134 million gallons of oil being released into the ocean, tragic death and injury of numerous crew members, millions of dollars in damage to our ecosystems and economy, and a wide range of adverse health effects to marine mammal, bird, fish, seafood, and other coastal wildlife populations. This event was one of the worst environmental disasters in U.S. history.

### APRIL 2016

### DEEPWATER HORIZON OIL SPILL SETTLEMENT

The U.S. District Court for the Eastern District of Louisiana approved a settlement agreement and consent decree allocating billions in funding for claims related to natural resource damages under the Oil Pollution Act, Clean Water Act civil penalties, and the state's various economic claims. This settlement, combined with prior Deepwater Horizon oil spill-related settlements and recoveries, totaled approximately \$8.7 billion to be distributed in annual increments from 2017 to 2031 to rectify economic damages and provide for coastal restoration.

Because Louisiana's leaders established the Coastal Master Plan framework long before the oil spill, projects were already identified, planned, and, in some cases, designed – making them ready for implementation as soon as funding was available.

### MAY 2021

### COMPLETION OF THE HURRICANE STORM DAMAGE RISK REDUCTION SYSTEM (HSDRRS)

After nearly two decades, construction was complete on the comprehensive system of protective floodwalls, levees, and floodgates that provides storm surge protection from extreme and severe weather events for nearly a million people and some \$170 billion in assets in the Greater New Orleans area. The \$14.5 billion Hurricane Storm Damage Risk Reduction System was completed in 2021 and turned over to CPRA for operation in 2022.

Upon completion, the system built to safeguard the densely-populated area from devastating storm surge and hurricane forces was immediately tested by Hurricane Ida, one of the strongest hurricanes to ever make landfall in Louisiana.

### MAY 2023

### UPDATED COMPREHENSIVE MASTER PLAN FOR A SUSTAINARIE COAST

Building on advancements of previous plans, the 2023 Comprehensive Master Plan for a Sustainable Coast leverages innovative improvements to evaluation and planning tools, incorporates the best available science, and is rooted in stakeholder engagement. The Louisiana Legislature, once again, unanimously approved the 2023 Coastal Master Plan.

The Coastal Master Plan is implemented through yearly plans that outline the agency's priorities for the upcoming fiscal year and includes projections for an additional two years in the future. Projects are funded through multiple sources allocated to CPRA through various state and federal programs, agencies, initiatives, and organizations. Most funding sources have specific guidelines dictating how they can be used.



### STATE MINERAL REVENUE

(RECURRING)

Used to match Louisiana's funding responsibility for CWPPRA projects and fund agency programs and operations.

### STATE SURPLUS FUNDS

Coastal protection and restoration is one of six eligible uses of surplus funds, which are available after fiscal years when the state Treasury receives more revenue than budgeted to expend.



### COASTAL WETLANDS PLANNING, PROTECTION AND RESTORATION ACT [CWPPRA]

(RECURRING)

Federal funds used for the planning and implementation of projects that create, protect, restore, and enhance wetlands in coastal Louisiana. Funds are derived through the Sport Fish Restoration and Boating Safety Trust Fund. The state provides a 15% match.



### GULF OF MEXICO ENERGY SECURITY ACT [GOMESA]

(RECURRING)

Federal revenues derived from offshore oil and gas production are shared with the four Gulf producing states, their coastal political subdivisions, and the Land and Water Conservation Fund. In Louisiana, funds have been constitutionally dedicated to the Coastal Protection Trust Fund. The state receives its GOMESA payment each spring based on revenues generated during the prior federal fiscal year.



### NATIONAL FISH AND WILDLIFE FOUNDATION (NFWF)

A total of \$1.27 billion was allocated to the National Fish and Wildlife Foundation for Louisiana as a result of criminal plea agreements associated with the *Deepwater Horizon* oil spill. These funds may only be used to fund barrier island restoration or sediment diversions from the Mississippi and Atchafalaya Rivers.



### NATURAL RESOURCES DAMAGE ASSESSMENT (NRDA)

A total of \$5 billion in settlement funds used for *Deepwater Horizon* oil spill restoration activities. This funding stream is overseen by the Louisiana Trustee Implementation Group (LA TIG), who approves restoration and implementation plans that utilize these funds. These funds will be received annually over the 15-year period ending April 4, 2031.



### RESOURCES AND ECOSYSTEMS SUSTAINABILITY, TOURIST OPPORTUNITIES, AND REVIVED ECONOMIES OF THE GULF COAST STATES ACT (RESTORE)

Four funding streams managed by the RESTORE Council (Council-Selected Restoration Component and Spill Impact Component), and the U.S. Treasury (Direct Component and Centers of Excellence Component), account for 80% of the *Deepwater Horizon* oil spill Clean Water Act civil penalties. These funds will be received over the 15-year period ending April 4, 2031.

Louisiana's share of the RESTORE Trust Fund is as follows:

- Direct Component: approximately \$261 million by 2031
- Spill Impact Component: approximately \$551.5 million by 2031
- Council-Selected Restoration Component: \$184 million to date
- Centers of Excellence Component: approximately \$29 million by 2031



### **OBJECTIVES**

The individuals who live, work, and play in coastal Louisiana all cherish it for different reasons. The coast belongs to residents, fishermen, industry representatives, sportsmen, scientists, elected officials, engineers, and more. All of these stakeholders bring diverse viewpoints and ideas to the table. As such, it is imperative that CPRA use a comprehensive, impartial approach in selection and implementation of projects, driven by the best-available science. Our planning process incorporates valuable feedback resulting in a plan that is based on a variety of factors, goals, and objectives in order to protect the cultural heritage and landscape we all agree is too important to lose.

CPRA's objectives are used as a guide and vetting mechanism for prioritizing and implementing all protection and restoration efforts.

With these objectives guiding decision making, the projects highlighted in this Annual Plan are exemplary measures of CPRA's commitment to prioritizing and delivering complementary solutions to complex, urgent problems while considering many factors to protect and preserve the culture, communities, and ecosystems vital to our success.







### NATURAL PROCESSES

Harness natural processes to return our coastal ecosystem to a more sustainable, natural environment.



### FLOOD PROTECTION

Reduce economic losses from storm surge-based flooding to residential, public, industrial, and commercial infrastructure.



### **COASTAL HABITATS**

Provide habitats suitable to support an array of commercial and recreational activities coastwide.



### **CULTURAL HERITAGE**


Sustain the unique cultural heritage of coastal Louisiana by protecting historic properties and traditional living cultures and their relationships to the natural environment.



### **WORKING COAST**

Promote a viable working coast to support regionally and nationally important businesses and industries.







# PROGRESS & PLAN FY 2025 ANNUAL PLAN

## SI.71 BILLION INVESTMENT IN OUR COAST

\$1.35 BILLION ALLOCATED FOR CONSTRUCTION

### 19 DREDGING PROJECTS SLATED FOR 69.1 MILLION CUBIC YARDS

SLATED FUR CONSTRUCTION TOTALING

OF OFDIMENT TO ODEATE OD NOUDIOU MODE TUAN

OF SEDIMENT TO CREATE OR NOURISH MORE THAN

### 12,770 AGRES

# ACTIVE Sources GNO In Contract of the Contract

93% PROJECT ASSOCIATED EXPENDITURES **PLANNING** 

8 PROJECTS • \$11.8 MILLION

**ENGINEERING & DESIGN** 

45 PROJECTS • \$93 MILLION

CONSTRUCTION

83 PROJECTS

\$1.35 RILLION

167,481 ACRES BENEFITED

121 MILES OF LEVEE

OM&M

190

COMPLETED

**PROJECTS** 

\$139 MILLION

PROJECTS WILL SUPPORT

### 11,312 DIRECT JOBS \$670 MILLION IN LABOR INCOME

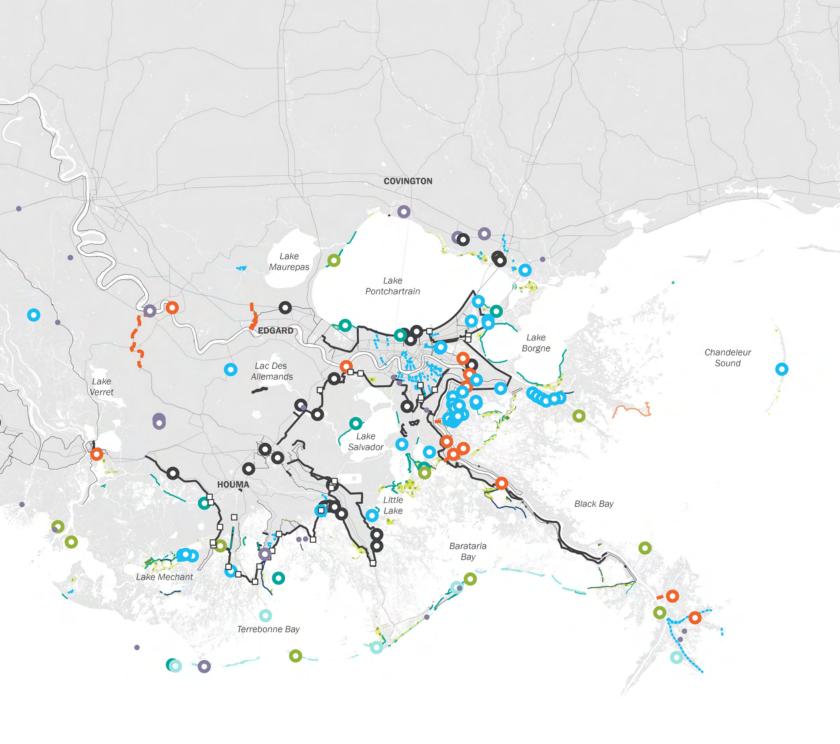




### PROJECTS COMPLETED SINCE 2007



**PROJECTS** 



Every six years, per the directive of the state
Legislature, CPRA releases Louisiana's Comprehensive
Master Plan for a Sustainable Coast, which details
the priorities, projects, plans, and benchmarks for
implementing an integrated approach to coastal
protection and restoration in Louisiana. This plan
is intended to be a living document, updated
incrementally to reflect changes to our coast,
economy, and society, as well as advancements in
science and technology, used in decision making,
planning, and implementation processes.

Further, CPRA has committed to its dedicated and passionate groups of stakeholders that transparency and open lines of communication will remain at the forefront of decision making. As such, the Annual Plan serves as an opportunity to inventory integrated coastal protection and restoration projects, provide an update on progress toward long-term goals, and relay funding, budgets, and expenditure information.

This Annual Plan serves to accomplish all of the above and provides a snapshot in time, highlighting both progress made toward our protection and restoration plans, as well as an outlook on what is to come.

### 2023 COASTAL MASTER PLAN


In spring 2023, CPRA unveiled an updated *Comprehensive Master Plan for a Sustainable Coast*. After extensive public input, the 50-year, \$50 billion plan was brought before the state legislature, where it passed with unanimous approval.

The 2023 Coastal Master Plan is the result of six years of extensive research, modeling, and stakeholder feedback. After public solicitation for projects and further refinement by Regional Working Groups, 131 candidate projects were evaluated using the best available science to determine feasibility and suitability. Ultimately, 77 projects were selected to move forward, with \$25 billion allocated to restoration and \$25 billion to risk reduction.

The plan calls for aggressive and comprehensive protection and restoration of Louisiana's coast, including extensive levee systems and marsh creation projects. CPRA estimates that, if implemented, the 2023 Coastal Master Plan projects would reduce annual storm surge-based damages by about \$11 billion per year by year 50 under the lower environmental scenario.

The Fiscal Year 2025 Annual Plan is the first Annual Plan to implement the priorities outlined in the 2023 Coastal Master Plan, and because of the dynamic nature of Louisiana's coast, the planning effort does not stop. Currently, work towards the 2029 Coastal Master Plan is already underway.







"Louisiana continues to develop and implement cutting-edge science and technology as a worldwide leader in addressing coastal issues, and our track record speaks for itself. Guided by the Coastal Master Plan, CPRA has implemented more than 140 projects benefitting over 55,000 acres of our coast, built more than 370 miles of levees, restored over 70 miles of barrier islands, and placed nearly 200 million cubic yards of sediment throughout our coast. This new iteration of our Coastal Master Plan will continue to spearhead our efforts towards a more sustainable future."

Bren Haase, CPRA Deputy Executive Director



### PROTECTION & BISK REDUCTION

### MORGANZA TO THE GULF HURRICANE PROTECTION

FY 2025 STATUS:

CONSTRUCTION

FUNDING SOURCE:

FEDERAL, STATE

FY 2025 EXPENDITURE:

\$21.9 MILLION

ESTIMATED COST:

\$6.6 BILLION



Humble Canal Floodgate groundbreaking ceremony (December 2022)







Spanning across Terrebonne and Lafourche parishes, the Morganza to the Gulf (MTG) Hurricane Protection System represents decades of collaboration and persistence to build strong, innovative protection measures for two of Louisiana's most vulnerable and economically important regions. In totality, MTG will consist of a 98-mile interconnected system of earthen levees, 22 floodgates, 23 environmental water control structures, road/railroad gates, a lock complex in the Houma Navigation Canal, and fronting protection for existing pump stations along navigable waterways.

Once complete, MTG will provide 100-year flood level risk reduction, effectively protecting the region from a storm surge that has a 1% chance of occurring in any given year. The project will safeguard approximately 200,000 residents, nearly 2,000 square miles of land, and valuable infrastructure, including a dense concentration of energy infrastructure.

A groundbreaking ceremony held in December 2022 for the Humble Canal Floodgate marked the start of one of the most ambitious structural protection projects in Louisiana history—and the first federal project within the extensive MTG Hurricane Protection System.

In 2023, CPRA completed site preparation and laying of its pre-load foundation at the future site of the Humble Canal Floodgate. Construction on the floodgate is anticipated to begin as early as 2026. The floodgate will feature technology that will take only minutes to swing into place and will replace an older, much slower floodgate built in the 1990s.

Other MTG projects receiving a total of \$378 million in New Start construction funding in 2021 for design and construction included Reach A (portion), Lockport to Larose Reach (portion), Minors Canal Floodgate, Gulf Intracoastal Waterway (GIWW) West Floodgate, and the GIWW East Floodgate. CPRA is continuing to work with local levee districts to maximize state and local funding for design and construction of levees and other flood protection measures.

Another major feature of the MTG system is the Houma Navigation Canal (HNC). Phase 1 of the project, which involved dredging over 1 million cubic yards of material to prepare the area for the floodgate and create over 150 acres of marsh, was complete in 2022. Phase 2 construction of the floodgate is expected to begin in early 2024.

Rendering of the Houma Navigation Canal

# WEST SHORE LAKE PONTCHARTRAIN HURRICANE PROTECTION

FY 2025 STATUS:

CONSTRUCTION

FUNDING SOURCE:

FEDERAL, STATE

FY 2025 EXPENDITURE:

\$29.9 MILLION

ESTIMATED COST:

\$760 MILLION



Earthen levee construction on the WSLP levee system

The West Shore Lake Pontchartrain Hurricane Protection System (WSLP) is located along the east bank of the Mississippi River across St. Charles, St. John the Baptist, and St. James parishes. The project's goal is to provide 100-year level storm surge risk reduction from the Bonnet Carré spillway to Garyville. The parish governments, CPRA, the U.S. Army Corps of Engineers (USACE), and Pontchartrain Levee District coordinate the project, which aims to deliver hurricane and storm surge protection for over 60,000 residents in the area.

The WSLP system, totaling a proposed 18.5 miles in length, includes earthen levees, floodwalls, and pumps and is divided into segments along the levee alignment. In December 2022, construction began on 14 miles of access roads across land and swamp and continued with the first levee construction kicking off in December 2022. Seven additional levee construction contracts were awarded in 2023. The USACE is planning to award four additional levee construction contracts and two pump station contracts in 2024. Construction on the WSLP project is anticipated to be complete in 2027.

"Residents of the river parishes understand all too well the damage that storm surge flooding, most recently from Hurricane Ida, can inflict. The level of protection the West Shore Lake Pontchartrain Hurricane Protection System will provide is going to help ensure a viable future for the thousands who live and work in our unique region."

Monica Salins Gorman, Pontchartrain Levee District Executive Director







## LOWER LAFITTE TIDAL PROTECTION

FY 2025 STATUS:

CONSTRUCTION

**FUNDING SOURCE:** 

FEDERAL, STATE

FY 2025 EXPENDITURE:

\$2.3 MILLION

ESTIMATED COST:

\$20.7 MILLION



Lower Lafitte Basin Tidal Surge project groundbreaking (September 2023)





Three of the projects, the Fisher School Basin Flood Risk Reduction project, the Rosethorne Tidal Protection project, and the Lower Lafitte Basin Tidal Surge project, have been completed or are underway.

Completed in May 2020, the Fisher School Basin Flood Risk Reduction project consists of 2.9 miles of concrete-capped steel sheet pile flood walls, earthen levees, and nine flood gates built along Bayou Barataria. The project connects to an existing back levee and is now at an elevation of 7.5 feet, providing flood risk reduction to the 453-acre Fisher School Basin. Built in two phases, the \$33.5 million project was funded through a combination of a state surplus funds, Capital Outlay funds, and DOTD Statewide Flood funds.

Phase 1 of construction on the Rosethorne Tidal Protection project broke ground in September 2021 and, upon completion, is expected to provide additional protection for the community of Rosethorne in the event of a 10-year rainfall or tidal flood event. The \$40.1 million project is a partnership between CPRA, the Lafitte Area Independent Levee District, and DOTD, consisting of the construction of 10,300 linear feet of concrete-capped floodwall and floodgates at a 7.5- foot elevation. The two phases of the Rosethorne Tidal Protection project are funded by state surplus and Capital Outlay funds, with Phase 2 receiving federal funding through the Gulf of Mexico Security Act (GOMESA).

The Lower Lafitte Basin Tidal Surge project broke ground in September 2023 and is designed to strengthen protection against tidal surge for the town of Jean Lafitte. The 3-mile-long levee project will include three swing gates, one roller gate, and more than 7,000 feet of concrete-capped floodwall; modifications to 7,300 feet of earthen levee; and new construction of 2,800 feet of earthen levee, all at a height of 7.6 feet. The \$20.7 million project is a collaboration between the Lafitte Area Independent Levee District, CPRA, DOTD, and Jefferson Parish.



#### SOUTHWEST COASTAL LOUISIANA

FY 2025 STATUS:

CONSTRUCTION

**FUNDING SOURCE:** 

FEDERAL, STATE

FY 2025 EXPENDITURE:

\$10 MILLION

ESTIMATED COST:

\$3.4 BILLION



CPRA and USACE signed a partnership agreement for the Southwest Coastal project in June 2023





The Southwest Coastal Louisiana program, a joint endeavor between USACE and CPRA, will provide storm surge risk reduction to thousands of structures in Cameron, Calcasieu, and Vermilion parishes. The program is part of the National Economic Development (NED) Plan and is being implemented through elevation and flood-proofing efforts.

The first round of home elevations is anticipated to begin in spring 2024 and will continue for several years. Southwest Coastal has obtained enough funding through federal and state investments to raise nearly 1,000 structures across the region.

As part of the Southwest Coastal program, CPRA is also working with local governments to implement shoreline protection measures across Southwest Louisiana's coastal areas. This portion of the project has received \$13 million, which the state will use as a credit toward the overall program through the National Ecosystem Restoration (NER) Plan.

"In the aftermath of multiple historic storms and the associated, long-term challenges facing Southwest Louisiana, the Southwest Coastal program represents a tangible step toward a more resilient future for our region. Through this program, CPRA and USACE are creating stronger communities built to withstand the next recordbreaking storm and prioritizing risk reduction in some of the most vulnerable parts of Southwest Louisiana. We believe that community resiliency initiatives like Southwest Coastal will not only rebuild our communities but help them to thrive in the years to come."

Bryan Beam, Calcasieu Parish Administrator



# BARRIER ISLAND & SHORELINE RESTORATION

## BILOXI MARSH LIVING SHORELINE

FY 2025 STATUS:

COMPLETE

**FUNDING SOURCE:** 


NRDA

FY 2025 EXPENDITURE:

\$404,000

ESTIMATED COST:

\$69.8 MILLION



WADS along the Biloxi Marsh Shoreline The fragile Biloxi Marsh, located about 40 miles east of the City of New Orleans, has lost more than 16,000 acres of land over the last 90 years due to shoreline degradation and erosion.

This rapid land loss threatens the Biloxi Wildlife Management Area (WMA), an adjacent 40,000-acre estuary vital to hundreds of species and vast vegetation. The Biloxi WMA is also a critical shelter for mammals during high tide events and serves as a natural storm surge protection for the densely populated Greater New Orleans area.

CPRA completed construction on the project in July 2023. The project supports both restoration and resiliency objectives with 11 miles of shoreline protection through two types of breakwater structures: Wave Attenuation Devices (WADs) and interlocking ShoreJax. These concrete structures are designed to furnish protection against wave erosion for the fragile marsh and to offer ideal surfaces for oysters to settle and grow. The resulting oyster reefs are anticipated to enhance productivity of a variety of species and other oyster reefs in the estuary—more broadly supporting Louisiana's oyster industry, which leads the nation with \$35 million annual dockside sales.





#### BUCKTOWN LIVING SHORELINE

FY 2025 STATUS:

CONSTRUCTION

**FUNDING SOURCE:** 


FEDERAL, STATE

FY 2025 EXPENDITURE:

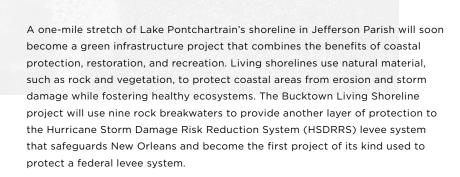
\$3.5 MILLION

ESTIMATED COST:

\$15.5 MILLION



Construction begins on the Bucktown Living Shoreline




The project will also involve filling 22 acres between the breakwaters and the levee with sediment, aquatic vegetation, and 20 feet of open water to form a "blueway" for kayakers and canoers. The project will be used as a model for other levee protection efforts across Lake Pontchartrain's shoreline in Jefferson and Orleans parishes.

"Re-envisioning shoreline protection is crucial to reconnecting our communities to the coast. The protection the HSDRSS system's levees and floodwalls provide are crucial to our residents' way of life, but has created a barrier to Lake Pontchartrain that historically sustained the community. The Bucktown Living Shoreline and Marsh Restoration project provides additional storm protection, rebuilds fisheries and wildlife habitat, and provides both educational and recreational opportunities for the urban community behind the levee."

Jennifer Van Vrancken, Jefferson Parish Councilwoman







#### CHANDELEUR ISLAND RESTORATION

FY 2025 STATUS:

**ENGINEERING & DESIGN** 

**FUNDING SOURCE:** 

NRDA

FY 2025 EXPENDITURE:

\$1.8 MILLION

ESTIMATED COST:

IN DEVELOPMENT



Aerial view of the Chandeleur Islands





The Chandeleur Islands are a thin chain of unpopulated barrier islands located east of New Orleans in the Gulf of Mexico. The islands are a world-renowned recreational fishing spot and have historically served as an important storm surge barrier for some of southeast Louisiana's most densely populated areas. The Chandeleur Islands are also part of Breton National Wildlife Refuge, the second oldest national wildlife refuge in the U.S., which supports an incredibly diverse group of wildlife and fish species. Over 300,000 migratory birds, including piping plovers, red knots, redhead ducks, and shorebirds, inhabit the islands in a typical year. The islands are notably the only nesting ground in the entire world for the Chandeleur gull.

However, the islands have lost nearly 90% of their landmass over the past 200 years due to intense weather events, including Hurricanes Georges (1998) and Katrina (2005). The islands were also heavily oiled during the *Deepwater Horizon* oil spill, impacting many birds, plants, and aquatic species that inhabited them.

CPRA is currently in the engineering and design phase to restore 13 miles of the Chandeleur Islands. Once complete, restoration will increase overall resiliency and sustainability of these landmasses long term. With full funding in place, the Chandeleur Islands Restoration project will provide significant protection to several coastal communities through a whole ecosystem restoration approach intended to preserve, rebuild, and improve marsh habitat with a special focus on birds, sea turtles, and sea grasses.

Even though it had long been presumed that the Chandeleur Islands were not suitable for nesting sea turtles, CPRA and the Louisiana Department of Wildlife and Fisheries (LDWF) discovered 53 sea turtle crawls in the summer of 2022. This discovery marks the first time in over 75 years that Kemp's ridley turtle hatchlings, the most endangered sea turtle in the world, had been observed on the islands. Further observations in 2023 revealed 54 sea turtle crawls, 12 confirmed nests with eggs, and at least two successful nests. Scientists were even able to capture video documentation of baby Kemp's ridley turtles moving from a nest on the Chandeleur Islands into the Gulf of Mexico.

#### FRESHWATER BAYOU SHORELINE PROTECTION

FY 2025 STATUS:

COMPLETE

FUNDING SOURCE:

STATE

FY 2025 EXPENDITURE:

N/A

ESTIMATED COST:

\$5.3 MILLION



Freshwater Bayou Shoreline Protection project upon completion project, and others like in Louisiana communities. Work, Vermilion Parish all 200 square miles of land leaving the southern part to storm surge and flood our homes, our business.

Stephen Sagrera, CPRA Board Member

The Freshwater Bayou Shoreline Protection project, completed in July 2023, consists of approximately 7,500 linear feet of foreshore rock dike along Freshwater Bayou Canal in Vermilion Parish. The \$5.3 million project, funded through a partnership between CPRA and Vermilion Parish, protects the shoreline and adjacent marsh from further deterioration by combatting tidal scour and saltwater intrusion.

"The Freshwater Bayou Shoreline Protection project, and others like it, are critical to southwest Louisiana communities. Without this important work, Vermilion Parish alone could lose nearly 200 square miles of land over the next 50 years, leaving the southern part of the parish vulnerable to storm surge and flooding. This project protects our homes, our businesses, and our way of life."

#### 

## SPANISH PASS MARSH CREATION

#### BARATARIA BASIN RIDGE & MARSH RESTORATION

FY 2025 STATUS:

COMPLETE

**FUNDING SOURCE:** 

NRDA

FY 2025 EXPENDITURE:

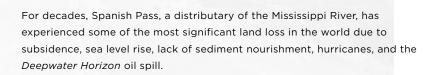
\$505,000

ESTIMATED COST:

\$100 MILLION



Aerial view of the completed Spanish Pass Ridge and Marsh Restoration



On May 12, 2023, a long-awaited ribbon cutting marked the historic completion of the Spanish Pass Marsh Creation project, which created nearly 1,700 acres of land just west of Venice, extending nearly six miles to Yellow Cotton Bay.

This newly created land was built to mimic the low natural ridges that once served as the primary protection against erosion and storm surge for the marsh within Spanish Pass and surrounding coastal communities.

The project was built using 11 million cubic yards of sediment, enough to fill the Superdome twice, that was dredged and pumped through a 10-mile-long pipeline from the Mississippi River. Ultimately, CPRA restored 1,538 acres of marsh and 132 acres of ridge. The \$100 million Spanish Pass Marsh Creation project is CPRA's largest marsh creation project by volume.

Upon completion of the dredging component of the project, the Barataria-Terrebonne National Estuary Program provided nearly 47,000 woody-stemmed trees and shrubs native to Louisiana that were planted on this new land to fortify the ground, provide food and shelter for the millions of migratory birds that cross the Gulf of Mexico every year, and support a host of other wildlife expected to soon reinhabit the area.





Newly planted vegetation takes root on the new land near Spanish Pass

# LAKE BORGNE MARSH CREATION

FY 2025 STATUS:

CONSTRUCTION

FUNDING SOURCE:

NRDA

FY 2025 EXPENDITURE:

\$31.5 MILLION

ESTIMATED COST:

\$115 MILLION



Dredging activity at Lake Borgne

Lake Borgne is located southeast of Lake Pontchartrain, separated by The Rigolets and the stretches of I-10 and Highway 90 that connect New Orleans East to St. Tammany Parish and the Northshore. As such, Lake Borgne is a critical first line of defense from hurricanes and other storms in the Gulf of Mexico that threaten the southeast part of the state.

Over the last 50 years, saltwater intrusion, subsidence, and major storms have turned the previously thriving marshland in and around Lake Borgne into open water.

The historic Lake Borgne Marsh Creation project is Louisiana's largest marsh creation effort by acreage to date. It will use 13 million cubic yards of dredged material, enough to fill the Superdome roughly three times, to restore more than 2,700 acres of marsh along the south shore of the lake in St. Bernard Parish. Construction began in 2022, and the project is expected to be complete in 2025.

During the first 18 months of construction, 4.5-feet-tall dikes were built to create seven containment cells. Dredge material will then be used to fill the cells, followed by vegetative planting to restore marsh and strengthen the natural buffer the area provides. In 2023, four of the containment cells were completed and the remaining three are anticipated to be complete in 2024.

The project also reinforces the Hurricane and Storm Damage Risk Reduction System (HSDRRS) around the Greater New Orleans region by providing an added layer of defense and protection, demonstrating the best of CPRA's approach to integrated restoration and protection.





## LABRANCHE MARSH CREATION

FY 2025 STATUS:

CONSTRUCTION

**FUNDING SOURCE:** 

**CWPPRA** 

FY 2025 EXPENDITURE:

\$6.8 MILLION

ESTIMATED COST:

\$56.9 MILLION



Containment dikes being constructed in the LaBranche Marsh near Interstate 10





The LaBranche Wetlands are the brackish marsh surrounding the stretch of I-10 between Jefferson and St. Charles parishes. Early construction activities, led by the Natural Resources Conservation Service (NRCS) in partnership with CPRA, began in July 2023 on the \$56.9 million restoration effort. Unlike much of CPRA's work in remote areas along the coast, this exciting project is in a highly visible area along I-10, bringing coastal restoration into the everyday lives of many Louisianians and travelers

The LaBranche Marsh Creation project is a combination of two adjacent restoration projects that will use some 6 million cubic yards of sediment, dredged from Lake Pontchartrain to fill nearly 1,500 acres of open water and restore a significant portion of the wetlands. Current project plans include nourishing 148 acres of existing wetlands and creating 1,471 acres of emergent wetlands using three containment cells that mimic the height of existing healthy marsh in the area. The new marsh areas will also include 39 new tidal ponds, 5-feet-deep rectangular pools that will foster growth of aquatic vegetation, and connecting bayous to facilitate natural water flow.

The two project areas will create the longest tract of contiguous, critical fringe marsh in Lake Pontchartrain to help diversify and sustain the estuary, ultimately creating a more ecologically vibrant habitat in the LaBranche Wetlands. Additionally, the new tract of marsh will support the overall environmental quality and health of the Pontchartrain Basin.

At the end of 2023, construction of 33,612 linear feet of containment dikes has been competed around two of the project's marsh creation cells, in addition to 21,000 linear feet of containment dikes around a third cell that was completed in 2023.

"By restoring and sustaining the Labranche Wetlands estuary, the Labranche Marsh Creation project will reverse decades of coastal land loss in the Pontchartrain Basin and provide benefits to our fisheries and wildlife habitats which support significant economic and recreational activity for the region. Once completed, it will also provide an additional buffer against hurricane storm surge for St. Charles Parish."

Greg Miller, Louisiana State Senator District 19



#### NO NAME BAYOU MARSH CREATION

FY 2025 STATUS:

CONSTRUCTION

**FUNDING SOURCE:** 


**CWPPRA** 

FY 2025 EXPENDITURE:

\$23 MILLION

ESTIMATED COST:

\$29.5 MILLION




Fractured marsh near No Name Bayou A long history of intense hurricanes and saltwater intrusion from activity in the nearby Calcasieu Ship Channel has resulted in extensive marsh degradation in No Name Bayou. Today, the area is a shallow body of open water where thriving marshes once stood as a buffer for the southwest rim of Calcasieu Lake. Efforts to create and restore 466 acres of marsh in the area were funded in 2022, and construction began in October 2023.

The project is located within the Cameron-Creole Watershed Management Area, which protects 64,000 acres of the watershed from saltwater intrusion.

Approximately 1.7 million cubic yards of sediment will be hydraulically pumped into containment dikes from a borrow area in Calcasieu Lake.

The \$29.5 million project is a joint effort between CPRA and the National Oceanic and Atmospheric Administration (NOAA), the project's federal sponsor.





## BAYOU GRANDE CHENIERE MARSH CREATION

FY 2025 STATUS:

COMPLETE

**FUNDING SOURCE:** 

CWPPRA, NRDA, NFWF

FY 2025 EXPENDITURE:

\$312,000

ESTIMATED COST:

\$70.9 MILLION



Construction on the Bayou Grande Cheniere Marsh Creation project Bayou Grande Cheniere, located in Plaquemines Parish near West Pointe à la Hache, has experienced intense subsidence and sediment deprivation due to many factors, including severe storms, saltwater intrusion, and manmade influence, resulting in extensive marsh loss in the area.

The Bayou Grande Cheniere Marsh Creation project consists of hydraulically dredging and pumping sediment from the Mississippi River into containment dikes that have been constructed around the perimeter of the project area. Once complete, vegetation will be used to create a more viable and sustainable project. These plants establish strong roots that strengthen and reinforce the newly created land.

The project's engineering and design was phase funded through the Coastal Wetlands Planning, Protection, and Restoration Act (CWPPRA), and construction was funded through Natural Resource Damage Assessment (NRDA) and the National Fish and Wildlife Federation (NFWF). The project is anticipated for completion in early 2024.





Containment dike construction at Bayou Grande Cheniere

## LONG POINT BAYOU MARSH CREATION

FY 2025 STATUS:

COMPLETE

**FUNDING SOURCE:** 

CWPPRA, NRDA

FY 2025 EXPENDITURE:

\$115,000

ESTIMATED COST:

\$10.9 MILLION



Dredging at Long Point Bayou Long Point Bayou, situated adjacent to the Sabine National Wildlife Refuge and on the west side of Calcasieu Lake between the Gulf of Mexico and Lake Charles, is a vast, open body of water with fragments of eroding marsh.

Heavily impacted by a 2006 oil spill, this area is home to marsh birds, including pelicans, gulls, the endangered black rail, and other waterfowl; a large variety of fish, including red drum and the threatened saltmarsh topminnow; and other coastal wildlife like brown and white shrimp. The area also supports a variety of recreational activities, including fishing.

Construction on the project began in August 2023 to create nearly 400 acres of brackish marsh and tidal using sediment dredged and pumped from the nearby Calcasieu Ship Channel. This material would have to be removed anyway to support transportation and navigation, making this a multi-beneficial, cost-effective project. Other project elements include planting native vegetation into newly restored areas to strengthen them, creating a "highly productive transition zone" between the interior of the marsh and the intertidal zone.

The Long Point Bayou Marsh Creation project was designed by CPRA in collaboration with the U.S. Environmental Protection Agency (EPA). Engineering and design phase was funded through the CWPPRA program, and construction was funded with Natural Resource Damage Assessment dollars from the 2006 CITGO oil spill settlement.





Marsh platforms under construction at Long Point Bayou



#### BIVER REINTRODUCTION & HYDROLOGIC RESTORATION

#### RIVER REINTRODUCTION INTO MAUREPAS SWAMP

FY 2025 STATUS:

CONSTRUCTION

**FUNDING SOURCE:** 

CWPPRA, STATE, RESTORE

FY 2025 EXPENDITURE:

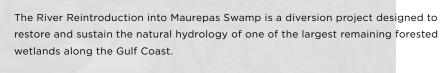
\$41.4 MILLION

ESTIMATED COST:

\$330 MILLION



Rendering of the river diversion structure



Located west of Lake Pontchartrain, Maurepas Swamp was once naturally connected to the Mississippi River and received a steady freshwater input that maintained a nutrient-rich, healthy ecosystem. However, logging, digging of nearby canals, and the introduction of manmade levees along the Mississippi River have had detrimental impacts on the marsh. The levees cut off the swamp from the river's rejuvenating floodwaters and allowed saltwater to penetrate the swamp's interior. Each of these factors has contributed to the swamp's degradation over the last century.

As the first river diversion in Louisiana designed to restore swamp forest, this project will feature gates placed in the river levee that will open throughout the year to allow fresh, oxygenated water and fine-grain sediment from the Mississippi River. Water will move through five miles of canal into the swamp and wetlands. To be located on the East Bank of the Mississippi River near Angelina and Garyville, the diversion will benefit more than 45,000 acres of coastal marsh, forests, and wetlands in Ascension, Livingston, St. James, and St. John the Baptist parishes.

The 220-square-mile Maurepas Swamp is the second largest coastal forest remaining in Louisiana and is a quality habitat to native plants, trees, birds, and other wildlife. Recognized as a continentally Important Bird Area by the National Audubon Society, many species of ducks, herons, egrets, and songbirds, as well as bald eagles, can be found within its borders.


Additionally, restoring the health of the Maurepas Swamp fortifies its role as an important buffer for coastal communities, increasing resilience against storms for areas spanning from New Orleans to the River Parishes and into the Greater Baton Rouge region.

The U.S. Army Corps of Engineers (USACE) announced in January 2023 that the River Reintroduction into Maurepas Swamp Project would also serve as a mitigation feature for unavoidable wetland loss resulting from the West Shore Lake Pontchartrain (WSLP) Hurricane Protection System project. Notably, simultaneous construction of the WSLP and the River Reintroduction into Maurepas Swamp project is expected to provide cost savings and storm surge protection that is collectively greater than if built separately.

"Reestablishing the flow of the Mississippi River into the Maurepas Swamp will breathe new life into this upper estuary that needs replenishment from the river's freshwater and nutrients. Improved coastal forest habitat will help fish and wildlife thrive long into the future with this project."

Rebecca Triche, Louisiana Wildlife Federation Executive Director





## MID-BARATARIA SEDIMENT DIVERSION

FY 2025 STATUS:

CONSTRUCTION

FUNDING SOURCE:

NFWF, NRDA

FY 2025 EXPENDITURE:

\$463 MILLION

ESTIMATED COST:

\$2.92 BILLION



Program Manager Brad Barth speaks at the Mid-Barataria Sediment Diversion groundbreaking ceremony.



Situated strategically on the west bank of the Mississippi River and the heart of the Barataria Basin, the project is positioned to address the root causes of our land loss crisis by harnessing the natural flow of sediment and power of the Mississippi River. Simply, the project will divert sediment-rich water into the Barataria Basin, restoring the natural land-building processes that originally built out coast.

The Mid-Barataria Sediment Diversion holds the promise of multifaceted benefits, ranging from ecological rejuvenation for one of the areas most impacted by the *Deepwater Horizon* oil spill, to enhanced storm surge protection through a natural buffer. The project is a major piece of CPRA's long-term vision and has long been the cornerstone project of the Coastal Master Plan.

CPRA's Annual Plan reflects the ongoing commitment to this transformative project, setting the stage for a future where the Mid-Barataria Sediment Diversion serves as a beacon of hope for the future of coastal Louisiana.





## MID-BRETON SEDIMENT DIVERSION

FY 2025 STATUS:

ENGINEERING & DESIGN

FUNDING SOURCE:

NFWF

FY 2025 EXPENDITURE:

\$20.3 MILLION

ESTIMATED COST:

\$799 MILLION



Mid-Breton Sediment Diversion

As part of the larger Mid-Basin Sediment Diversion Program, the Mid-Breton Sediment Diversion was first identified as a key component to Louisiana's *Comprehensive Master Plan for a Sustainable Coast.* 

Planned for the east bank of the Mississippi River near Bertrandville, Louisiana, in lower Plaquemines Parish, the purpose of the Mid-Breton Sediment Diversion is to divert sediment-laden Mississippi River water into the Breton Sound Basin to rebuild and nourish fragile marshland.

The marsh in the Mid-Breton Sound has been rapidly disappearing since levees were built along the Mississippi River nearly a century ago. Saltwater intrusion, storm events, and human activities such as digging canals has further accelerated the degradation of the fragile wetlands in the area.

Upon completion, the Mid-Breton Sediment Diversion will have a controlled gate system that will open and close based on the flow of the Mississippi River. The project will divert up to 50,000 cfs of river water, rich in sediment, into the Breton Sound Basin to sustainably rebuild wetlands.

The project is expected to build and maintain approximately 16,000 acres of new land in the Breton Sound Basin during its first 50 years of operation and has the potential to restore nearly 67,500 acres of marsh in what is considered one of Louisiana's most important and productive estuary habitats for fish, bird, and marine species. The restored wetlands will strengthen storm surge defense for Plaquemines and St. Bernard parishes, as well as the New Orleans metro region, and support local economies across the east bank.





# HENDERSON LAKE WATER MANAGEMENT UNIT SPOIL BANK GAPPING

FY 2025 STATUS:

COMPLETE

FUNDING SOURCE:

STATE

FY 2025 EXPENDITURE:

N/A

ESTIMATED COST:

\$1.5 MILLION



Completed spoil bank gaps along Henderson Lake's Dixie Pipeline Corridor CPRA recently completed construction on the Henderson Lake Water Management Unit Spoil Bank Gapping project, a hydrologic restoration project located west of the Atchafalaya River along the Dixie Pipeline Canal in St. Martin and St. Landry parishes. Prior to this project's construction, water flow into Henderson Lake was restricted by spoil banks built along the pipeline corridor, contributing to water quality issues and limiting water flow to the lower basin. The project has helped reestablish and promote a more natural flow of fresh water into Henderson Lake.

The project included the construction of 25 indented gaps, which help increase the flow of water into Henderson Lake and improve the water and habitat quality of the lake.





Construction of spoil bank gaps along the Dixie Corridor

## CENTRAL WETLANDS HYDROLOGIC RESTORATION

FY 2025 STATUS:

ENGINEERING & DESIGN

**FUNDING SOURCE:** 

NFWF

FY 2025 EXPENDITURE:

\$590,000

ESTIMATED COST:

\$10.2 MILLION



Future site of the Central Wetlands Hydrologic Restoration





The Central Wetlands Unit (CWU) consists of 29,140 acres of wetland stretching from Orleans Parish into St. Bernard Parish bordering the former Mississippi River Gulf Outlet (MRGO), the Hurricane and Storm Damage Risk Reduction System (HSDRRS) Levee, and the 40 Arpent Levee and Canal.

The CWU was once a thriving swamp that provided natural storm surge protection for densely populated communities in Orleans and St. Bernard parishes. However, impacts from the leveeing of the Mississippi River. Construction of manmade canals, logging, and construction of the MRGO affected hydrology and salinity in the area and transformed swaths of the wetlands to open water.

The MRGO is formerly a 76-mile shipping channel between the Mississippi River and the Gulf of Mexico that exposed some 31 miles of wetlands to saltwater during its 41 years in existence and has been blamed for the deadly flooding of the Lower Ninth Ward during Hurricane Katrina. The outlet was later closed and attention turned to ecosystem restoration projects to protect and rebuild area wetlands. Hydrologic restoration was recommended as a first step to restoring the CWU.

Multiple navigation, pipeline, and logging canals with spoil banks that create impoundments on the exist in the CWU. These spoil banks restrict tidal and riverine exchange and cause the stranding of salt water that enters the impoundments during storm events. Hydrologic restoration efforts planned for this project are to gap or "cut" these spoil banks to allow water to flow freely into and out of the canals and adjacent wetlands, carrying with it nutrients and sediment to nourish the area. Additionally, the project includes nearly eight acres of wetland creation in currently open water areas.

Beyond providing storm and flood protection, restoring the CWU will serve as a highly visible and tangible demonstration of the benefits of wetlands restoration due to its proximity to New Orleans.

## CAMERON CREOLE MAINTENANCE STORM DAMAGE REPAIRS PROJECT

FY 2025 STATUS:

COMPLETE

FUNDING SOURCE:

FEMA, STATE

FY 2025 EXPENDITURE:

\$2.6 MILLION

ESTIMATED COST:

\$7.2 MILLION



Cameron Creole Water Control Structure post Hurricane Laura storm damage

Two historic hurricanes struck southwest Louisiana in 2020, Hurricanes Laura and Delta, causing devastating damage to communities and infrastructure in the area requiring a multi-year recovery effort. Damage was sustained to four of the five Cameron Creole Water Control Structures, along with several sections of the 16-mile levee near previous breach repairs, two interior canal plugs, and six real-time monitoring stations. The water control structures and levee forming the hydrologic boundary for the watershed have also been non-functional since the storms. As a result, the Cameron Creole Watershed has been left vulnerable to prolonged inundation from Calcasieu Lake water levels and high salinity conditions.


The purpose of the Cameron Creole repairs is to safeguard 64,000 acres of marsh located in the Calcasieu-Sabine Basin by restoring damaged components.

This repair project comes after the recent completion of the Cameron Creole Freshwater Introduction project in 2020, which improves nearby hydrologic conditions. Project construction is expected to be complete in early 2024.

"Repairs to the Cameron Creole Water Control Structure represent another milestone towards Cameron Parish's recovery from the 2020 hurricanes. Once complete, they will once again safeguard 64,000 acres of wetlands within our basin, an area that serves our region as a hub of recreation and ecotourism."

Katie Armentor, Cameron Parish Administrator





# COACTAL INITIATIVES

## RECREATIONAL USE PROJECTS

Known worldwide for its lush and plentiful bayous, marshes, and wetlands, coastal Louisiana is truly the heart of "Sportsman's Paradise," offering a wide variety of outdoor recreational opportunities, such as boating, hunting, fishing, wildlife observation, and more.

Louisiana's tourism industry, including wildlife and ecotourism, is vital to the state's economy. In 2022 alone, tourism generated \$17.1 billion in spending by nearly 45 million domestic and international visitors and ranked as the state's fourth largest employer by industry. Louisiana's distinctive landscape also supports a unique way of life for generations of anglers, hunters, wildlife observers, and recreational boaters who contribute millions annually to the state's economy.

Investing in recreational projects helps to sustain billions of dollars in statewide economic activity and to preserve a way of life for hundreds of thousands of Louisianians. CPRA has focused on recreational use projects that ensure locals and visitors continue to have access to all coastal Louisiana has to offer.

In recent years, CPRA has dedicated larger recreational use funding towards projects like outdoor education, boat launches, road access, state park improvements, and more.



#### LAKE CHARLES SCIENCE CENTER

LDWF / \$7,000,000 (COMPLETE)

#### PROJECT HIGHLIGHTS:

Construction of a science center on the shores of Lake Charles to include:

- · Immersive educational exhibits
- Walking trails
- Aquariums
- · Touch tanks
- Fishing pier (for educational programs and catch and release fishing)

#### STATEWIDE ARTIFICIAL REEFS

LDWF / \$6,000,000 (COMPLETE)

#### PROJECT HIGHLIGHTS:

Improvements to 10 existing coastal reefs sites by adding new reef material to increase the habitat complexity of the reef and increase recreational fishing opportunities. The reef sites for enhancement included:

- East Calcasieu
- Cypremort Point 2
- Rabbit Island
- Ship Shoal 26-Pickets
- Bird Island
- Point Mast
- West End
- Lake Front
- Independence Island
- Grand Isle 9

#### ELMER'S ISLAND ACCESS

LDWF / \$6,000,000 (COMPLETE)

#### PROJECT HIGHLIGHTS:

- · Installation of culverts
- · Improvements to parking area and boat launches
- · Shuttle service to facilitate beach access
- · Improved access to fishing piers
- Improvements to walking paths and bird observation area
- · Long-term operational and maintenance costs
- Long-term monitoring of recreational use of the island
- Island reopened in February 2022

#### POINT-AUX-CHENES WILDLIFE MANAGEMENT AREA ENHANCEMENTS

CPRA / \$5,012,000 (COMPLETE)

#### PROJECT HIGHLIGHTS:

- · Pirogue pullovers
- · Pirogue launch
- Fishing piers
- Renovations to boat launch








#### ATCHAFALAYA BASIN ANNUAL PLAN

As an appendix to the Fiscal Year 2025 Annual Plan, CPRA has developed an Annual Plan dedicated to projects that enhance the Atchafalaya Basin. The Atchafalaya Basin 2025 Annual Plan includes nine projects dedicated to improving public access, water quality, and water management. These projects and initiatives align with CPRA's Master Plan and the state's Atchafalaya State Master Plan. The full plan can be found in Appendix D of the online Annual Plan at ap25.coastal.la.gov.





### Y 2025 ANNUAL PLAI

#### WATER QUALITY/WATER MANAGEMENT PROJECTS

- Dredging in Big Bayou Pigeon
- Grimmett Canal Improvements
- Pointe Coupee Water Flow Improvements
- · Murphy Lake Depth Restoration
- East Grand Lake Upper Region

#### RECREATION/ACCESS PROJECTS

- Bayou Pigeon Boat Launch Improvements
- Cajun Coast Welcome Center Trail
- Sandy Cove Boat Launch

#### OTHER

 Update to the Atchafalaya Basin Floodway System, Louisiana State Master Plan



Photo Credit: Louisiana Travel

## LOUISIANA NATIONAL ESTUARINE RESEARCH RESERVE

The Atchafalaya Basin, the nation's largest riverswamp basin, was officially nominated by Gov. John Bel Edwards to be Louisiana's first site added to the National Oceanic and Atmospheric Administration's (NOAA) National Estuarine Research Reserve (NERR) System. Currently, Louisiana is the only marine coastal state in the U.S. without a NERR site. The Atchafalaya Basin would be the largest riverdelta estuary in the NERR system.

NOAA's NERR sites serve as living laboratories to study estuaries and the natural and human changes that they experience. They provide educational, research, training, and monitoring opportunities to support the surrounding estuary.



The Atchafalaya River Basin from above

FY 2025 ANNUAL PLAN

After NOAA's approval of the Atchafalaya Basin to become part of the NERR system, CPRA kicked off the designation process with stakeholder engagement meetings in April 2023 to engage local communities in the process.

Currently, NOAA and the state of Louisiana are moving forward with the NERR designation process by developing an Environmental Impacts Statement (EIS) and Environmental Management Plan (EMP). Following this process, the site is expected to be adopted into the NERR System, officially giving Louisiana a designated NERR site to promote vital coastal research.





# FISCAL YEAR 2025

FY 2025 ANNUAL PLAN

TABLE 1: PROJECTED THREE-YEAR SCHEDULES FOR ACTIVE CWPPRA PROJECTS (FY 2025 - 2027)

		Federal	20	24		20	25			20	26		20	27
Project ID	Project Name	Sponsor	1Q 2025	2Q 2025	3Q 2025	4Q 2025	1Q 2026	2Q 2026	3Q 2026	4Q 2026	1Q 2027	2Q 2027	3Q 2027	4Q 2027
CWPPRA PH	ASE I PROJECTS													
BA-0257	Grand Bayou Ridge & Marsh Creation 2	USFWS	D	D	W	W	W	W	W	W	W	W	W	W
BA-0258	Northeast Turtle Bay Marsh Creation Extension	NRCS	D	D	W	W	W	W	W	W	W	W	W	W
BA-0268	Northwest Little Lake Marsh Creation	USFWS	D	D	W	W	W	W	W	W	W	W	W	W
BS-0041	North Delacroix Marsh Creation & Terracing	NOAA	D	D	W	W	W	W	W	W	W	W	W	W
CS-0081	Sabine Refuge Marsh Creation Cycles 6 & 7	USFWS	D	D	W	W	W	W	W	W	W	W	W	W
TE-0171	Port Fourchon Marsh Creation	EPA	D	D	W	W	W	W	W	W	W	W	W	W
BS-0046	Yscloskey Marsh Creation	USFWS	D	D	D	D	D	D	W	W	W	W	W	W
BA-0276	Northwest Little Lake Extension	USFWS	D	D	D	D	D	D	D	D	D	D	W	W
BS-0047	South Delacroix Marsh Creation	NOAA	D	D	D	D	D	D	D	D	D	D	W	W
CS-0088	East Cove Marsh Creation	NRCS	D	D	D	D	D	D	D	D	D	D	W	W
BS-0024	Terracing & Marsh Creation South of Big Mar	USFWS	W	W	W	W	W	W	W	W	W	W	W	W
BS-0042	Phoenix Marsh Creation - East Increment	USFWS	W	W	W	W	W	W	W	W	W	W	W	W
BS-0044	Phoenix Marsh Creation - West Increment	USFWS	W	W	W	W	W	W	W	W	W	W	W	W
CS-0079	Oyster Lake Marsh Creation & Nourishment	NOAA	W	W	W	W	W	W	W	W	W	W	W	W
ME-0031	Freshwater Bayou Marsh Creation (CWPPRA)	NRCS	W	W	W	W	W	W	W	W	W	W	W	W
TE-0112	North Catfish Lake Marsh Creation	NRCS	W	W	W	W	W	W	W	W	W	W	W	W
TE-0156	Bay Raccourci Marsh Creation & Ridge Restoration	USFWS	W	W	W	W	W	W	W	W	W	W	W	W
TE-0166	Bay Raccourci Marsh Creation Increment 2	USFWS	W	W	W	W	W	W	W	W	W	W	W	W
PO-0173	Fritchie Marsh Creation & Terracing <sup>1</sup>	NOAA												
CWPPRA PH	ASE II PROJECTS													
PO-0075	LaBranche East Marsh Creation	NRCS	С	С	F									
BS-0032	Mid Breton Land Bridge Marsh Creation & Terracing	USFWS	С	С	С	F								
BA-0217	Grand Bayou Ridge & Marsh Creation	USFWS	С	С	С	С	F							
CS-0078	No Name Bayou Marsh Creation & Nourishment	NOAA	С	С	С	С	F							
TE-0134	West Fourchon Marsh Creation	NOAA	С	С	С	С	С	С	F					
BS-0037	East Delacroix Marsh Creation & Terracing	NOAA	С	С	С	С	С	С	С	С	F			
BS-0038	Breton Landbridge Marsh Creation (West)	NOAA	D	С	С	С	С	С	С	С	F			
TE-0117	Island Road Marsh Creation & Nourishment	NOAA	D	D	С	С	С	С	F					
BS-0043	Reggio Marsh Creation & Hydrologic Restoration	EPA	D	D	D	С	С	С	С	F				
PO-0179	St. Catherine Island Marsh Creation & Shoreline Protection	USFWS	D	D	D	С	С	С	С	F				
PO-0181	Bayou Cane Marsh Creation	USFWS	D	D	D	С	С	С	С	F				
ME-0032	South Grand Chenier Marsh Creation - Baker Tract	NRCS	D	D	D	D	С	С	С	С	С	С	С	С
BA-0206	Northeast Turtle Bay Marsh Creation & Critical Area Shoreline Protection <sup>1</sup>	NRCS												
1. Project cur	rently on hold; schedule under development.													

W Awaiting Additional Funding for Implementation

Construction Complete Engineering & Design

C Construction

Both Design & Construction

Program Implementation

TABLE 2: PROJECTED THREE-YEAR SCHEDULES FOR ACTIVE WRDA PROJECTS (FY 2025 - 2027)

D ID	D. Start Nove	Federal	20	24		20	25			20	26		20	27
Project ID	Project Name	Sponsor	1Q 2025	2Q 2025	3Q 2025	4Q 2025	1Q 2026	2Q 2026	3Q 2026	4Q 2026	1Q 2027	2Q 2027	3Q 2027	4Q 2027
OTHER WRD	A PROJECTS													
LA-0020	Southwest Coastal Louisiana <sup>1,2</sup>	USACE	O	С	С	С	С	С	С	С	С	С	O	С
BA-0072	LCA Modification of Davis Pond	USACE	Р	Р	Р	Р	Р	Р	Р	Р	Р	Р	Р	Р
	tially funded by GOMESA funds. tially funded by Surplus funds.													
P Feasibility & Plannin			onstruct	tion	В		n Desig structi			Progr Imple	am menta	tion		

TABLE 3: PROJECTED THREE-YEAR SCHEDULES FOR ACTIVE STATE-ONLY PROJECTS (FY 2025 - 2027)

		Federal	20	24		20	25			20	26		20	27
Project ID	Project Name	Sponsor	1Q 2025	2Q 2025	3Q 2025	4Q 2025	1Q 2026	2Q 2026	3Q 2026	4Q 2026	1Q 2027	2Q 2027	3Q 2027	4Q 2027
STATE SURP	LUS & ONE-TIME APPROPRIATION PROJECTS													
AT-0035	Point Coupee Drainage Improvements	N/A	F											
PO-0193	Jefferson Parish Bucktown Living Shoreline Protection	N/A	F											
TE-0154	Larose to Golden Meadow System Improvements	N/A	С	С	F									
BA-0271	Sugar Ridge Pump Station	N/A	С	С	С	F								
BA-0275	Industrial Park Avenue Improvements	N/A	С	С	С	F								
TV-0077	North Vermilion Bay Shoreline Protection <sup>1</sup>	N/A	С	С	С	F								
BA-0254	Plaquemines Parish Drainage Improvements	N/A	С	С	С	С	F							
ME-0038	Cameron Gulf Shoreline Protection	N/A	С	С	С	С	F							
PO-0194	Labranche Shoreline Protection	N/A	С	С	С	С	С	F						
BA-0075-2	Rosethorne Tidal Protection <sup>1,2</sup>	N/A	С	С	С	С	С	С	F					
BA-0270	St. Charles Parish Crawford Canal/Sunset Pump Station	N/A	С	С	С	С	С	С	С	F				
PO-0200	Montz Pump Station	N/A	С	С	С	С	С	С	С	F				
TE-0158	Reach L Levee	N/A	С	С	С	С	С	С	С	F				
TE-0064	Morganza to the Gulf <sup>2</sup>	USACE	С	С	С	С	С	С	С	С	С	С	С	С
BA-0255	Lockport to Larose Reach B1 (NLLD)	N/A	D	С	С	С	F							
TE-0176	West Belle Headland Repairs <sup>3</sup>	N/A	D	С	С	С	F							
TV-0087	Rodere Canal Water Control Structure <sup>1</sup>	N/A	D	С	С	С	F							
TE-0174	MTG Levee Improvements - TLCD	N/A	D	С	С	С	С	С	С	F				
BA-0225	Pailet Basin Tidal Protection	N/A	D	С	С	С	С	С	С	С	С	С	С	С
BA-0226	Crown Point Tidal Protection	N/A	D	С	С	С	С	С	С	С	С	С	С	С
BA-0261	MTG Improvements - NLLD	N/A	D	D	С	С	С	С	С	С	F			
BA-0259	Ted Gisclair Lock Structure	N/A	D	D	С	С	С	С	С	С	С	С	F	
TV-0096	Cheniere Au Tigre Shoreline Protection Gap Closure	N/A	D	D	D	С	С	С	F					
TV-0097	Cheniere Au Tigre Ridge Restoration	N/A	D	D	D	С	С	С	F					
TV-0092	Little Valley Bayou Flood Protection Project <sup>1</sup>	N/A	D	D	D	С	С	С	С	С	F			
TV-0093	George Lancon Flood Protection Project <sup>1</sup>	N/A	D	D	D	С	С	С	С	С	F			
TV-0094	Rutton Rill Road Flood Protection Project <sup>1</sup>	N/A	D	D	D	С	С	С	С	С	F			
TV-0095	Stumpy Bayou Flood Protection Project <sup>1</sup>	N/A	D	D	D	С	С	С	С	С	F			
BA-0253	Grand Isle Back Levee	N/A	D	D	D	D	С	С	С	F				

TABLE 3: PROJECTED THREE-YEAR SCHEDULES FOR ACTIVE STATE-ONLY PROJECTS (FY 2025 - 2027) (CONTINUED)

		Federal	20	24		20	25			20	26		20	27
Project ID	Project Name	Sponsor	1Q 2025	2Q 2025	3Q 2025	4Q 2025	1Q 2026	2Q 2026	3Q 2026	4Q 2026	1Q 2027	2Q 2027	3Q 2027	4Q 2027
ME-0039	Schooner Bayou Rehabilitation	N/A	D	D	D	D	С	С	С	F				
TE-0168	St. Mary Back Lakeside Flood Protection	N/A	D	D	D	D	С	С	С	С	С	F		
BA-0260	Northwest Little Lake Marsh Creation <sup>4</sup>	N/A	D	D	D	D	С	С	С	С	С	С	F	
TV-0088	East Rainey Marsh Creation (E&D)	N/A	D	D	D	W	W	W	W	W	W	W	W	W
ME-0040	White Lake Shoreline Protection	N/A	D	D	D	D	W	W	W	W	W	W	W	W
TV-0090	Vermilion Parish Ridge Restoration & Shoreline Protection	N/A	D	D	D	D	W	W	W	W	W	W	W	W
PO-0205	Fritchie Marsh - Salt Bayou Marsh Creation	N/A	D	D	D	D	D	D	W	W	W	W	W	W
TV-0100	State Wildlife Refuge Marsh Creation	N/A	D	D	D	D	D	D	D	W	W	W	W	W
PO-0206	Amite River Diversion Canal Swamp Restoration	N/A	D	D	D	D	D	D	D	D	W	W	W	W
CAPITAL OL	ITLAY PROJECTS													
AT-0025	Boy Scouts of America Swamp Base Boat Launch <sup>5</sup>	N/A	F											
AT-0032	Bayou Pigeon Boat Launch	N/A	С	С	O	F								
AT-0022	East Grand Lake Upper Region⁵	N/A	D	D	O	О	С	F						
AT-0034	Murphy Lake Depth Restoration⁵	N/A	D	D	О	О	С	С	С	т				
Not Avail.	Cajun Coast Welcome Center Trail <sup>5</sup>	N/A	D	D	О	О	С	С	C	т				
Not Avail.	Sandy Cove Boat Launch <sup>5</sup>	N/A	D	D	D	D	С	С	С	F				
Not Avail.	Dredge Big Bayou Pigeon⁵	N/A	D	D	D	D	С	С	С	F				
Not Avail.	Grimmett Canal⁵	N/A	D	D	D	D	С	С	С	F				
Not Avail.	Pointe Coupee Water Flow Improvements <sup>5</sup>	N/A	D	D	D	D	С	С	С	F				
	tially funded by GOMESA funds. tially funded by Capital Outlay funds.													

- Project partially funded by Capital Outlay funds.
   Project partially funded by FEMA funds.
   Project partially funded by NFWF funds.
   Project implemented through the Atchafalaya Basin Program.

#### TABLE 4: PROJECTED THREE-YEAR SCHEDULES FOR ACTIVE HSDRRS AND OTHER FEDERAL PROTECTION PROJECTS (FY 2025 - 2027)1

5	B deal Nove	Federal	20	24		20	25			20	26		20	27
Project ID	Project Name	Sponsor	1Q 2025	2Q 2025	3Q 2025	4Q 2025	1Q 2026	2Q 2026	3Q 2026	4Q 2026	1Q 2027	2Q 2027	3Q 2027	4Q 2027
BA-0067	New Orleans to Venice <sup>1,2,3</sup>	USACE	С	С	С	С	F							
BA-0158	New Orleans to Venice Mitigation - Plaquemines Non-Federal <sup>1,2,3</sup>	USACE	С	С	С	С	F							
PO-0062	West Shore - Lake Pontchartrain, Louisiana Hurricane Protection <sup>1,4</sup>	USACE	С	С	С	С	С	С	С	С	С	С	С	С
PO-0057	SELA - Overall <sup>2,3</sup>	USACE	С	С	С	С	С	С	С	С	С	С	С	С
AT-0012	Alexandria to the Gulf Feasibility Study	USACE	Р	Р	Р	Р	Р	Р	Р	А	Р	Р	Р	Р
AT-0031	Morganza Upper Basin Feasibility Study	USACE	Р	Р	Р	Р	Р	Р	Р	Р	Р	Р	Р	Р
BA-0265	Lafitte Area Flood Risk Feasibility Study	USACE	Р	Р	Р	Р	Р	Р	Р	Р	Р	Р		
PO-0201	South Tangipahoa Feasibility Study	USACE	Р	Р	Р	Р	Р	Р	Р	Р	Р	Р		
	0 999 60 1 1	•												

- OM&M duties are the responsibility of the local sponsor. Schedule based on USACE estimates. State expenditures may be covered with Surplus allocation for HSDRRS LERRDS. Project partially funded by GOMESA funds.
- Feasibility & Planning
- Awaiting Additional W Funding for Implementation
- Construction
- Engineering & Design
- C Construction
- Both Design & Construction
- Program Implementation

TABLE 5: PROJECTED THREE-YEAR SCHEDULES FOR ACTIVE GOMESA PROJECTS (FY 2025 - 2027)

D :		Federal	20	24		20	25			20	26		20	27
Project ID	Project Name	Sponsor	1Q 2025	2Q 2025	3Q 2025	4Q 2025	1Q 2026	2Q 2026	3Q 2026	4Q 2026	1Q 2027	2Q 2027	3Q 2027	4Q 2027
BA-0251	Port Fourchon Shoreline Protection	воем	F											
BA-0231	Storm Surge Risk Reduction for Reach E-North (SLLD)	воем	С	F										
BA-0250	Section F Berm Improvement	воем	С	F										
TE-0167	MTG Reach E Levee Lift	воем	С	F										
BA-0220	Sunset Levee Upper Barataria Risk Reduction (UBRR)	воем	С	С	F									
BA-0246	Section D Storm Surge Risk Reduction	воем	С	С	F									
BA-0221	Pumping Capacity Improvements Phase 1	воем	С	С	С	F								
BA-0248	Ludevine Pump Station	воем	С	С	С	F								
PO-0187	Jefferson Parish Lakefront Shoreline Protection	воем	С	С	С	F								
BA-0273	Section A East Increment Improvement	воем	С	С	С	С	F							
BA-0224	Lower Lafitte Tidal Protection	воем	С	С	С	С	С	С	F					
BA-0223	Goose Bayou Tidal Protection	воем	С	С	С	С	С	С	С	С	С	F		
BA-0263	MTG Eastern Tie-in Levee Improvements (NLLD) <sup>1</sup>	воем	D	С	С	С	С	С	С	F				
TE-0173	Grand Bayou Pump Station	воем	D	С	С	С	С	С	С	С	F			
PO-0184	St. Tammany Storm Surge Risk Reduction	воем	D	D	D	D	D	D	D	С	С	С	С	С
BA-0277	Grand Isle Shoreline	воем	D	D	D	D								
BS-0033	East Bank Sediment Transport Corridor	воем	D	D	W	W	W	W	W	W	W	W	W	W
BA-0272	Bay Adams Marsh & Ridge Restoration	воем	D	D	D	D	D	D	D	D	W	W	W	W
TE-0172	Recertification System	воем	Р	Р	Р	Р								
TV-0086	Jefferson Canal Flap Gate <sup>2</sup>	воем												
Not Avail.	T-Wall for Cousins Pump Station <sup>2</sup>	воем												
Not Avail.	Section A West Improvements <sup>2</sup>	воем												
Not Avail.	Amelia Levee <sup>2</sup>	воем												
Not Avail.	Lakeside Project Improvements <sup>2</sup>	воем												
Not Avail.	St. Mary Hydrologic Restoration <sup>2</sup>	воем												
Not Avail.	Bayou Teche Floodgate <sup>2</sup>	воем												
Not Avail.	White Lake Conservation Area Master Plan <sup>2</sup>	воем												
Not Avail.	Marsh Island Barrier Marsh Creation <sup>2</sup>	воем												
1. Project par	tially funded by Surplus funds.													

Project partially funded by Surplus funds.
 Schedule under development.

TABLE 6: PROJECTED THREE-YEAR SCHEDULES FOR ACTIVE CDBG PROJECTS (FY 2025 - 2027)

Durait and ID	Don't at Nove	Federal	20	24		20	25			20	26		20	27
Project ID	Project Name	Sponsor	1Q 2025	2Q 2025	3Q 2025	4Q 2025	1Q 2026	2Q 2026	3Q 2026	4Q 2026	1Q 2027	2Q 2027	3Q 2027	4Q 2027
LA-0290	Statewide Floodplain Management (Watershed Initiative)	HUD	1	-1	Τ	1	Τ	-1	-1	1	-1	1	-1	- 1
P Feasibility & Plannin			onstruc	tion	В		Desig struction		1	Progra Impler	am mentat	tion		

TABLE 7: PROJECTED THREE-YEAR SCHEDULES FOR ACTIVE AND PROPOSED OIL SPILL PROJECTS (FY 2025 - 2027)

		Federal	20	24		20	25			20	26		20.	27
Project ID	Project Name	Sponsor	1Q 2025	2Q 2025	3Q 2025	4Q 2025	1Q 2026	2Q 2026	3Q 2026	4Q 2026	1Q 2027	2Q 2027	3Q 2027	4Q 2027
DEEPWATER	HORIZON NRDA PROJECTS													
PO-0163	Golden Triangle Marsh Creation	EPA	С	F										
PO-0180	Lake Borgne Marsh Creation - Increment 1	DOI	С	F										
BA-0213	Bayou Segnette State Park Improvements	EPA	С	С	С	F								
TE-0165	Terrebonne HNC Island Restoration	DOI	С	С	С	F								
BA-0234	WHARF Phase 1	EPA	С	С	С	Ħ								
BA-0236	Louisiana Wetlands Education Center	EPA	С	С	С	Ħ								
BA-0237	Des Allemands Boat Launch	EPA	С	С	С	F								
TE-0170	Bayou Dularge Ridge & Marsh Creation	NOAA	С	С	С	F								
TV-0084	Chitimacha Boat Launch	EPA	С	С	С	F								
BA-0214	Grand Isle State Park Improvements	EPA	С	С	С	С	С	С	С	С	F			
PO-0178	Bayou La Loutre Ridge Restoration & Marsh Creation	NOAA	С	С	С	С	С	С	С	С	F			
BA-0153	Mid-Barataria Sediment Diversion	NOAA	С	С	С	С	С	С	С	С	С	С	С	С
TE-0139	Terrebonne Basin Ridge & Marsh Creation - Bayou Terrebonne Increment	DOI	С	С	С	С	С	С	С	С	С	С	С	С
PO-0199	Chandeleur Island Restoration <sup>1</sup>	USFWS	D	D	D	D	D	D	С	С	С	С	С	С
TE-0163	Raccoon Island Restoration	NOAA	D	D	D	D	D	D	D	D	D	D	С	С
MR-0173	Bird's Foot Delta Hydrologic Restoration	DOI	D	D	D	D	D	D	D	D	D	D	D	D
PO-0191	East Orleans Landbridge Restoration	NOAA	D	W	W	W	W	W	W	W	W	W	W	W
DEEPWATER	HORIZON NEWF PROJECTS													
BS-0030	Mid-Breton Sediment Diversion	N/A	D	D	D	D	D	D	С	С	С	С	С	С
TE-0110	Increase Atchafalaya Flow to Eastern Terrebonne	N/A	D	D	D	D	W	W	W	W	W	W	W	W
LA-0276	Sediment Diversion Implementation & Program Management	N/A	1	1	1	1	1	1						
NON-DEEPW	ATER HORIZON NEWF PROJECTS													
PO-0204	Central Wetlands Hydrologic Restoration	N/A	D	D	D	W	W	W	W	W	W	W	W	W
PO-0207	Irish Bayou Living Shoreline	N/A	D	D	D	D	D	D	D	О	W	W	W	W
RESTORE PE	ROJECTS													
ME-0035	Rockefeller Refuge Shoreline Stabilization Project <sup>2</sup>	N/A	F											
PO-0183	Manchac Landbridge Shoreline Protection <sup>1,2</sup>	N/A	F											
TE-0113	Houma Navigation Canal Lock Complex <sup>1</sup>	N/A	В	С	С	С	С	F						
PO-0029	River Reintroduction into Maurepas Swamp	N/A	В	В	В	В	В	В	С	С	С	С	С	С
CS-0087	Calcasieu-Sabine Large Scale Marsh & Hydrologic Restoration	N/A	D	D	В	В	В	В	В	В	С	С	С	С
TE-0145	Grand Bayou Freshwater Reintroduction	N/A	D	D	D									
MR-0168	Lowermost Mississippi River Management Program	N/A	Р	Р										
BS-0034	Lake Lery Marsh Creation (Phase 2) <sup>2,3</sup>	N/A												
Project fun	ded partially by Surplus funding.													

Feasibility & Planning

W Awaiting Additional Funding for Implementation

Construction Complete

D Engineering & Design

C Construction

Both Design & Construction

Program Implementation

Project funded partially by Surplus funding.
 Project received RESTORE Parish Match funding.
 Schedule under development.







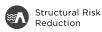














FY 2025 ANNUAL PLAN

TABLE 8: ACTIVE PROJECTS IN FY 2025 - SOUTHWEST REGION

Map ID	Project Name	Active Phase FY 2025	Total Project Value
CWPPRA	PHASE I PROJECTS		
1	Sabine Refuge Marsh Creation Cycles 6 & 7	E&D	\$13,759,428
2	East Cove Marsh Creation	E&D	\$29,114,437
CWPPRA	PHASE II PROJECTS		
3	No Name Bayou Marsh Creation & Nourishment	CON	\$29,503,137
4	South Grand Chenier Marsh Creation - Baker Tract	E&D	\$31,491,026
WRDA PR	OJECTS		
5	Southwest Coastal Louisiana	CON	\$3,392,226,000
STATE-OF	NLY PROJECTS		
6	Cameron Gulf Shoreline Protection	CON	\$14,000,000
7	Schooner Bayou Restoration	E&D	\$1,000,000
8	White Lake Shoreline Protection	E&D	\$2,000,000
9	North Vermilion Bay Shoreline Protection	CON	\$9,900,000
10	East Rainey Marsh Creation	E&D	\$137,000,000
11	Vermilion Parish Ridge Restoration & Shoreline Protection	E&D	\$13,000,000
12	Cheniere Au Tigre Shoreline Protection Gap Closure	CON	\$2,250,000
13	Cheniere Au Tigre Ridge Restoration	CON	\$1,000,000
14	State Refuge Restoration	E&D	\$7,000,000
RESTORE	PROJECTS	'	
15	Calcasieu-Sabine Large-Scale Marsh & Hydrologic Restoration	CON	\$263,936,388
16	Rockefeller Shoreline Protection - RESTORE Parish Matching	CON	\$8,671,531
17	White Lake Conservation Area Master Plan	PLN	\$500,000





















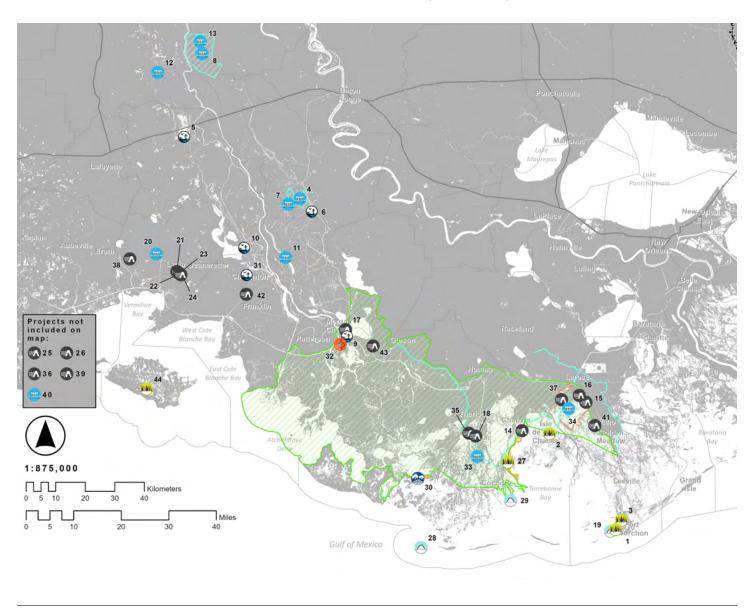


FY 2025 ANNUAL PLAN

TABLE 9: ACTIVE PROJECTS IN FY 2025 - SOUTH CENTRAL REGION

Map ID	Project Name	Active Phase FY 2025	Total Project Value
CWPPRA	PHASE I PROJECTS		
1	Port Fourchon Marsh Creation	E&D	\$37,075,992
CWPPRA	PHASE II PROJECTS		
2	Island Road Marsh Creation & Nourishment	CON	\$40,435,267
3	West Fourchon Marsh Creation	CON	\$30,655,764
STATE-O	NLY PROJECTS		
4	East Grand Lake Upper Region	CON	\$3,589,120
5	Boy Scouts of America Swamp Base Boat Launch	CON	\$1,500,000
6	Bayou Pigeon Boat Launch	CON	\$120,000
7	Murphy Lake Depth Restoration	E&D	\$300,000
8	Point Coupee Drainage Improvements	CON	\$380,000
9	Cajun Coast Welcome Center Trail	E&D	\$500,000
10	Sandy Cove Boat Launch	E&D	\$500,000
11	Dredge Big Bayou Pigeon	E&D	\$3,000,000
12	Grimmett Canal	E&D	\$3,000,000
13	Pointe Coupee Water Flow Improvements	E&D	\$3,000,000
14	Morganza to the Gulf	CON	\$6,609,870,000
15	Larose to Golden Meadow System Improvements	CON	\$5,317,174
16	Reach L Mitigation	CON	\$11,474,425
17	St. Mary Back Lakeside Flood Protection	E&D	\$14,400,000
18	MTG Levee Improvements - TLCD	CON	\$5,000,000
19	West Belle Headland Repairs	CON	\$73,289,150
20	Rodere Canal Water Control Structure	CON	\$2,300,000
21	Little Valley Bayou Flood Protection Project	CON	\$6,286,569
22	George Lancon Flood Protection Project	CON	\$3,428,565
23	Rutton Rill Road Flood Protection Project	CON	\$3,928,864
24	Stumpy Bayou Flood Protection Project	CON	\$8,415,526
HSDRRS	& OTHER FEDERAL PROTECTION PROJECTS		
25	Alexandria to the Gulf Feasibility Study	PLN	\$6,000,000
26	Morganza Upper Basin Feasibility Study	PLN	\$3,000,000

MAP 2: ACTIVE PROJECTS IN FY 2025 - SOUTH CENTRAL REGION (CONTINUED)







Barrier Island Restoration















FY 2025 ANNUAL PLAN

TABLE 9: ACTIVE PROJECTS IN FY 2025 - SOUTH CENTRAL REGION (CONTINUED)

Map ID	Project Name	Active Phase FY 2025	Total Project Value
DEEPWAT	TER HORIZON NRDA PROJECTS		
27	Terrebonne Basin Ridge & Marsh Creation - Bayou Terrebonne Increment	CON	\$162,345,000
28	Raccoon Island Restoration	E&D	\$86,800,000
29	Terrebonne HNC Island Restoration	CON	\$38,750,000
30	Bayou Dularge Ridge & Marsh Creation	CON	\$65,462,980
31	Chitimacha Boat Launch	CON	\$650,000
NFWF PR	OJECTS		
32	Increase Atchafalaya Flow to Eastern Terrebonne	E&D	\$415,215,000
RESTORE	PROJECTS		
33	Houma Navigation Canal Lock Complex	CON	\$357,784,732
34	Grand Bayou Freshwater Reintroduction	E&D	\$874,533
GOMESA	PROJECTS		
35	MTG Reach E Levee Lift	CON	\$11,700,000
36	Recertification System	PLN	\$1,000,000
37	Grand Bayou Pump Station	CON	\$8,000,000
38	Jefferson Canal Flap Gate	CON	\$3,163,000
39	Lakeside Project Improvements	E&D	\$9,519,000
40	St. Mary Hydrologic Restoration	E&D	\$2,000,000
41	Section A West Improvements	CON	\$2,000,000
42	Bayou Teche Floodgate	CON	\$2,000,000
43	Amelia Levee	E&D	\$2,000,000
44	Marsh Island Barrier Marsh Creation	E&D	\$3,000,000



















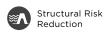




TABLE 10: ACTIVE PROJECTS IN FY 2025 - SOUTHEAST REGION

Map ID	Project Name	Active Phase FY 2025	Total Project Value
CWPPRA	PHASE I PROJECTS		
1	Grand Bayou Ridge & Marsh Restoration Increment 2	E&D	\$42,657,227
2	Northeast Turtle Bay Marsh Creation Extension	E&D	\$35,258,476
3	Northwest Little Lake Marsh Creation	E&D	\$43,657,530
4	Northwest Little Lake Extension	E&D	\$32,119,728
5	North Delacroix Marsh Creation & Terracing	E&D	\$35,521,865
6	Yscloskey Marsh Creation	E&D	\$44,073,793
7	South Delacroix Marsh Creation	E&D	\$46,666,731
CWPPRA	PHASE II PROJECTS		
8	Grand Bayou Ridge & Marsh Creation	CON	\$40,235,427
9	Mid Breton Land Bridge Marsh Creation & Terracing	CON	\$37,358,959
10	East Delacroix Marsh Creation & Terracing	CON	\$37,816,133
11	Breton Landbridge Marsh Creation (West)	CON	\$36,413,043
12	Reggio Marsh Creation & Hydrologic Restoration	CON	\$33,638,137
13	LaBranche East Marsh Creation <sup>1</sup>	CON	\$56,935,926
14	St. Catherine Island Marsh Creation & Shoreline Protection	CON	\$25,324,715
15	Bayou Cane Marsh Creation	CON	\$31,600,635
WRDA PR	OJECTS		
16	LCA Modification of Davis Pond Diversion	PLN	\$3,000,000
STATE-ON	NLY PROJECTS		
17	Rosethorne Tidal Protection	CON	\$42,295,248
18	Pailet Basin Tidal Protection	CON	\$30,000,000
19	Crown Point Tidal Protection	CON	\$59,478,146
20	Grand Isle Back Levee	E&D	\$2,000,000
21	Plaquemines Parish Drainage Improvements	CON	\$2,300,000
22	Lockport to Larose Reach B1	CON	\$1,000,000
23	Ted Gisclair Lock Structure	CON	\$5,000,000
24	Northwest Little Lake Marsh Creation Increment 2	E&D	\$38,000,000
25	MTG Levee Improvements - NLLD	CON	\$8,000,000
26	St. Charles Parish Crawford Canal/Sunset Pump Station	CON	\$6,000,000
27	Sugar Ridge Pump Station	CON	\$5,000,000
28	Industrial Park Avenue Improvements	CON	\$1,250,000
29	Jefferson Parish Bucktown Living Shoreline Protection	CON	\$15,500,000
30	LaBranche Shoreline Protection	CON	\$24,500,000
31	Montz Pump Station	CON	\$11,624,938
32	Fritchie Marsh - Salt Bayou Marsh Creation	E&D	\$1,400,000
33	Amite River Diversion Canal Swamp Restoration	E&D	\$3,000,000
HSDRRS 8	& OTHER FEDERAL PROTECTION PROJECTS		
34	New Orleans to Venice	CON	\$1,301,523,760
35	New Orleans to Venice Mitigation - Plaquemines Non-Federal	CON	\$63,000,000
36	Lafitte Area Flood Risk Feasibility Study	PLN	\$3,000,000
	SELA - Overall	CON	\$1,170,974,586
37			
37	West Shore-Lake Pontchartrain, Louisiana Hurricane Protection	CON	\$760,000,000





Barrier Island Restoration



Diversion





Landbridge



Marsh Creation



Misc.





Oyster Reef Restoration



Ridge Restoration







FY 2025 ANNUAL PLAN

TABLE 10: ACTIVE PROJECTS IN FY 2025 - SOUTHEAST REGION (CONTINUED)

Map ID	Project Name	Active Phase FY 2025	Total Project Value						
DEEPWATER HORIZON NRDA PROJECTS									
40	Mid-Barataria Sediment Diversion	CON	\$2,920,000,000						
41	Bayou Segnette State Park Improvements	CON	\$2,126,724						
42	Grand Isle State Park Improvements	CON	\$6,126,967						
43	WHARF Phase 1	CON	\$995,000						
44	Louisiana Wetlands Education Center	CON	\$2,000,000						
45	Des Allemands Boat Launch	CON	\$1,841,111						
46	Bird's Foot Delta Hydrologic Restoration	E&D	\$165,000,000						
47	Golden Triangle Marsh Creation	CON	\$54,347,733						
48	Bayou LaLoutre Ridge Restoration & Marsh Creation	CON	\$35,476,459						
49	Lake Borgne Marsh Creation - Increment 1	CON	\$114,642,153						
50	East Orleans Landbridge Restoration	E&D	\$59,201,416						
51	Chandeleur Island Restoration Project	E&D	In Development						
DEEPWAT	ER HORIZON NEWE PROJECTS								
52	Mid-Breton Sediment Diversion	E&D	\$798,609,888						
NON-DEE	PWATER HORIZON NFWF PROJECTS								
53	Central Wetlands Hydrologic Restoration	E&D	\$10,189,866						
54	Irish Bayou Living Shoreline	E&D	\$1,256,480						
RESTORE	PROJECTS								
55	Lake Lery Marsh Creation (Phase 2)	CON	\$3,081,000						
56	Lowermost Mississippi River Management Program	PLN	\$9,300,000						
57	River Reintroduction into Maurepas Swamp	CON	\$330,064,299						
58	Manchac Landbridge (Rock Breakwater) Shoreline Protection	CON	\$3,671,137						
GOMESA	PROJECTS								
59	Sunset Levee Upper Barataria Risk Reduction (UBRR)	CON	\$3,500,000						
60	Pumping Capacity Improvements Phase 1	CON	\$96,474,202						
61	Goose Bayou Tidal Protection	CON	\$20,213,854						
62	Lower Lafitte Tidal Protection	CON	\$20,694,026						
63	Storm Surge Risk Reduction for Reach E-North (SLLD)	CON	\$1,500,000						
64	Section D Storm Surge Risk Reduction	CON	\$500,000						
65	Ludevine Pump Station	CON	\$4,420,000						
66	Section F Berm Improvement	CON	\$3,278,530						
67	Port Fourchon Shoreline Protection	CON	\$2,000,000						
68	MTG Eastern Tie-in Levee Improvements	CON	\$7,130,000						
69	Bay Adams Marsh & Ridge Restoration	E&D	\$84,900,000						
	Section A East Increment Improvement	CON	\$7,000,000						
70		1							
70 71	Grand Isle Shoreline	E&D	\$1,500,000						
	Grand Isle Shoreline  East Bank Sediment Transport Corridor	E&D E&D	\$1,500,000 \$63,166,660						
71									
71 72	East Bank Sediment Transport Corridor	E&D	\$63,166,660						

TABLE 11: PROJECTED THREE-YEAR REVENUES (FY 2025 - FY 2027)

Program/Funding Source	FY 2025	FY 2026	FY 2027	Program Total (FY 2025 - 2027)
CPR Trust Fund Annual Revenue <sup>1,2</sup>	\$25,000,000	\$25,000,000	\$25,000,000	\$75,000,000
CPR Trust Fund Carried Forward	\$76,002,589	\$46,309,786	\$27,031,476	\$149,343,851
CWPPRA Federal Funds <sup>3</sup>	\$117,672,750	\$95,252,868	\$66,766,927	\$279,692,545
GOMESA <sup>1,4</sup>	\$90,000,000	\$90,000,000	\$100,000,000	\$280,000,000
GOMESA Carried Forward⁵	\$79,582,228	\$89,835,376	\$84,101,339	\$253,518,943
Surplus Funding (Previously Appropriated) <sup>6</sup>	\$238,301,863	\$81,840,186	\$33,016,031	\$353,158,080
Community Development Block Grants	\$2,500,000	\$1,000,000	\$1,000,000	\$4,500,000
Capital Outlay Funding (Previously Appropriated)	\$38,491,000	\$11,159,000	\$725,000	\$50,375,000
One-Time Legislative Appropriation Funding (Previously Appropriated)	\$2,787,758	\$2,000,000	\$747,050	\$5,534,808
NRDA Revenues (Deepwater Horizon)	\$543,513,618	\$202,296,121	\$588,206,110	\$1,334,015,849
NFWF Revenues (Deepwater Horizon)	\$185,378,599	\$454,271,587	\$69,166,810	\$708,816,996
RESTORE Revenues (Deepwater Horizon)	\$172,564,287	\$162,106,508	\$140,352,000	\$475,022,795
NRDA Revenues (Non-Deepwater Horizon) <sup>7</sup>	\$115,060	\$100,328	\$911,528	\$1,126,916
NFWF Revenues (Non-Deepwater Horizon) <sup>8</sup>	\$6,204,000	\$500,000	\$0	\$6,704,000
LDNR Mitigation Funds <sup>9</sup>	\$500,000	\$500,000	\$500,000	\$1,500,000
LDNR Beneficial Use Funds <sup>9</sup>	\$500,000	\$500,000	\$500,000	\$1,500,000
OM&M Federal Funds <sup>10</sup>	\$45,735,356	\$26,358,847	\$23,023,541	\$95,117,744
OM&M FEMA Funds	\$56,651,400	\$15,775,200	\$0	\$72,426,600
LOSCO Funding <sup>11</sup>	\$140,400	\$140,400	\$136,240	\$417,040
BOEM Funding <sup>12</sup>	\$1,700,000	\$980,000	\$980,000	\$3,660,000
FEMA FMA Funding <sup>13</sup>	\$100,000	\$0	\$0	\$100,000
Hypoxia Task Force Funding <sup>14</sup>	\$25,000	\$20,000	\$20,000	\$65,000
NOAA Grant Funding <sup>15</sup>	\$5,900,000	\$37,000,000	\$65,000,000	\$107,900,000
EPA Grant Funding <sup>16</sup>	\$2,000,000	\$0	\$0	\$2,000,000
Project Billing <sup>17</sup>	\$19,298,342	\$20,000,000	\$20,000,000	\$59,298,342
Total Projected Revenue <sup>18</sup>	\$1,710,664,249	\$1,362,946,207	\$1,247,184,052	\$4,320,794,509

- Annually recurring revenue source to be spent in accordance with the Louisiana Constitution, specifically State Law Section 214.5.4(E) and the provisions within paragraph (3). Estimate tied to mineral revenue.
- Represents anticipated Federal reimbursement for CWPPRA projects led by CPRA in which the State is initially incurring more than its 15% cost share during project implementation.

  GOMESA funds must be disbursed to the applicable states by the end of the federal fiscal year. FY 2025 GOMESA funds are anticipated to be received around April 2025 (4Q25).

  Represents carry-forward of unexpended funds from prior-year GOMESA payments.

  Includes funding from previously appropriated budget surpluses (see Table 19 for details).

- Funding to be utilized for the implementation of Long Point Bayou Marsh Creation (CS-0085). Funding to be utilized for Central Wetlands Hydrologic Restoration (PO-0204) and Irish Bayou Living Shoreline.
- 9. Supplemental funding to augment construction of eligible projects (specific projects to be determined at a later date).

  10. Represents anticipated Federal reimbursement for CWPPRA and WRDA OM&M activities led by CPRA in which the State is initially incurring more than its cost share during project implementation.
- 11. Represents reimbursement of expenditures for CPRA (non-DWH) oil spill response activities.

  12. Funding will be utilized for Regional Geology and Sediment Management tasks (see Table 13).
- 13. Funding would be used to support planning activities for the FEMA Flood Mitigation Assistance Program and is subject to grant approval.
  14. Funding provided by LDEQ for development of a Gulf Hypoxia Program.
- 18. Contingent upon funding provided by NOAA Climate Resiliency Grants, NOAA OCM Noncompetitive Grant for Pointe-aux-Chenes Terraces, NOAA OCM Competitive Grant for Marsh Island Restoration, and NOAA Transformational Grant for Chandeleur Island Restoration.

  16. Contingent upon receipt of an Environmental Justice Government to Government to evaluate flood insurance reduction practices.

  17. Represents salary and other work-in-kind reimbursements for work performed on projects in funding programs listed in the table above.

  18. New project opportunities may arise if additional funds become available after the approval of the Annual Plan, and conditions may necessitate reprogramming of existing funds to
- address changes on the ground. If necessary, reprogramming of existing and new funds would occur, with approval from the CPRA, to ensure that limited coastal program funds are allocated in accordance with Master Plan objectives. CPRA has been granted authority to reprogram dollars from approved funding streams and to reallocate dollars to best meet new opportunities or needs. Such flexibility allows the coastal program to respond effectively to unforeseen events that take place outside the legislatively mandated planning cycle.

TABLE 12: PROJECTED THREE-YEAR EXPENDITURES (FY 2025 - FY 2027)

Program/Funding Source	FY 2025	FY 2026	FY 2027	Program Total (FY 2025 - 2027)
CWPPRA State Expenditures (not including Surplus expenditures) <sup>2</sup>	\$61,169,651	\$32,861,830	\$13,233,073	\$107,264,554
CWPPRA Federal Expenditures <sup>3</sup>	\$117,672,750	\$95,252,868	\$66,766,927	\$279,692,545
GOMESA Expenditures	\$169,582,228	\$179,835,376	\$184,101,339	\$533,518,943
WRDA Project Expenditures (not including Surplus expenditures)	\$500,000	\$500,000	\$500,000	\$1,500,000
Surplus Project and Program Expenditures <sup>4</sup>	\$238,301,863	\$81,840,186	\$33,016,031	\$353,158,080
Community Development Block Grants	\$2,500,000	\$1,000,000	\$1,000,000	\$4,500,000
Capital Outlay Project Expenditures	\$38,491,000	\$11,159,000	\$725,000	\$50,375,000
One-Time Legislative Appropriation Project Expenditures	\$2,787,758	\$2,000,000	\$747,050	\$5,534,808
State-Only Project Expenditures (Non-Surplus)	\$4,387,492	\$3,101,048	\$2,682,343	\$10,170,883
NRDA Expenditures (Deepwater Horizon)	\$543,513,618	\$202,296,121	\$588,206,110	\$1,334,015,849
NFWF Expenditures (Deepwater Horizon) (not including Surplus Expenditures)	\$185,378,599	\$454,271,587	\$69,166,810	\$708,816,996
RESTORE Expenditures ( <i>Deepwater Horizon</i> ) (not including Surplus Expenditures)	\$172,564,287	\$162,106,508	\$140,352,000	\$475,022,795
NRDA Expenditures (Non-Deepwater Horizon)⁵	\$115,060	\$100,328	\$911,528	\$1,126,916
NFWF Revenues (Non-Deepwater Horizon) <sup>6</sup>	\$6,204,000	\$500,000	\$0	\$6,704,000
LDNR Mitigation Expenditures <sup>7</sup>	\$500,000	\$500,000	\$500,000	\$1,500,000
LDNR Beneficial Use Expenditures <sup>7</sup>	\$500,000	\$500,000	\$500,000	\$1,500,000
OM&M - State Expenditures (not including Surplus or GOMESA expenditures)	\$14,591,573	\$10,732,922	\$9,976,870	\$35,301,364
OM&M - Federal Expenditures <sup>a</sup>	\$45,735,356	\$26,358,847	\$23,023,541	\$95,117,744
OM&M - FEMA Expenditures	\$56,651,400	\$15,775,200	\$0	\$72,426,600
LDNR/LDWF/LOSCO Funding	\$0	\$0	\$0	\$0
BOEM Expenditures <sup>9</sup>	\$1,700,000	\$980,000	\$980,000	\$3,660,000
FEMA FMA Expenditures <sup>10</sup>	\$100,000	\$0	\$0	\$100,000
Hypoxia Task Force Expenditures <sup>11</sup>	\$25,000	\$20,000	\$20,000	\$65,000
NOAA Grant Expenditures <sup>12</sup>	\$5,900,000	\$37,000,000	\$65,000,000	\$107,900,000
EPA Grant Expenditures <sup>13</sup>	\$2,000,000	\$0	\$0	\$2,000,000
State Programmatic/Adaptive Management Expenditures (see Table 14)	\$4,700,000	\$8,180,000	\$8,680,000	\$21,560,000
Operating Costs (see Tables 14 & 15)14,15	\$35,092,615	\$36,074,387	\$37,095,430	\$108,262,431
Total Planned Expenditures <sup>16</sup>	\$1,710,664,249	\$1,362,946,207	\$1,247,184,052	\$4,320,794,509

- Represents proposed expenditures provided that commensurate level of funding is received.
- Because CWPPRA projects compete for funding annually, CWPPRA expenditures as presented in Table 15 (which include projected expenditures for approved projects only) do not adequately capture likely CWPPRA expenditures in outlying years. The State's estimated CWPPRA expenditures for FY 2026 FY 2027 are therefore based on prior years' expenditures.
- Represents anticipated Federal reimbursement for CWPPRA projects led by CPRA in which the State is initially incurring more than its 15% cost share during project implementation.
- Includes funding from previously appropriated budget surpluses (see Table 19 for details). Funding to be utilized for the implementation of Long Point Bayou Marsh Creation (CS-0085)
- Funding to be utilized for Central Wetlands Hydrologic Restoration (PO-0204) and Irish Bayou Living Shoreline. Supplemental funding to augment construction of eligible projects (specific projects to be determined at a later date).
- 8. Represents anticipated Federal reimbursement for CWPPRA and WRDA OM&M activities led by CPRA in which the State is initially incurring more than its cost share during project
- Funding will be utilized for Regional Geology and Sediment Management tasks (see Table 13).
- 10. Funding would be used to support planning activities for the FEMA Flood Mitigation Assistance Program and is subject to grant approval.
  11. Funding provided by LDEQ for development of a Gulf Hypoxia Program.
- 12. Contingent upon funding provided by NOAA Climate Resiliency Grants, NOAA OCM Noncompetitive Grant for Pointe-aux-Chenes Terraces, NOAA OCM Competitive Grant for Marsh Island Restoration, and NOAA Transformational Grant for Chandeleur Island Restoration.

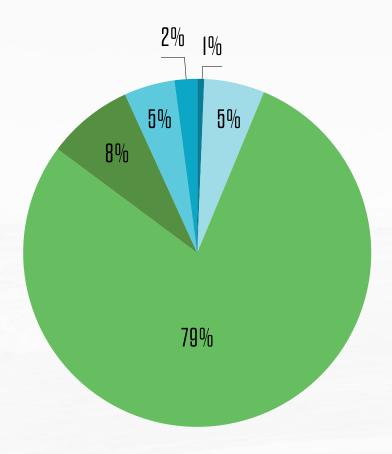
  13. Contingent upon receipt of an Environmental Justice Government to Government Grant to evaluate flood insurance reduction practices.

  14. In the event of a declared emergency, CPRA may need to expend Operating Costs in support of the State's disaster response efforts. Up to 75 percent of these expenditures would be
- reimbursable by FEMA.

15. Operating Costs include Three-Year Operating Expenditures (see Table 14), Assistance to Levee Authorities (see Table 13), and Project Support (see Table 13).

16. New project opportunities may arise if additional funds become available after the approval of the Annual Plan, and conditions may necessitate reprogramming of existing funds to address changes on the ground. If necessary, reprogramming of existing and new funds would occur, with approval from the CPRA, to ensure that limited coastal program funds are allocated in accordance with Master Plan objectives. CPRA has been granted authority to reprogram dollars from approved funding streams and to reallocate dollars to best meet new opportunities or needs. Such flexibility allows the coastal program to respond effectively to unforeseen events that take place outside the legislatively mandated planning cycle.

FIGURE 1: PROJECTED FY 2025 EXPENDITURES BY PROJECT PHASE



PLANNING

\$11.8 MILLION

ENGINEERING & DESIGN

\$93 MILLION

CONSTRUCTION

\$1.35 BILLION

OPERATION, MAINTENANCE

& MONITORING

\$139 MILLION

ONGOING PROGRAMS

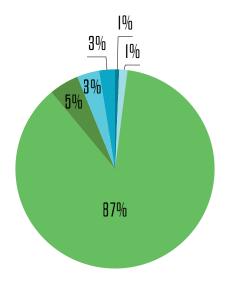
\$78.9 MILLION

\$35.1 MILLION

FY 2025 TOTAL EXPENDITURES

#### \$1.71 BILLION

FIGURE 2: PROJECTED FY 2026 EXPENDITURES BY PROJECT PHASE



PLANNING

\$10.1 MILLION

ENGINEERING

& DESIGN

\$17.4 MILLION

CONSTRUCTION

\$1.18 BILLION

OPERATION, MAINTENANCE

& MONITORING

\$69.5 MILLION

ONGOING PROGRAMS

& INITIATIVES

\$48.4 MILLION

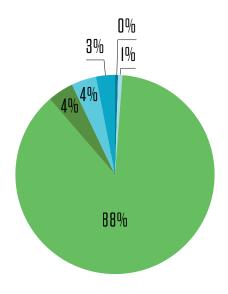
OPERATING COSTS

\$36.1 MILLION

FY 2026 TOTAL EXPENDITURES

## \$1.36 BILLION

FIGURE 3: PROJECTED FY 2027 EXPENDITURES BY PROJECT PHASE



PLANNING

\$6.5 MILLION

ENGINEERING & DESIGN

\$11.2 MILLION

CONSTRUCTION

\$1.09 BILLION

OPERATION, MAINTENANCE

& MONITORING

\$53 MILLION

ONGOING PROGRAMS

& INITIATIVES

\$47.4 MILLION

OPERATING COSTS

\$37.1 MILLION

FY 2027 TOTAL EXPENDITURES

## \$1.25 BILLION

TABLE 13: PROJECTED PROGRAMMATIC THREE-YEAR EXPENDITURES (FY 2025 - FY 2027)

Program ID	Program Name	FY 2025	FY 2026	FY 2027	Program Total (FY 2025 - 2027)
ONGOING PROGR	AM EXPENDITURES				
N/A	Beneficial Use Program <sup>1</sup>	\$2,000,000	\$2,000,000	\$2,000,000	\$6,000,000
LA-0251	Barrier Island Maintenance Program <sup>2</sup>	\$0	TBD	TBD	\$0
N/A	Vegetative Plantings	\$500,000	\$500,000	\$500,000	\$1,500,000
PO-0162	Assistance to Levee Authorities	\$1,000,000	\$1,000,000	\$1,000,000	\$3,000,000
LA-0028	Restoration Partnerships <sup>2</sup>	\$1,000,000	\$1,000,000	\$1,000,000	\$3,000,000
N/A	Project Support	\$5,000,000	\$5,000,000	\$5,000,000	\$15,000,000
	Total Ongoing Programs Expenditures	\$9,500,000	\$9,500,000	\$9,500,000	\$28,500,000
ADAPTIVE MANA	GEMENT EXPENDITURES				
FUTURE PROJECT	T DEVELOPMENT				
LA-0255	Project Development & Implementation Program	\$400,000	\$400,000	\$400,000	\$1,200,000
LA-0261	Non-structural Program Development <sup>2</sup>	\$3,000,000	\$3,000,000	\$3,000,000	\$9,000,000
FOCUSED APPLIE	D RESEARCH				
LA-0158	Coastal Science Assistantship Program <sup>1</sup>	\$410,000	\$410,000	\$410,000	\$1,230,000
SCIENCE & TECHI	NICAL ADVISORY BOARDS				
LA-0260	Master Plan Advisory Committees <sup>1</sup>	\$50,000	\$250,000	\$250,000	\$550,000
MODEL DEVELOP	MENT & REFINEMENT				
LA-0250	Master Plan Predictive Models¹	\$4,000,000	\$4,000,000	\$4,000,000	\$12,000,000
MR-0016-SSPM	Small Scale Physical Mode <sup>13</sup>	\$500,000	\$500,000	\$500,000	\$1,500,000
SYSTEM WIDE AS	SESSMENT & MONITORING PROGRAM (SWAMP)				
N/A	SWAMP Implementation <sup>3,4,5</sup>	\$7,800,000	\$8,000,000	\$8,000,000	\$23,800,000
N/A	Fisheries⁵	\$1,400,000	\$1,400,000	\$1,510,000	\$4,310,000
LA-0226	Barrier Island Comprehensive Monitoring <sup>3,5</sup>	\$4,000,000	\$1,369,520	\$1,000,000	\$6,369,520
LA-0030	CRMS - Wetlands <sup>5</sup>	\$2,140,000	\$2,131,544	\$2,722,227	\$6,993,771
LA-0332	Barrier Island System Management <sup>5</sup>	\$750,000	\$100,000	\$100,000	\$950,000
N/A	Regional Geology & Sediment Management <sup>4,6</sup>	\$2,760,000	\$2,000,000	\$2,000,000	\$6,760,000
DATA MANAGEME	NT & ANALYSIS				
LA-0258	Data Management <sup>4,5,6</sup>	\$4,025,000	\$3,950,000	\$4,750,000	\$12,725,000
LA-0254	Monitoring Data Interpretations <sup>1,4,5</sup>	\$1,250,000	\$1,250,000	\$1,250,000	\$3,750,000
COMMUNICATION	& MESSAGING				
N/A	Workshop & Conference Development	\$175,000	\$175,000	\$175,000	\$525,000
N/A	Language Access	\$25,000	\$25,000	\$25,000	\$75,000
LA-0249	Coastal Education	\$600,000	\$600,000	\$600,000	\$1,800,000
OTHER ADAPTIVE	MANAGEMENT EXPENDITURES				
N/A	Oyster Industry Sustainability Initiative <sup>1</sup>	\$5,000,000	\$0	\$0	\$5,000,000
	Total Adaptive Management Expenditures	\$38,300,000	\$31,761,064	\$32,092,227	\$102,153,291
	TOTAL Programmatic Expenditures	\$47,785,000	\$39,061,064	\$40,192,227	\$127,038,291
Programmatic Surplus Expenditures (See Table 19)		\$1,000,000	\$0	\$0	\$1,000,000
Programmatic NRDA Expenditures (See Table 27)		\$11,515,000	\$9,227,160	\$9,632,227	\$30,374,387
Programmatic NFWF Expenditures (See Table 27)		\$2,300,000	\$2,373,904	\$2,300,000	\$6,973,904
	Programmatic RESTORE Expenditures (See Table 27)		\$7,620,000	\$8,420,000	\$24,260,000
	Programmatic GOMESA Expenditures (See Table 28)	\$12,350,000	\$5,660,000	\$5,160,000	\$23,170,000
	Programmatic BOEM Expenditures	\$1,700,000	\$980,000	\$980,000	\$3,660,000
	Programmatic Operations Expenditures	\$10,700,000	\$14,180,000	\$14,680,000	\$39,560,000

Program ID	Program Name	FY 2025	FY 2026	FY 2027	Program Total (FY 2025 - 2027)
2. FY 2025 expenditure 3. FY 2025 expenditure 4. FY 2025 expenditure 5. FY 2025 expenditure	es funded at least partially with GOMESA funds. es funded at least partially with Surplus funds (supplemental funding from the Tru es funded by NFWF Adaptive Management funds. es funded by RESTORE Adaptive Management funds. es funded by NRDA Adaptive Management funds. es funded by BOEM funds.	ist Fund may also be	utilized).		

### TABLE 14: STATE PROTECTION AND RESTORATION PROJECTED THREE-YEAR OPERATING EXPENDITURES (FY 2025 - FY 2027)

Program	FY 2025	FY 2026	FY 2027	Program Total (FY 2025 - 2027)
CPRA	\$24,544,296	\$25,526,068	\$26,547,111	\$76,617,474
осм	\$2,827,134	\$2,827,134	\$2,827,134	\$8,481,402
Office of the Governor - Coastal Activities	\$1,536,185	\$1,536,185	\$1,536,185	\$4,608,555
Office of the Attorney General	\$185,000	\$185,000	\$185,000	\$555,000
Total Operating Costs	\$29,092,615	\$30,074,387	\$31,095,430	\$90,262,431

TABLE 15: COASTAL WETLANDS PLANNING, PROTECTION AND RESTORATION ACT (CWPPRA) PROJECTED EXPENDITURES

Project ID	Project Name	FY 2025	FY 2026	FY 2027	Program Total (FY 2025 - 2027)
ENGINEERING &	DESIGN (P1)				
BA-0257	Grand Bayou Ridge & Marsh Creation Increment 2 <sup>1</sup>	\$231,000	\$0	\$0	\$231,000
BA-0258	Northeast Turtle Bay Marsh Creation Extension	\$184,477	\$25,000	\$0	\$209,477
BA-0268	Northwest Little Lake Marsh Creation <sup>1</sup>	\$100,000	\$0	\$0	\$100,000
BA-0276	Northwest Little Lake Extension	\$200,000	\$200,000	\$58,674	\$458,674
BS-0041	North Delacroix Marsh Creation & Terracing <sup>1</sup>	\$150,000	\$27,000	\$6,000	\$183,000
BS-0046	Yscloskey Marsh Creation <sup>1</sup>	\$2,000,000	\$80,000	\$0	\$2,080,000
BS-0047	South Delacroix Marsh Creation	\$1,147,040	\$1,529,387	\$1,147,040	\$3,823,467
CS-0081	Sabine Refuge Marsh Creation Cycles 6 & 7	\$30,000	\$0	\$0	\$30,000
CS-0088	East Cove Marsh Creation	\$96,000	\$36,000	\$36,000	\$168,000
ME-0031	Freshwater Bayou Marsh Creation	\$6,000	\$6,000	\$0	\$12,000
PO-0173	Fritchie Marsh Creation & Terracing	\$53,500	\$70,000	\$15,000	\$138,500
TE-0156	Bay Raccourci Marsh Creation & Ridge Restoration <sup>1</sup>	\$20,000	\$0	\$0	\$20,000
TE-0166	Bay Raccourci Marsh Creation Increment 2 <sup>1</sup>	\$20,000	\$0	\$0	\$20,000
TE-0171	Port Fourchon Marsh Creation <sup>1</sup>	\$667,202	\$0	\$0	\$667,202
CONSTRUCTION	(P2)				
BA-0206	Northeast Turtle Bay Marsh Creation & Critical Areas Shoreline Protection <sup>1</sup>	\$109,500	\$54,000	\$0	\$163,500
BA-0217	Grand Bayou Ridge & Marsh Creation <sup>1</sup>	\$33,000,000	\$12,730,000	\$6,000	\$45,736,000
BS-0032	Mid Breton Land Bridge Marsh Creation & Terracing	\$28,044,000	\$75,000	\$0	\$28,119,000
BS-0037	East Delacroix Marsh Creation & Terracing <sup>1</sup>	\$26,025,936	\$8,365,353	\$0	\$34,391,289
BS-0038	Breton Landbridge Marsh Creation (West) <sup>1</sup>	\$14,282,074	\$9,101,555	\$0	\$23,383,629
BS-0043	Reggio Marsh Creation & Hydrologic Restoration <sup>1</sup>	\$4,042,000	\$24,000,000	\$0	\$28,042,000
CS-0078	No Name Bayou Marsh Creation & Nourishment <sup>1</sup>	\$23,000,000	\$2,000,000	\$0	\$25,000,000
ME-0020	South Grand Chenier Marsh Creation Project	\$0	\$7,500	\$0	\$7,500
ME-0032	South Grand Chenier Marsh Creation - Baker Tract	\$6,000	\$3,000,000	\$1,350,000	\$4,356,000
PO-0075	LaBranche East Marsh Creation <sup>2</sup>	\$6,777,895	\$0	\$0	\$6,777,895
PO-0179	St. Catherine Island Marsh Creation & Shoreline Protection <sup>1</sup>	\$3,030,000	\$18,534,644	\$0	\$21,564,644
PO-0181	Bayou Cane Marsh Creation <sup>1</sup>	\$17,170,000	\$17,170,000	\$0	\$34,340,000
TE-0117	Island Road Marsh Creation & Nourishment <sup>1</sup>	\$200,000	\$25,000,000	\$2,474,669	\$27,674,669
TE-0134	West Fourchon Marsh Creation <sup>1</sup>	\$18,249,777	\$6,103,259	\$0	\$24,353,036
	Subtotal	\$178,842,401	\$128,114,698	\$5,093,383	\$312,050,482
	Adjustment for Outlying Years <sup>3</sup>	N/A	N/A	\$74,906,617	\$74,906,617
	Total Expenditures	\$178,842,401	\$128,114,698	\$80,000,000	\$386,957,099
	Federal Expenditures (see Note 1)	\$117,672,750	\$95,252,868	\$66,766,927	\$279,692,545
	Trust Fund Expenditures	\$61,169,651	\$32,861,830	\$13,233,073	\$107,264,554

Project is being led by CPRA; projected expenditures include Federal funds; any State expenditures beyond its 15% cost share will be reimbursed by the Federal partner.
 Includes funding previously allocated to PO-0133 (both projects will be constructed under PO-0075).
 Because CWPPRA projects compete for funding annually, CWPPRA expenditures as presented in Table 12 (which include projected expenditures for approved projects only) do not adequately capture likely CWPPRA expenditures in outlying years. The State's estimated CWPPRA expenditures for FY 2026 - FY 2027 are therefore based on prior years' expenditures.

TABLE 16: LOUISIANA WATER RESOURCES DEVELOPMENT ACT (WRDA) PROJECTED EXPENDITURES

Project ID	Project Name	FY 2025	FY 2026	FY 2027	Program Total (FY 2025 - 2027)		
BA-0072	LCA Modification of Davis Pond	\$500,000	\$500,000	\$500,000	\$1,500,000		
LA-0020	Southwest Coastal Louisiana <sup>1</sup>	\$10,000,000	\$5,000,000	\$0	\$15,000,000		
	Total Expenditures	\$10,000,000	\$5,500,000	\$500,000	\$16,500,000		
GOMESA Expe	nditures for Water Resources Development Act (WRDA) (see Table 28)	(\$10,000,000)	(\$5,000,000)	\$0	(\$15,000,000)		
Surplus Expe	nditures for Water Resources Development Act (WRDA) (see Table 19)	\$0	\$0	\$0	\$0		
	Trust Fund Expenditures for WRDA		\$500,000	\$500,000	\$1,500,000		
Project expenditu	1. Project expenditures are funded through Surplus revenues (see Table 19); expenditures in future fiscal years will be covered with accrued credit or Trust Fund dollars.						

### TABLE 17: COMMUNITY DEVELOPMENT BLOCK GRANT (CDBG) PROJECTED EXPENDITURES

Project ID	Project Name	FY 2025	FY 2026	FY 2027	Program Total (FY 2025 - 2027)
LA-0290	Statewide Floodplain Management (Watershed Initiative)	\$2,500,000	\$1,000,000	\$1,000,000	\$4,500,000
	Total Expenditures	\$2,500,000	\$1,000,000	\$1,000,000	\$4,500,000

TABLE 18: STATE-ONLY PROJECT EXPENDITURES (NON-SURPLUS)

Project ID	Project Name	FY 2025	FY 2026	FY 2027	Program Total (FY 2025 - 2027)
CAPITAL OUTLA	Y PROJECTS				
AT-0022	East Grand Lake Upper Region <sup>1</sup>	\$1,500,000	\$125,000	\$125,000	\$1,750,000
AT-0025	Boy Scouts of America Swamp Base Boat Launch <sup>1</sup>	\$975,000	\$0	\$0	\$975,000
AT-0032	Bayou Pigeon Boat Launch <sup>1</sup>	\$2,150,000	\$0	\$0	\$2,150,000
AT-0034	Murphy Lake Depth Restoration <sup>1</sup>	\$500,000	\$2,500,000	\$0	\$3,000,000
BA-0221	Pumping Capacity Improvements Phase 12.3	\$10,000,000	\$0	\$0	\$10,000,000
PO-0062	West Shore Lake Pontchartrain <sup>2</sup>	\$9,000,000	\$0	\$0	\$9,000,000
PO-0192	Union Diversion	\$700,000	\$700,000	\$600,000	\$2,000,000
TE-0064	Morganza to the Gulf <sup>2</sup>	\$9,500,000	\$0	\$0	\$9,500,000
N/A	Dredge Big Bayou Pigeon	\$500,000	\$2,500,000	\$0	\$3,000,000
N/A	Grimmett Canal	\$500,000	\$2,500,000	\$0	\$3,000,000
N/A	Pointe Coupee Water Flow Improvements	\$500,000	\$2,500,000	\$0	\$3,000,000
N/A	Cajun Coast Welcome Center Trail <sup>1</sup>	\$333,000	\$167,000	\$0	\$500,000
N/A	Sandy Cove Boat Launch <sup>1</sup>	\$333,000	\$167,000	\$0	\$500,000
N/A	Atchafalaya Basin Master Plan Revision <sup>1</sup>	\$2,000,000	\$0	\$0	\$2,000,000
PROJECTS WITH	ONE-TIME LEGISLATIVE APPROPRIATION EXPENDITURES				
AT-0029	Hydrologic Study for St. Mary, Iberia, & Vermilion Parishes	\$50,000	\$0	\$0	\$50,000
BA-0254	Plaquemines Parish Drainage Improvements	\$737,758	\$0	\$0	\$737,758
BA-0255	Lockport to Larose Reach B1 (NLLD)	\$0	\$0	\$0	\$0
PO-0203	Amite River Basin Commission	\$2,000,000	\$2,000,000	\$747,050	\$4,747,050
PROJECTS WITH	TRUST FUND EXPENDITURES				
AT-0012	Alexandria to the Gulf Feasibility Study	\$1,000,000	\$1,000,000	\$1,000,000	\$3,000,000
AT-0031	Morganza - Upper Basin Feasibility Study	\$500,000	\$500,000	\$500,000	\$1,500,000
BA-0158	New Orleans to Venice Mitigation - Plaquemines Non-Fed <sup>4</sup>	\$11,680	\$11,680	\$11,680	\$35,040
BA-0224	Lower Lafitte Tidal Protection	\$14,000	\$14,000	\$0	\$28,000
BA-0265	Lafitte Area Flood Risk Feasibility Study	\$500,000	\$500,000	\$500,000	\$1,500,000
BA-0266	Jefferson Parish Nonstructural	\$9,000	\$0	\$0	\$9,000
BS-0033	East Bank Sediment Transport Corridor <sup>3</sup>	\$12,000	\$0	\$0	\$12,000
PO-0057	SELA - Overall <sup>4</sup>	\$12,000	\$12,000	\$12,000	\$36,000
PO-0186	St. Tammany Risk Reduction <sup>4</sup>	\$15,000	\$0	\$0	\$15,000
PO-0201	South Tangipahoa Feasibility Study <sup>4</sup>	\$30,000	\$30,000	\$30,000	\$90,000
TE-0064	Morganza to the Gulf <sup>2</sup>	\$1,010,744	\$0	\$0	\$1,010,744
Not Avail.	Mississippi River Bank Safety Analysis <sup>4</sup>	\$30,000	\$30,000	\$30,000	\$90,000

FY 2025 ANNUAL PLAN

TABLE 18: STATE-ONLY PROJECT EXPENDITURES (NON-SURPLUS) (CONTINUED)

Project ID	Project Name	FY 2025	FY 2026	FY 2027	Program Total (FY 2025 - 2027)					
TRUST FUND EXE	TRUST FUND EXPENDITURES FOR SURPLUS PROJECTS <sup>5</sup>									
BA-0075-2	Rosethorne Tidal Protection	\$24,000	\$24,000	\$0	\$48,000					
BA-0225	Pailet Basin Tidal Protection	\$27,000	\$21,000	\$18,000	\$66,000					
BA-0226	Crown Point Tidal Protection <sup>6</sup>	\$111,000	\$96,000	\$60,000	\$267,000					
BA-0253	Grand Isle Back Levee	\$9,000	\$0	\$0	\$9,000					
BA-0259	Ted Gisclair Lock Structure	\$7,500	\$0	\$0	\$7,500					
BA-0261	MTG Improvements - NLLD	\$18,000	\$0	\$0	\$18,000					
BA-0270	St. Charles Parish Crawford Canal/Sunset Pump Station	\$12,000	\$0	\$0	\$12,000					
CS-0089	GIWW Wild Horse Ridge Shoreline Protection Project	\$54,000	\$54,000	\$0	\$108,000					
ME-0038	Cameron Gulf Shoreline Protection	\$18,000	\$12,000	\$0	\$30,000					
ME-0039	Schooner Bayou Rehabilitation of the Salt Water Barrier Control Structures	\$8,000	\$2,000	\$2,000	\$12,000					
ME-0040	White Lake Shoreline & Levee Stabilization	\$75,000	\$40,000	\$15,000	\$130,000					
LA-0020	Southwest Coastal Louisiana	\$30,368	\$30,368	\$30,368	\$91,104					
PO-0062	West Shore Lake Pontchartrain	\$250,000	\$250,000	\$250,000	\$750,000					
PO-0193	Jefferson Parish Bucktown Living Shoreline Project	\$12,000	\$0	\$0	\$12,000					
PO-0194	LaBranche Shoreline Protection Project	\$42,000	\$22,000	\$0	\$64,000					
PO-0200	Montz Pump Station	\$9,000	\$6,000	\$0	\$15,000					
PO-0205	Fritchie Marsh - Salt Bayou Marsh Creation	\$18,000	\$18,000	\$0	\$36,000					
PO-0206	Amite River Diversion Canal Swamp Restoration - Southside	\$75,000	\$90,000	\$0	\$165,000					
TE-0064	Morganza to the Gulf	\$108,000	\$138,000	\$138,000	\$384,000					
TE-0154	Larose to Golden Meadow Systems Improvement	\$12,000	\$8,000	\$8,000	\$28,000					
TE-0158	Reach L Levee	\$9,000	\$0	\$0	\$9,000					
TE-0174	MTG Improvements - TLCD	\$9,000	\$0	\$0	\$9,000					
TE-0176	West Belle Repair	\$120,000	\$120,000	\$0	\$240,000					
TV-0077	North Vermilion Bay Shoreline Protection	\$13,200	\$3,000	\$0	\$16,200					
TV-0088	East Rainey Marsh Creation	\$100,000	\$45,000	\$0	\$145,000					
TV-0090	Vermilion Parish Ridge Restoration & Shoreline Protection	\$12,000	\$12,000	\$0	\$24,000					
TV-0092	Little Valley Bayou Water Control Structure	\$9,000	\$0	\$0	\$9,000					
TV-0093	George Lancon Flood Protection	\$9,000	\$0	\$0	\$9,000					
TV-0094	Rutton Hill Rd Flood Protection	\$9,000	\$0	\$0	\$9,000					
TV-0095	Stumpy Bayou Flood Protection	\$9,000	\$0	\$0	\$9,000					
TV-0096	Cheniere Au Tigre SP Gap Closure	\$12,000	\$6,000	\$0	\$18,000					
TV-0097	Cheniere Au Tigre Ridge Restoration	\$12,000	\$6,000	\$0	\$18,000					
TV-0100	State Wildlife Refuge Marsh Creation	\$0	\$0	\$77,295	\$77,295					
	Total State Expenditures	\$45,666,250	\$16,260,048	\$4,154,393	\$66,080,691					

Project to be implemented under the Atchafalaya Basin program.
 Project receiving supplemental funding from Surplus funds (see Table 19).
 Project receiving supplemental funding from GOMESA funds (see Table 28).
 Project is currently 100% Federal; projected expenditures are for staff coordination with Federal project team members.
 Represents staff salaries for projects funded for implementation with Surplus dollars.
 Includes E&D operating expense projections for all LAILD Tidal Protection projects.

TABLE 19: SURPLUS PROJECTED EXPENDITURES

Project ID	Project Name	FY 2025	FY 2026	FY 2027	Program Total (FY 2025 - 2027)
2007, 2008, 2009	9 SURPLUS - PROJECT EXPENDITURES				
BA-0045	Caminada Headland Beach & Dune Restoration <sup>1</sup>	\$15,100	\$6,040	\$0	\$21,140
BA-0071	Medium Diversion with Dedicated Dredging at Myrtle Grove <sup>2</sup>	\$2,215,740	\$369,290	\$369,290	\$2,954,320
BA-0075-2	Rosethorne Tidal Protection	\$5,000,000	\$6,500,000	\$0	\$11,500,000
PO-0001	Violet Canal Repairs <sup>3</sup>	\$718,997	\$0	\$0	\$718,997
PO-0063	Lake Pontchartrain & Vicinity	\$11,328,593	\$0	\$0	\$11,328,593
TE-0154	Larose to Golden Meadow System Improvements <sup>4</sup>	\$1,073,502	\$0	\$0	\$1,073,502
TV-0077	North Vermilion Bay Shoreline Protection	\$7,170,000	\$0	\$0	\$7,170,000
N/A	Southeast Louisiana Flood Protection/ LERRDS <sup>5</sup>	\$24,118,575	\$1,145,000	\$1,145,000	\$26,408,575
2007, 2008, 2009	9 SURPLUS - PROGRAMMATIC EXPENDITURES				
LA-0026	Rehabilitation & Repair of State Restoration Projects	\$44,770	\$0	\$0	\$44,770
N/A	Coastal Wetland Planning, Protection & Restoration Act (CWPPRA)	\$173,107	\$0	\$0	\$173,107
N/A	Emergency Reserve	\$1,548,098	\$0	\$0	\$1,548,098
2018, 2019 SURPI	LUS EXPENDITURES				
LA-0028	Restoration Partnerships - Prior-Year Awards	\$30,500	\$0	\$0	\$30,500
PO-0062	West Shore Lake Pontchartrain	\$7,882,580	\$13,265,161	\$10,765,161	\$31,912,902
2020 SURPLUS E	XPENDITURES				
BA-0253	Grand Isle Back Levee	\$1,500,000	\$0	\$0	\$1,500,000
LA-0028	Restoration Partnerships	\$76,535	\$0	\$0	\$76,535
PO-0183	Manchac Landbridge Shoreline Protection <sup>6</sup>	\$1,000,000	\$0	\$0	\$1,000,000
PO-0193	Jefferson Parish Bucktown Living Shoreline Project	\$3,500,000	\$0	\$0	\$3,500,000
PO-0194	LaBranche Shoreline Protection Project	\$800,000	\$0	\$0	\$800,000
TE-0161	North Lafourche Levee Improvements <sup>7</sup>	\$89,567	\$0	\$0	\$89,567
TE-0168	St. Mary Back Lakeside Flood Protection	\$4,800,000	\$4,800,000	\$4,800,000	\$14,400,000
TV-0087	Rodere Canal Water Control Structure	\$2,300,000	\$0	\$0	\$2,300,000
N/A	Atchafalaya Basin Program	\$999,750	\$0	\$0	\$999,750
N/A	Mid-Basin Diversion Land Acquisition	\$2,924,478	\$487,413	\$88,109	\$3,500,000
N/A	Non-structural Risk Reduction	\$1,000,000	\$500,000	\$500,000	\$2,000,000
2021 SURPLUS EX	PENDITURES				
AT-0035	Pointe Coupee Drainage Improvements	\$342,030	\$0	\$0	\$342,030
BA-0221	Pumping Capacity Improvements Phase 1	\$10,000,000	\$0	\$0	\$10,000,000
BA-0225	Pailet Basin Tidal Protection <sup>8</sup>	\$5,520,000	\$11,520,000	\$4,760,000	\$21,800,000
BA-0256	Grand Bayou Ridge Restoration & Canal Backfilling	\$1,500,000	\$8,117,432	\$0	\$9,617,432
BA-0259	Ted Gisclair Lock Structure	\$2,500,000	\$2,500,000	\$0	\$5,000,000
BA-0260	Northwest Little Lake Marsh Creation Increment 2	\$2,800,000	\$0	\$0	\$2,800,000
BA-0263	MTG Eastern Tie-In Levee Improvement <sup>9</sup>	\$5,000,000	\$0	\$0	\$5,000,000
LA-0028	Restoration Partnerships	\$312,475	\$161,850	\$40,471	\$514,796
ME-0038	Cameron Gulf Shoreline Protection Increment 2	\$7,750,000	\$0	\$0	\$7,750,000
PO-0194	LaBranche Shoreline Protection Project	\$12,000,000	\$0	\$0	\$12,000,000
PO-0200	Montz Pump Station	\$8,800,000	\$1,200,000	\$0	\$10,000,000
TE-0064	Morganza to the Gulf <sup>10</sup>	\$1,405,657	\$0	\$0	\$1,405,657

FY 2025 ANNUAL PLAN

TABLE 19: SURPLUS PROJECTED EXPENDITURES (CONTINUED)

TF-0107	Project ID	Project Name	FY 2025	FY 2026	FY 2027	Program Total (FY 2025 - 2027)
TV-0090	TE-0167	MTG Reach E Levee Lift <sup>9</sup>	\$3,800,000	\$0	\$0	\$3,800,000
TV-0092	TV-0088	East Rainey Marsh Creation	\$750,000	\$0	\$0	\$750,000
TV-0093   George Lancon Flood Protection Project*   \$245,000   \$0   \$0   \$243,000   TV-0094   Rutton Rill Road Flood Protection Project*   \$380,000   \$0   \$0   \$380,000   TV-0095   Stumpy Bayou Flood Protection Project*   \$640,000   \$0   \$0   \$3280,000   TV-0096   Chemicro Au Tigro Rivinger Protection Gap Closuru   \$745,000   \$1,505,000   \$0   \$2250,000   TV-0097   Chemicro Au Tigro Rivinger Restoration   \$285,000   \$735,000   \$0   \$1,000,000   Rot Avail.   Amite River Basin Commission   \$1,000,000   \$300,000   \$0   \$1,000,000   Rot Avail.   Amite River Basin Commission   \$1,000,000   \$300,000   \$0   \$1,505,000   Rot Avail.   Amite River Basin Commission   \$1,000,000   \$300,000   \$0   \$1,505,000   Rot Avail.   Activatelaya Basin Program   \$1,000,000   \$300,000   \$0   \$1,500,000   Rot Avail.   Activatelaya Basin Program   \$1,000,000   \$300,000   \$0   \$1,750,000   Rot Avail.   Rot Alexandra River Studies   \$172,561   \$0   \$0   \$172,561   \$0   \$0   \$172,561   \$0   \$0   \$172,561   \$0   \$0   \$172,561   \$0   \$0   \$172,561   \$0   \$0   \$172,561   \$0   \$0   \$172,561   \$0   \$0   \$0   \$0   \$0   \$0   \$0   \$	TV-0090	North Vermilion Bay Shoreline Protection Phase 2	\$0	\$598,000	\$0	\$598,000
TV-0094         Ruton Rill Road Fload Protection Project*         \$280,000         \$0         \$0         \$280,000           TV-0095         Stumpy Bayou Fload Protection Project*         \$640,000         \$0         \$0         \$50         \$640,000           TV-0096         Cheniere Au Tigre Ridge Restoration         \$265,000         \$35,000         \$0         \$22,000           N/O         Cheniere Au Tigre Ridge Restoration         \$265,000         \$350,000         \$0         \$1,000,000           N/A         Abrile River Basin Commission         \$1,000,000         \$500,000         \$0         \$1,500,000           N/A         Abrile River Basin Commission         \$1,000,000         \$500,000         \$0         \$1,500,000           N/A         Abrile River Basin Commission         \$1,000,000         \$500,000         \$0         \$1,500,000           N/A         Abrile River Basin Commission         \$1,000,000         \$50         \$1,500,000           N/A         Abrile River Basin Commission         \$1,000,000         \$0         \$1,500,000           N/A         Abrile River Basin Commission         \$1,000,000         \$0         \$1,500,000           Ba-0226         Crown Point Tidal Protection         \$7,000,000         \$0         \$1,500,000           Ba-02	TV-0092	Little Valley Bayou Flood Protection Project <sup>9</sup>	\$455,000	\$0	\$0	\$455,000
TV-0095   Sumpy Bayou Flood Protection Project*   \$640,000   \$10,000,000   \$0   \$2,250,000   \$10,000,000   \$10,0	TV-0093	George Lancon Flood Protection Project <sup>9</sup>	\$245,000	\$0	\$0	\$245,000
TV-0096   Cheniere Au Tigre Shoreline Protection Gap Closure	TV-0094	Rutton Rill Road Flood Protection Project <sup>9</sup>	\$280,000	\$0	\$0	\$280,000
TV-0097	TV-0095	Stumpy Bayou Flood Protection Project <sup>9</sup>	\$640,000	\$0	\$0	\$640,000
Not Avail	TV-0096	Cheniere Au Tigre Shoreline Protection Gap Closure	\$745,000	\$1,505,000	\$0	\$2,250,000
N/A         Atchafalaya Basin Program         \$1,000,000         \$500,000         \$0         \$1,500,000           N/A         LSU Center for River Studies         \$172,561         \$0         \$0         \$172,561           2022 SURPLUS EXPENDITURES         BA-0226         Crown Point Tidal Protection         \$1,000,000         \$110,000,000         \$0         \$186,000,000           BA-0256         Crown Point Tidal Protection         \$800,000         \$0         \$0         \$800,000           BA-0256         Grand Bayou Ridge Restoration & Canal Backfilling         \$2,500,000         \$0         \$0         \$2,500,000           BA-0260         Northwest Little Lake Marsh Creation Increment 2         \$2,237,778         \$0         \$7,598,000         \$9,835,778           BA-0261         MTG Improvements - NLLD**         \$1,250,000         \$5,000,000         \$0         \$30         \$8,000,000           BA-0271         Sugar Ridge Pump Station         \$6,000,000         \$0         \$0         \$6,000,000           BA-0273         Section A East Interim Levee Improvements*         \$1,800,000         \$1,800,000         \$0         \$3,600,000           BE-0038         Breton Landbridge Marsh Creation (West)         \$4,500,000         \$2,000,000         \$0         \$30         \$2,000,000	TV-0097	Cheniere Au Tigre Ridge Restoration	\$265,000	\$735,000	\$0	\$1,000,000
N/A	Not Avail.	Amite River Basin Commission	\$1,000,000	\$300,000	\$0	\$1,300,000
BA-0226   Crown Point Tidal Protection   \$7,000,000   \$11,000,000   \$0   \$18,000,000	N/A	Atchafalaya Basin Program	\$1,000,000	\$500,000	\$0	\$1,500,000
BA-0226   Crown Point Tidal Protection	N/A	LSU Center for River Studies	\$172,561	\$0	\$0	\$172,561
BA-0250   Section F Berm Improvement (SLLD)   \$800,000   \$0   \$0   \$0   \$2,500,000	2022 SURPLUS E	XPENDITURES				
BA-0256         Grand Bayou Ridge Restoration & Canal Backfilling         \$2,500,000         \$0         \$0         \$2,500,000           BA-0260         Northwest Little Lake Marsh Creation Increment 2         \$2,237,778         \$0         \$7,598,000         \$9,835,778           BA-0261         MTG Improvements - NLLD**         \$1,250,000         \$5,000,000         \$1,750,000         \$8,000,000           BA-0270         St. Charles Parish Crawford Canal/Sunset Pump Station         \$6,000,000         \$0         \$0         \$6,000,000           BA-0271         Sugar Ridge Pump Station         \$5,000,000         \$0         \$0         \$5,000,000           BA-0273         Section A East Interim Levee Improvements**         \$1,800,000         \$1,800,000         \$0         \$5,000,000           BS-0038         Breton Landbridge Marsh Creation (West)         \$4,500,000         \$2,500,000         \$0         \$7,000,000           LA-0028         Restoration Partnerships         \$200,000         \$600,000         \$0         \$2,000,000           ME-0035         Rockefeller Refuge Shoreline Protection**         \$2,000,000         \$0         \$0         \$6,000,000           ME-0039         Schooner Bayou Rehabilitation of the Salt Water Barrier Control Structures         \$200,000         \$0         \$30         \$1,000,000	BA-0226	Crown Point Tidal Protection	\$7,000,000	\$11,000,000	\$0	\$18,000,000
BA-0260         Northwest Little Lake Marsh Creation Increment 2         \$2,237,778         \$0         \$7,598,000         \$9,835,778           BA-0261         MTG Improvements - NLLD <sup>TI</sup> \$1,250,000         \$5,000,000         \$1,750,000         \$8,000,000           BA-0270         St. Charles Parish Crawford Canal/Sunset Pump Station         \$6,000,000         \$0         \$0         \$6,000,000           BA-0271         Sugar Ridge Pump Station         \$5,000,000         \$0         \$0         \$5,000,000           BA-0273         Section A East Interim Level Improvements*         \$1,800,000         \$1,800,000         \$0         \$7,000,000           BS-0038         Breton Landbridge Marsh Creation (West)         \$4,500,000         \$2,500,000         \$0         \$7,000,000           LA-0028         Restoration Partnerships         \$200,000         \$0         \$0         \$2,000,000           ME-0355         Rockfedler Refuge Shoreline Protection**         \$2,000,000         \$0         \$0         \$0         \$6,000,000           ME-0039         Schooner Bayou Rehabilitation of the Salt Water Barrier Control Structures         \$200,000         \$0         \$0         \$1,000,000           ME-0040         White Lake Shoreline & Levee Stabilization         \$1,250,000         \$0         \$0         \$1,000,000     <	BA-0250	Section F Berm Improvement (SLLD)	\$800,000	\$0	\$0	\$800,000
BA-0261         MTG Improvements - NLLD®         \$1,250,000         \$5,000,000         \$1,750,000         \$8,000,000           BA-0270         St. Charles Parish Crawford Canal/Sunset Pump Station         \$6,000,000         \$0         \$0         \$6,000,000           BA-0271         Sugar Ridge Pump Station         \$5,000,000         \$0         \$0         \$5,000,000           BA-0273         Section A East Interim Levee Improvements®         \$1,800,000         \$1,800,000         \$0         \$3,600,000           BS-038         Breton Landbridge Marsh Creation (West)         \$4,500,000         \$2,500,000         \$0         \$7,000,000           LA-0028         Restoration Partnerships         \$200,000         \$600,000         \$200,000         \$1,000,000           ME-0038         Rockefeller Refuge Shoreline Protection Increment 2         \$6,000,000         \$0         \$0         \$2,000,000           ME-0039         Schooner Bayou Rehabilitation of the Salt Water Barrier Control Structures         \$200,000         \$800,000         \$0         \$1,000,000           ME-0040         White Lake Shoreline & Levee Stabilization         \$12,500,000         \$0         \$0         \$1,000,000           PO-0194         LaBranche Shoreline Protection Project         \$5,700,000         \$0         \$0         \$13,000,000 <t< td=""><td>BA-0256</td><td>Grand Bayou Ridge Restoration &amp; Canal Backfilling</td><td>\$2,500,000</td><td>\$0</td><td>\$0</td><td>\$2,500,000</td></t<>	BA-0256	Grand Bayou Ridge Restoration & Canal Backfilling	\$2,500,000	\$0	\$0	\$2,500,000
BA-0270         St. Charles Parish Crawford Canal/Sunset Pump Station         \$6,000,000         \$0         \$6,000,000           BA-0271         Sugar Ridge Pump Station         \$5,000,000         \$0         \$0         \$5,000,000           BA-0273         Section A East Interim Levee Improvements®         \$1,800,000         \$1,800,000         \$0         \$3,600,000           BS-0038         Breton Landbridge Marsh Creation (West)         \$4,500,000         \$2,500,000         \$0         \$7,000,000           LA-0028         Restoration Partnerships         \$200,000         \$600,000         \$200,000         \$1,000,000           ME-035         Rockefeller Refuge Shoreline Protection Increment 2         \$6,000,000         \$0         \$0         \$2,000,000           ME-038         Cameron Gulf Shoreline Protection Increment 2         \$6,000,000         \$0         \$0         \$6,000,000           ME-039         Schooner Bayou Rehabilitation of the Salt Water Barrier Control Structures         \$200,000         \$0         \$100,000           ME-040         White Lake Shoreline Protection Increment 2         \$6,000,000         \$750,000         \$0         \$1,000,000           ME-040         White Lake Shoreline Protection Froject         \$5,700,000         \$0         \$1,000,000         \$0         \$13,000,000         \$0	BA-0260	Northwest Little Lake Marsh Creation Increment 2	\$2,237,778	\$0	\$7,598,000	\$9,835,778
BA-0271         Sugar Ridge Pump Station         \$5,000,000         \$0         \$5,000,000           BA-0273         Section A East Interim Levee Improvements®         \$1,800,000         \$1,800,000         \$0         \$3,600,000           BS-0038         Breton Landbridge Marsh Creation (West)         \$4,500,000         \$2,500,000         \$0         \$7,000,000           LA-0028         Restoration Partnerships         \$200,000         \$600,000         \$200,000         \$1,000,000           ME-0355         Rockefeller Retruge Shoreline Protection Increment 2         \$6,000,000         \$0         \$0         \$2,000,000           ME-038         Cameron Gulf Shoreline Protection Increment 2         \$6,000,000         \$0         \$0         \$6,000,000           ME-039         Schooner Bayou Rehabilitation of the Salt Water Barrier Control Structures         \$200,000         \$0         \$1,000,000           ME-040         White Lake Shoreline & Levee Stabilization         \$1,250,000         \$750,000         \$0         \$2,000,000           PO-062         West Shore Lake Pontchartrain (Construction/Mitigation)         \$13,000,000         \$0         \$5,700,000           PO-0194         Labranche Shoreline Protection Project         \$5,700,000         \$0         \$0         \$5,700,000           PO-0195         Chandeleur Islan	BA-0261	MTG Improvements - NLLD <sup>11</sup>	\$1,250,000	\$5,000,000	\$1,750,000	\$8,000,000
BA-0273         Section A East Interim Levee Improvements <sup>9</sup> \$1,800,000         \$1,800,000         \$0         \$3,600,000           B5-038         Breton Landbridge Marsh Creation (West)         \$4,500,000         \$2,500,000         \$0         \$7,000,000           LA-0028         Restoration Partnerships         \$200,000         \$600,000         \$200,000         \$1,000,000           ME-035         Rockefeller Refuge Shoreline Protection Increment 2         \$6,000,000         \$0         \$0         \$2,000,000           ME-038         Cameron Gulf Shoreline Protection Increment 2         \$6,000,000         \$0         \$0         \$6,000,000           ME-039         Schooner Bayou Rehabilitation of the Salt Water Barrier Control Structures         \$200,000         \$800,000         \$0         \$1,000,000           ME-040         White Lake Shoreline & Levee Stabilization         \$1,250,000         \$750,000         \$0         \$2,000,000           PO-0194         LaBranche Shoreline Protection Project         \$5,700,000         \$0         \$0         \$3,300,000           PO-0199         Chandeleur Islands Restoration         \$0         \$2,680,000         \$0         \$2,680,000           PO-0205         Fritchie Marsh - Salt Bayou Marsh Creation         \$400,000         \$0         \$0         \$3,000,000 <t< td=""><td>BA-0270</td><td>St. Charles Parish Crawford Canal/Sunset Pump Station</td><td>\$6,000,000</td><td>\$0</td><td>\$0</td><td>\$6,000,000</td></t<>	BA-0270	St. Charles Parish Crawford Canal/Sunset Pump Station	\$6,000,000	\$0	\$0	\$6,000,000
BS-0038         Breton Landbridge Marsh Creation (West)         \$4,500,000         \$2,500,000         \$0         \$7,000,00           LA-0028         Restoration Partnerships         \$200,000         \$600,000         \$200,000         \$1,000,000           ME-0035         Rockefeller Refuge Shoreline Protection Increment 2         \$2,000,000         \$0         \$0         \$2,000,000           ME-0038         Cameron Gulf Shoreline Protection Increment 2         \$6,000,000         \$0         \$0         \$6,000,000           ME-0039         Schooner Bayou Rehabilitation of the Salt Water Barrier Control Structures         \$200,000         \$800,000         \$0         \$1,000,000           ME-0400         White Lake Shoreline & Levee Stabilization         \$1,250,000         \$750,000         \$0         \$2,000,000           PO-0406         West Shore Lake Pontchartrain (Construction/Mitigation)         \$13,000,000         \$0         \$0         \$5,700,000           PO-0194         LaBranche Shoreline Protection Project         \$5,700,000         \$0         \$0         \$5,700,000           PO-0199         Chandeleur Islands Restoration         \$0         \$2,680,000         \$0         \$2,680,000           PO-0205         Fritchie Marsh - Salt Bayou Marsh Creation         \$400,000         \$0         \$0         \$3,000,000 <td>BA-0271</td> <td>Sugar Ridge Pump Station</td> <td>\$5,000,000</td> <td>\$0</td> <td>\$0</td> <td>\$5,000,000</td>	BA-0271	Sugar Ridge Pump Station	\$5,000,000	\$0	\$0	\$5,000,000
LA-0028         Restoration Partnerships         \$200,000         \$600,000         \$200,000           ME-035         Rockefeller Refuge Shoreline Protection¹²         \$2,000,000         \$0         \$0         \$2,000,000           ME-038         Cameron Gulf Shoreline Protection Increment 2         \$6,000,000         \$0         \$0         \$6,000,000           ME-039         Schooner Bayou Rehabilitation of the Salt Water Barrier Control Structures         \$200,000         \$800,000         \$0         \$1,000,000           ME-040         White Lake Shoreline & Levee Stabilization         \$1,250,000         \$750,000         \$0         \$2,000,000           PO-062         West Shore Lake Pontchartrain (Construction/Mitigation)         \$13,000,000         \$0         \$0         \$13,000,000           PO-0194         LaBranche Shoreline Protection Project         \$5,700,000         \$0         \$0         \$5,700,000           PO-0199         Chandeleur Islands Restoration         \$0         \$2,680,000         \$0         \$2,680,000           PO-0205         Fritchie Marsh - Salt Bayou Marsh Creation         \$400,000         \$0         \$3,000,000           TE-0113         HNC Lock Complex (Phase 3)         \$6,000,000         \$0         \$0         \$8,000,000           TE-0154         Larose to Golden Meadow System Imp	BA-0273	Section A East Interim Levee Improvements <sup>9</sup>	\$1,800,000	\$1,800,000	\$0	\$3,600,000
ME-035         Rockefeller Refuge Shoreline Protection <sup>12</sup> \$2,000,000         \$0         \$0         \$2,000,000           ME-038         Cameron Gulf Shoreline Protection Increment 2         \$6,000,000         \$0         \$0         \$6,000,000           ME-039         Schooner Bayou Rehabilitation of the Salt Water Barrier Control Structures         \$200,000         \$800,000         \$0         \$1,000,000           ME-040         White Lake Shoreline & Levee Stabilization         \$1,250,000         \$750,000         \$0         \$2,000,000           PO-062         West Shore Lake Pontchartrain (Construction/Mitigation)         \$13,000,000         \$0         \$0         \$13,000,000           PO-0194         LaBranche Shoreline Protection Project         \$5,700,000         \$0         \$0         \$5,700,000           PO-0199         Chandeleur Islands Restoration         \$0         \$2,680,000         \$0         \$2,680,000           PO-0205         Fritchie Marsh - Salt Bayou Marsh Creation         \$400,000         \$0         \$0         \$400,000           PO-0206         Amite River Diversion Canal Swamp Restoration - Southside         \$1,500,000         \$0         \$3,000,000           TE-0113         HNC Lock Complex (Phase 3)         \$6,000,000         \$0         \$0         \$82,1470           TE-0154 <td>BS-0038</td> <td>Breton Landbridge Marsh Creation (West)</td> <td>\$4,500,000</td> <td>\$2,500,000</td> <td>\$0</td> <td>\$7,000,000</td>	BS-0038	Breton Landbridge Marsh Creation (West)	\$4,500,000	\$2,500,000	\$0	\$7,000,000
ME-0038         Cameron Gulf Shoreline Protection Increment 2         \$6,000,000         \$0         \$0         \$6,000,000           ME-0039         Schooner Bayou Rehabilitation of the Salt Water Barrier Control Structures         \$200,000         \$800,000         \$0         \$1,000,000           ME-0040         White Lake Shoreline & Levee Stabilization         \$1,250,000         \$750,000         \$0         \$2,000,000           PO-0062         West Shore Lake Pontchartrain (Construction/Mitigation)         \$13,000,000         \$0         \$0         \$13,000,000           PO-0194         LaBranche Shoreline Protection Project         \$5,700,000         \$0         \$0         \$5,700,000           PO-0199         Chandeleur Islands Restoration         \$0         \$2,680,000         \$0         \$2,680,000           PO-0205         Fritchie Marsh - Salt Bayou Marsh Creation         \$400,000         \$0         \$0         \$400,000           PO-0206         Amite River Diversion Canal Swamp Restoration - Southside         \$1,500,000         \$0         \$3,000,000           TE-0113         HNC Lock Complex (Phase 3)         \$6,000,000         \$0         \$0         \$82,470           TE-0154         Larose to Golden Meadow System Improvements - TLCDI3         \$5,000,000         \$0         \$0         \$5,000,000           <	LA-0028	Restoration Partnerships	\$200,000	\$600,000	\$200,000	\$1,000,000
ME-0039         Schooner Bayou Rehabilitation of the Salt Water Barrier Control Structures         \$200,000         \$800,000         \$0         \$1,000,000           ME-0040         White Lake Shoreline & Levee Stabilization         \$1,250,000         \$750,000         \$0         \$2,000,000           PO-0062         West Shore Lake Pontchartrain (Construction/Mitigation)         \$13,000,000         \$0         \$0         \$13,000,000           PO-0194         LaBranche Shoreline Protection Project         \$5,700,000         \$0         \$0         \$5,700,000           PO-0199         Chandeleur Islands Restoration         \$0         \$2,680,000         \$0         \$2,680,000           PO-0205         Fritchie Marsh - Salt Bayou Marsh Creation         \$400,000         \$0         \$0         \$400,000           PO-0206         Amite River Diversion Canal Swamp Restoration - Southside         \$1,500,000         \$0         \$3,000,000           TE-0113         HNC Lock Complex (Phase 3)         \$6,000,000         \$0         \$0         \$6,000,000           TE-0154         Larose to Golden Meadow System Improvements <sup>4</sup> \$821,470         \$0         \$0         \$82,000,000           TE-0174         MTG Levee Improvements - TLCDI <sup>3</sup> \$5,000,000         \$0         \$0         \$5,000,000           TV-0090	ME-0035	Rockefeller Refuge Shoreline Protection <sup>12</sup>	\$2,000,000	\$0	\$0	\$2,000,000
ME-009         Structures         \$200,000         \$800,000         \$1,000,000           ME-0040         White Lake Shoreline & Levee Stabilization         \$1,250,000         \$750,000         \$0         \$2,000,000           PO-0062         West Shore Lake Pontchartrain (Construction/Mitigation)         \$13,000,000         \$0         \$0         \$13,000,000           PO-0194         LaBranche Shoreline Protection Project         \$5,700,000         \$0         \$0         \$5,700,000           PO-0199         Chandeleur Islands Restoration         \$0         \$2,680,000         \$0         \$2,680,000           PO-0205         Fritchie Marsh - Salt Bayou Marsh Creation         \$400,000         \$0         \$0         \$400,000           PO-0206         Amite River Diversion Canal Swamp Restoration - Southside         \$1,500,000         \$1,500,000         \$0         \$3,000,000           TE-0113         HNC Lock Complex (Phase 3)         \$6,000,000         \$0         \$0         \$821,470           TE-0154         Larose to Golden Meadow System Improvements <sup>4</sup> \$821,470         \$0         \$0         \$821,470           TE-0174         MTG Levee Improvements - TLCD <sup>13</sup> \$5,000,000         \$0         \$0         \$5,000,000           TV-0090         Vermilion Parish Ridge Restoration & Shoreline Pro	ME-0038	Cameron Gulf Shoreline Protection Increment 2	\$6,000,000	\$0	\$0	\$6,000,000
PO-0062         West Shore Lake Pontchartrain (Construction/Mitigation)         \$13,000,000         \$0         \$13,000,000           PO-0194         LaBranche Shoreline Protection Project         \$5,700,000         \$0         \$0         \$5,700,000           PO-0199         Chandeleur Islands Restoration         \$0         \$2,680,000         \$0         \$2,680,000           PO-0205         Fritchie Marsh - Salt Bayou Marsh Creation         \$400,000         \$0         \$0         \$400,000           PO-0206         Amite River Diversion Canal Swamp Restoration - Southside         \$1,500,000         \$1,500,000         \$0         \$3,000,000           TE-0113         HNC Lock Complex (Phase 3)         \$6,000,000         \$0         \$0         \$6,000,000           TE-0154         Larose to Golden Meadow System Improvements <sup>4</sup> \$821,470         \$0         \$0         \$821,470           TE-0174         MTG Levee Improvements - TLCD <sup>13</sup> \$5,000,000         \$0         \$0         \$5,000,000           TV-0090         Vermilion Parish Ridge Restoration & Shoreline Protection         \$500,000         \$0         \$0         \$500,000           TV-0100         State Wildlife Refuge Marsh Creation         \$750,000         \$0         \$0         \$300,000           N/A         Atchafalaya Basin Program <td>ME-0039</td> <td></td> <td>\$200,000</td> <td>\$800,000</td> <td>\$0</td> <td>\$1,000,000</td>	ME-0039		\$200,000	\$800,000	\$0	\$1,000,000
PO-0194         LaBranche Shoreline Protection Project         \$5,700,000         \$0         \$5,700,000           PO-0199         Chandeleur Islands Restoration         \$0         \$2,680,000         \$0         \$2,680,000           PO-0205         Fritchie Marsh - Salt Bayou Marsh Creation         \$400,000         \$0         \$0         \$400,000           PO-0206         Amite River Diversion Canal Swamp Restoration - Southside         \$1,500,000         \$1,500,000         \$0         \$3,000,000           TE-0113         HNC Lock Complex (Phase 3)         \$6,000,000         \$0         \$0         \$6,000,000           TE-0154         Larose to Golden Meadow System Improvements <sup>4</sup> \$821,470         \$0         \$0         \$821,470           TE-0174         MTG Levee Improvements - TLCD <sup>13</sup> \$5,000,000         \$0         \$0         \$5,000,000           TV-0196         West Belle Headland Repairs         \$14,000,000         \$0         \$0         \$14,000,000           TV-0090         Vermillion Parish Ridge Restoration & Shoreline Protection         \$500,000         \$0         \$0         \$750,000           N/A         Atchafalaya Basin Program         \$300,000         \$0         \$0         \$300,000           N/A         Off-Bottom Oyster Initiative         \$1,000,000	ME-0040	White Lake Shoreline & Levee Stabilization	\$1,250,000	\$750,000	\$0	\$2,000,000
PO-0199         Chandeleur Islands Restoration         \$0         \$2,680,000         \$0         \$2,680,000           PO-0205         Fritchie Marsh - Salt Bayou Marsh Creation         \$400,000         \$0         \$0         \$400,000           PO-0206         Amite River Diversion Canal Swamp Restoration - Southside         \$1,500,000         \$1,500,000         \$0         \$3,000,000           TE-0113         HNC Lock Complex (Phase 3)         \$6,000,000         \$0         \$0         \$6,000,000           TE-0154         Larose to Golden Meadow System Improvements <sup>4</sup> \$821,470         \$0         \$0         \$821,470           TE-0174         MTG Levee Improvements - TLCD <sup>13</sup> \$5,000,000         \$0         \$0         \$5,000,000           TE-0176         West Belle Headland Repairs         \$14,000,000         \$0         \$0         \$14,000,000           TV-0090         Vermillion Parish Ridge Restoration & Shoreline Protection         \$500,000         \$0         \$0         \$500,000           TV-0100         State Wildlife Refuge Marsh Creation         \$750,000         \$0         \$0         \$300,000           N/A         Atchafalaya Basin Program         \$300,000         \$0         \$0         \$1,000,000           N/A         Off-Bottom Oyster Initiative         \$1,000,0	PO-0062	West Shore Lake Pontchartrain (Construction/Mitigation)	\$13,000,000	\$0	\$0	\$13,000,000
PO-0205         Fritchie Marsh - Salt Bayou Marsh Creation         \$400,000         \$0         \$0         \$400,000           PO-0206         Amite River Diversion Canal Swamp Restoration - Southside         \$1,500,000         \$1,500,000         \$0         \$3,000,000           TE-0113         HNC Lock Complex (Phase 3)         \$6,000,000         \$0         \$0         \$6,000,000           TE-0154         Larose to Golden Meadow System Improvements <sup>4</sup> \$821,470         \$0         \$0         \$821,470           TE-0174         MTG Levee Improvements - TLCD <sup>13</sup> \$5,000,000         \$0         \$0         \$5,000,000           TE-0176         West Belle Headland Repairs         \$14,000,000         \$0         \$0         \$14,000,000           TV-0090         Vermilion Parish Ridge Restoration & Shoreline Protection         \$500,000         \$0         \$0         \$500,000           TV-0100         State Wildlife Refuge Marsh Creation         \$750,000         \$0         \$0         \$750,000           N/A         Atchafalaya Basin Program         \$300,000         \$0         \$0         \$300,000           N/A         Off-Bottom Oyster Initiative         \$1,000,000         \$0         \$0         \$1,000,000	PO-0194	LaBranche Shoreline Protection Project	\$5,700,000	\$0	\$0	\$5,700,000
PO-0206         Amite River Diversion Canal Swamp Restoration - Southside         \$1,500,000         \$1,500,000         \$0         \$3,000,000           TE-0113         HNC Lock Complex (Phase 3)         \$6,000,000         \$0         \$0         \$6,000,000           TE-0154         Larose to Golden Meadow System Improvements <sup>4</sup> \$821,470         \$0         \$0         \$821,470           TE-0174         MTG Levee Improvements - TLCD <sup>13</sup> \$5,000,000         \$0         \$0         \$5,000,000           TE-0176         West Belle Headland Repairs         \$14,000,000         \$0         \$0         \$14,000,000           TV-0090         Vermilion Parish Ridge Restoration & Shoreline Protection         \$500,000         \$0         \$0         \$500,000           TV-0100         State Wildlife Refuge Marsh Creation         \$750,000         \$0         \$0         \$750,000           N/A         Atchafalaya Basin Program         \$300,000         \$0         \$0         \$300,000           N/A         Off-Bottom Oyster Initiative         \$1,000,000         \$0         \$0         \$1,000,000	PO-0199	Chandeleur Islands Restoration	\$0	\$2,680,000	\$0	\$2,680,000
TE-0113         HNC Lock Complex (Phase 3)         \$6,000,000         \$0         \$0         \$6,000,000           TE-0154         Larose to Golden Meadow System Improvements <sup>4</sup> \$821,470         \$0         \$0         \$821,470           TE-0174         MTG Levee Improvements - TLCD <sup>13</sup> \$5,000,000         \$0         \$0         \$5,000,000           TE-0176         West Belle Headland Repairs         \$14,000,000         \$0         \$0         \$14,000,000           TV-0090         Vermilion Parish Ridge Restoration & Shoreline Protection         \$500,000         \$0         \$0         \$500,000           TV-0100         State Wildlife Refuge Marsh Creation         \$750,000         \$0         \$0         \$750,000           N/A         Atchafalaya Basin Program         \$300,000         \$0         \$0         \$300,000           N/A         Off-Bottom Oyster Initiative         \$1,000,000         \$0         \$0         \$1,000,000	PO-0205	Fritchie Marsh - Salt Bayou Marsh Creation	\$400,000	\$0	\$0	\$400,000
TE-0154         Larose to Golden Meadow System Improvements <sup>4</sup> \$821,470         \$0         \$0         \$821,470           TE-0174         MTG Levee Improvements - TLCD <sup>13</sup> \$5,000,000         \$0         \$0         \$5,000,000           TE-0176         West Belle Headland Repairs         \$14,000,000         \$0         \$0         \$14,000,000           TV-0090         Vermilion Parish Ridge Restoration & Shoreline Protection         \$500,000         \$0         \$0         \$500,000           TV-0100         State Wildlife Refuge Marsh Creation         \$750,000         \$0         \$0         \$750,000           N/A         Atchafalaya Basin Program         \$300,000         \$0         \$0         \$300,000           N/A         Off-Bottom Oyster Initiative         \$1,000,000         \$0         \$0         \$1,000,000	PO-0206	Amite River Diversion Canal Swamp Restoration - Southside	\$1,500,000	\$1,500,000	\$0	\$3,000,000
TE-0174         MTG Levee Improvements - TLCD <sup>13</sup> \$5,000,000         \$0         \$0         \$5,000,000           TE-0176         West Belle Headland Repairs         \$14,000,000         \$0         \$0         \$14,000,000           TV-0090         Vermilion Parish Ridge Restoration & Shoreline Protection         \$500,000         \$0         \$0         \$500,000           TV-0100         State Wildlife Refuge Marsh Creation         \$750,000         \$0         \$0         \$750,000           N/A         Atchafalaya Basin Program         \$300,000         \$0         \$0         \$300,000           N/A         Off-Bottom Oyster Initiative         \$1,000,000         \$0         \$0         \$1,000,000	TE-0113	HNC Lock Complex (Phase 3)	\$6,000,000	\$0	\$0	\$6,000,000
TE-0176         West Belle Headland Repairs         \$14,000,000         \$0         \$0         \$14,000,000           TV-0090         Vermilion Parish Ridge Restoration & Shoreline Protection         \$500,000         \$0         \$0         \$500,000           TV-0100         State Wildlife Refuge Marsh Creation         \$750,000         \$0         \$0         \$750,000           N/A         Atchafalaya Basin Program         \$300,000         \$0         \$0         \$300,000           N/A         Off-Bottom Oyster Initiative         \$1,000,000         \$0         \$0         \$1,000,000	TE-0154	Larose to Golden Meadow System Improvements <sup>4</sup>	\$821,470	\$0	\$0	\$821,470
TV-0090         Vermilion Parish Ridge Restoration & Shoreline Protection         \$500,000         \$0         \$0         \$500,000           TV-0100         State Wildlife Refuge Marsh Creation         \$750,000         \$0         \$0         \$750,000           N/A         Atchafalaya Basin Program         \$300,000         \$0         \$0         \$300,000           N/A         Off-Bottom Oyster Initiative         \$1,000,000         \$0         \$0         \$1,000,000	TE-0174	MTG Levee Improvements - TLCD <sup>13</sup>	\$5,000,000	\$0	\$0	\$5,000,000
TV-0100         State Wildlife Refuge Marsh Creation         \$750,000         \$0         \$0         \$750,000           N/A         Atchafalaya Basin Program         \$300,000         \$0         \$0         \$300,000           N/A         Off-Bottom Oyster Initiative         \$1,000,000         \$0         \$0         \$1,000,000	TE-0176	West Belle Headland Repairs	\$14,000,000	\$0	\$0	\$14,000,000
N/A         Atchafalaya Basin Program         \$300,000         \$0         \$300,000           N/A         Off-Bottom Oyster Initiative         \$1,000,000         \$0         \$0         \$1,000,000	TV-0090	Vermilion Parish Ridge Restoration & Shoreline Protection	\$500,000	\$0	\$0	\$500,000
N/A         Off-Bottom Oyster Initiative         \$1,000,000         \$0         \$1,000,000	TV-0100	State Wildlife Refuge Marsh Creation	\$750,000	\$0	\$0	\$750,000
	N/A	Atchafalaya Basin Program	\$300,000	\$0	\$0	\$300,000
N/A Parish Matching Program \$1,000,000 \$1,000,000 \$3,000,000	N/A	Off-Bottom Oyster Initiative	\$1,000,000	\$0	\$0	\$1,000,000
	N/A	Parish Matching Program	\$1,000,000	\$1,000,000	\$1,000,000	\$3,000,000

#### TABLE 19: SURPLUS PROJECTED EXPENDITURES (CONTINUED)

Project ID	Project Name	FY 2025	FY 2026	FY 2027	Program Total (FY 2025 - 2027)
	Total Expenditures	\$238,301,863	\$81,840,186	\$33,016,031	\$353,158,080

- Surplus funds include post-construction monitoring expenditures (see Table 22).
  Includes funding for Mid-Barataria Sediment Diversion (BA-0153).
  Funding to be utilized for implementation of additional project(s) (TBD).
  Expenditures will be used to fund additional improvements within the Larose to Golden Meadow alignment.
  Includes funds that may be used for West Bank and Vicinity (BA-0066), SELA (PO-0057), Previously Authorized Mitigation- WBV (BA-0154), New Orleans to Venice (BA-0067), New

- Orleans to Venice Mitigation- Plaquemines Non-Fed (BA-0158), and/or New Orleans to Venice Mitigation- Fed (BA-0159).

  6. Project partially funded with RESTORE funding (see Table 27).

  7. Funding to be used for implementation of MTG Levee Improvements NLLD (BA-0261).

  8. Funding way also be used for implementation of Pailet Basin Tidal Protection (BA-0225), Crown Point Basin Tidal Protection (BA-0226), or other segments of the Lower Lafitte Tidal Protection system.
- Project partially funded with GOMESA funding (see Table 28).

- 9. Project partially funded with GomesA furtifully (See Table 29).

  10. Funding may also be used for implementation of Reach L Levee (TE-0158).

  11. Funding may also be used for implementation of Industrial Park Improvements (BA-0275).

  12. Funding originally allocated to GIWW Wild Horse Ridge Shoreline Protection (CS-0089); FY25 expenditures are for post-construction closeout costs.

  13. Funding may also be used for implementation of MTG Reach E Levee Lift (TE-0167).

TABLE 20: CWPPRA MONITORING PROJECTED EXPENDITURES

Project ID	Project Name	FY 2025	FY 2026	FY 2027	Program Total (FY 2025 - 2027)
BA-0020	Jonathan Davis Wetland Protection	\$3,020	\$3,020	\$3,020	\$9,060
BA-0027-C	Barataria Landbridge Shoreline Protection (Phase 3)	\$6,040	\$3,020	\$1,510	\$10,570
BA-0034-2	Hydrologic Restoration & Vegetative Planting in the Des Allemands Swamp	\$91,120	\$65,100	\$100,100	\$256,320
BA-0035	Chaland Pass to Grand Bayou	\$20,610	\$13,590	\$4,530	\$38,730
BA-0036	Dedicated Dredging on the Barataria Basin Landbridge	\$34,089	\$13,590	\$4,530	\$52,209
BA-0037	Little Lake Shoreline Protection/Dedicated Dredging Near Round Lake	\$12,080	\$6,040	\$6,040	\$24,160
BA-0038	Barataria Barrier Island Complex Project: Pelican Island & Pass La Mer to Chaland Pass Restoration	\$24,610	\$13,590	\$4,530	\$42,730
BA-0039	Mississippi River Sediment Delivery (Bayou Dupont)	\$20,536	\$3,624	\$3,624	\$27,784
BA-0042	Lake Hermitage Marsh Creation	\$13,288	\$21,040	\$2,416	\$36,744
BA-0048	Bayou Dupont Marsh & Ridge Creation	\$4,228	\$31,861	\$2,416	\$38,505
BA-0068	Grand Liard Marsh & Ridge Restoration	\$11,408	\$99,432	\$13,590	\$124,430
BA-0125	Northwest Turtle Bay Marsh Creation	\$111,476	\$15,704	\$111,476	\$238,656
BA-0164	Bayou Dupont Sediment Delivery Marsh Creation #3	\$2,416	\$3,624	\$22,893	\$28,933
BA-0171	Caminada Headlands Back Barrier Marsh Creation	\$180,200	\$15,100	\$10,570	\$205,870
BA-0217	Grand Bayou Ridge & Marsh Restoration	\$24,340	\$74,638	\$44,289	\$143,267
BS-0003-A	Caernarvon Diversion Outfall Management	\$1,208	\$1,208	\$1,208	\$3,624
BS-0011	Delta Management at Fort St. Philip	\$23,265	\$13,590	\$4,530	\$41,385
BS-0016	South Lake Lery Shoreline & Marsh Restoration	\$4,832	\$65,060	\$14,496	\$84,388
BS-0032	Mid-Breton Land Bridge Marsh Creation & Terracing	\$152,568	\$3,624	\$3,624	\$159,816
BS-0037	East Delacroix Marsh Creation & Terracing	\$28,992	\$34,863	\$88,248	\$152,103
BS-0038	Breton Landbridge Marsh Creation (West), River aux Chenes to Grand Lake	\$37,024	\$10,832	\$81,040	\$128,896
BS-0041	North Delacroix Marsh Creation & Terracing	\$19,328	\$19,328	\$19,328	\$57,984
BS-0042	Phoenix Marsh Creation - East Increment	\$19,328	\$19,328	\$81,040	\$119,696
BS-0043	Reggio Marsh Creation & Hydrologic Restoration	\$19,328	\$19,328	\$2,416	\$41,072
BS-0044	Phoenix Marsh Creation - West Increment	\$19,328	\$19,328	\$19,328	\$57,984
CS-0004-A	Cameron-Creole Maintenance	\$38,656	\$53,152	\$51,944	\$143,752
CS-0023	Replace Sabine Refuge Water Control Structures at Headquarters Canal, West Cove Canal, & Hog Island Gully	\$35,032	\$47,112	\$45,904	\$128,048
CS-0027	Black Bayou Hydrologic Restoration	\$3,020	\$0	\$0	\$3,020
CS-0028-3	Sabine Refuge Marsh Creation, Increment 3	\$35,436	\$15,704	\$11,476	\$62,616
CS-0028-4	Sabine Refuge Marsh Creation, Increment 4	\$35,436	\$15,704	\$11,476	\$62,616
CS-0029	Black Bayou Culverts Hydrologic Restoration	\$10,268	\$17,516	\$17,516	\$45,300
CS-0032	East Sabine Lake Hydrologic Restoration	\$3,020	\$3,020	\$4,228	\$10,268
CS-0049	Cameron-Creole Freshwater Introduction - Vegetative Plantings	\$31,408	\$18,724	\$11,476	\$61,608
CS-0054	Cameron-Creole Watershed Grand Bayou Marsh Creation	\$103,912	\$87,784	\$79,516	\$271,212
CS-0059	Oyster Bayou Marsh Creation & Terracing	\$7,248	\$26,576	\$29,596	\$63,420
CS-0066	Cameron Meadows Marsh Creation & Terracing	\$90,086	\$82,952	\$76,496	\$249,534
CS-0078	No Name Bayou Marsh Creation	\$3,020	\$3,020	\$3,020	\$9,060
CS-0081	Sabine Marsh Creation Cycles 6 & 7	\$72,684	\$9,060	\$15,704	\$97,448
LA-0003-B	Coastwide Nutria Control Plan	\$175,696	\$180,967	\$186,396	\$543,059

TABLE 20: CWPPRA MONITORING PROJECTED EXPENDITURES (CONTINUED)

Project ID	Project Name	FY 2025	FY 2026	FY 2027	Program Total (FY 2025 - 2027)
LA-0039	Coastwide Plantings Program	\$121,196	\$82,540	\$68,044	\$271,780
LA-0284	Coastwide Salvinia Weevil Propagation Facility	\$65,340	\$65,340	\$65,340	\$196,020
ME-0004	Freshwater Bayou Wetland (Phases 1 & 2)	\$3,020	\$3,020	\$17,516	\$23,556
ME-0013	Freshwater Bayou Bank Stabilization	\$3,020	\$3,020	\$3,020	\$9,060
ME-0016	Freshwater Introduction South of Highway 82	\$20,536	\$20,536	\$3,020	\$44,092
ME-0018	Rockefeller Refuge Gulf Shoreline Stabilization	\$22,348	\$12,684	\$3,020	\$38,052
ME-0019	Grand-White Lakes Landbridge Protection	\$3,020	\$0	\$0	\$3,020
ME-0020	South Grand Chenier Hydrologic Restoration Project	\$107,012	\$100,368	\$21,744	\$229,124
ME-0022	South White Lake Shoreline Protection	\$3,020	\$3,020	\$3,020	\$9,060
MR-0003	West Bay Sediment Diversion	\$234,848	\$3,624	\$3,624	\$242,096
MR-0009	Delta-Wide Crevasses	\$4,832	\$4,832	\$4,832	\$14,496
PO-0018	Bayou Sauvage National Wildlife Refuge Hydrologic Restoration, Phase 2	\$1,510	\$1,510	\$1,510	\$4,530
PO-0022	Bayou Chevee Shoreline Protection	\$7,248	\$0	\$0	\$7,248
PO-0024	Hopedale Hydrologic Restoration	\$4,530	\$3,020	\$1,510	\$9,060
PO-0033	Goose Point/Point Platte Marsh Creation	\$7,248	\$3,020	\$3,020	\$13,288
PO-0075	LaBranche East Marsh Creation	\$10,872	\$151,669	\$3,624	\$166,165
PO-0104	Bayou Bonfouca Marsh Creation	\$14,496	\$3,020	\$28,394	\$45,910
PO-0169	New Orleans Landbridge Shoreline Stabilization & Marsh Creation	\$122,734	\$4,530	\$4,530	\$131,794
PO-0179	St. Catherine Island Marsh Creation & Shoreline Protection	\$0	\$0	\$18,934	\$18,934
PO-0181	Bayou Cane Marsh Creation	\$0	\$3,624	\$18,960	\$22,584
TE-0034	Penchant Basin Natural Resources Plan, Increment 1	\$13,590	\$1,208	\$1,208	\$16,006
TE-0037	New Cut Dune/Marsh Restoration	\$6,040	\$6,040	\$0	\$12,080
TE-0040	Timbalier Island Dune/Marsh Restoration	\$1,208	\$0	\$0	\$1,208
TE-0044	North Lake Mechant Landbridge Restoration	\$18,120	\$2,416	\$2,416	\$22,952
TE-0046	West Lake Boudreaux Shoreline Protection & Marsh Creation	\$9,060	\$2,416	\$2,416	\$13,892
TE-0048	Raccoon Island Shoreline Protection/Marsh Creation	\$67,080	\$6,040	\$6,040	\$79,160
TE-0052	West Belle Pass Barrier Headland Restoration	\$18,100	\$6,040	\$6,040	\$30,180
TE-0072	Lost Lake Marsh Creation & Hydrologic Restoration	\$112,080	\$18,120	\$2,416	\$132,616
TE-0134	West Fourchon Marsh Creation & Nourishment	\$0	\$134,530	\$0	\$134,530
TE-0138	Bayou DeCade Ridge & Marsh Creation	\$72,180	\$15,100	\$59,120	\$146,400
TV-0015	Sediment Trapping at "The Jaws"	\$3,020	\$0	\$0	\$3,020
TV-0021	East Marsh Island Marsh Creation	\$37,606	\$37,606	\$3,020	\$78,232
TV-0063	Coles Bayou Marsh Restoration	\$118,354	\$16,006	\$12,684	\$147,044
CRMS	Coastwide Reference Monitoring System	\$12,903,428	\$11,492,007	\$13,944,707	\$38,340,142
	Total Expenditures	\$15,666,280	\$13,357,659	\$15,509,269	\$44,533,208
	Federal CWPPRA Monitoring Expenditures	\$13,316,338	\$11,354,010	\$13,182,879	\$37,853,227
	NRDA Monitoring Expenditures <sup>1</sup>	\$2,140,000	TBD	TBD	\$2,140,000
	Trust Fund CWPPRA Monitoring Expenditures	\$209,942	\$2,003,649	\$2,326,390	\$4,539,981

<sup>1.</sup> NRDA expenditures in FY 2024 cover the state's cost share for CRMS (see Table 14). Discussions for NRDA contributions for CRMS in FY 2025-2026 are ongoing and will be presented in future annual plans.

TABLE 21: PROJECTED EXPENDITURES FOR MONITORING OF WRDA PROJECTS

Project ID	Project Name	FY 2025	FY 2026	FY 2027	Program Total (FY 2025 - 2027)
BA-0001	Davis Pond Freshwater Diversion	\$535,000	\$539,725	\$551,897	\$1,626,622
BS-0008	Caernarvon Freshwater Diversion	\$445,000	\$447,475	\$457,341	\$1,349,816
	Total Expenditures	\$980,000	\$987,200	\$1,009,238	\$2,976,438
	Federal WRDA Expenditures	\$735,000	\$740,400	\$756,929	\$2,232,329
	GOMESA WRDA Expenditures	\$245,000	\$246,800	\$252,310	\$744,110

TABLE 22: PROJECTED EXPENDITURES FOR MONITORING OF OTHER PROJECTS

Project ID	Project Name	FY 2025	FY 2026	FY 2027	Program Total (FY 2025 - 2027)		
BERM TO BARRIER PROJECTS <sup>1</sup>							
BA-0040	Riverine Sand Mining/Scofield Island Restoration	\$18,120	\$6,040	\$6,040	\$30,200		
BA-0110	Shell Island East	\$4,530	\$4,530	\$4,530	\$13,590		
NFWF PROJECT							
BA-0143	Caminada Headland Beach & Dune Restoration Increment 2	\$18,120	\$6,040	\$0	\$24,160		
BA-0269	Bayou Grande Chenier Marsh Creation - Increment 2	\$74,408	\$3,020	\$0	\$77,428		
TE-0143	Terrebonne Basin Barrier Island	\$768,258	\$443,258	\$230,200	\$1,441,716		
DEEPWATER HO	RIZON NRDA PROJECTS						
BA-0111	Shell Island West	\$199,160	\$240,100	\$155,200	\$594,460		
BA-0142	NRDA Cheniere Ronquille	\$199,160	\$240,100	\$155,200	\$594,460		
BA-0153	Mid-Barataria Sediment Diversion	\$2,893,747	\$3,909,111	\$4,846,121	\$11,648,979		
BA-0197	West Grand Terre Beach Nourishment & Stabilization	\$105,200	\$115,100	\$168,120	\$388,420		
BA-0202	Queen Bess Island Restoration	\$332,080	\$337,080	\$337,080	\$1,006,240		
BA-0203	Barataria Basin Ridge & Marsh Creation - Spanish Pass Increment	\$173,056	\$224,091	\$26,845	\$423,992		
BA-0207	Large-Scale Barataria Marsh Creation - NRDA Component	\$29,932	\$31,815	\$5,146	\$66,893		
BA-0240	Bayou Grande Chenier Marsh & Ridge Restoration	\$167,465	\$74,933	\$159,022	\$401,420		
CS-0080	Rabbit Island Restoration	\$310,872	\$310,872	\$310,872	\$932,616		
PO-0163	Golden Triangle Marsh Creation	\$112,080	\$106,040	\$106,040	\$324,160		
PO-0174	Biloxi Marsh Living Shoreline	\$300,633	\$71,620	\$288,445	\$660,698		
PO-0178	Bayou La Loutre Ridge Restoration & Marsh Creation	\$100,000	\$75,000	\$75,000	\$250,000		
PO-0180	Lake Borgne Marsh Creation - Increment One	\$407,864	\$71,465	\$25,239	\$504,568		
TE-0100	NRDA Caillou Lake Headlands	\$199,160	\$240,100	\$155,200	\$594,460		
NON-DEEPWATE	R HORIZON NRDA PROJECTS						
CS-0085	Long Point Bayou Marsh Creation Project	\$9,060	\$94,328	\$94,328	\$197,716		
RESTORE PROJE	стѕ						
CS-0087	Calcasieu-Sabine Large Scale Marsh & Hydrologic Restoration	\$3,020	\$3,020	\$3,020	\$9,060		
PO-0029	River Reintroduction into Maurepas Swamp	\$500,000	\$400,000	\$400,000	\$1,300,000		

TABLE 22: PROJECTED EXPENDITURES FOR MONITORING OF OTHER PROJECTS (CONTINUED)

Project ID	Project Name	FY 2025	FY 2026	FY 2027	Program Total (FY 2025 - 2027)
SURPLUS PROJEC	CTS <sup>2</sup>				
BA-0045	Caminada Headland Restoration	\$15,100	\$6,040	\$0	\$21,140
USACE MITIGATION	ON PROJECTS				
BA-0109	HSDRRS Mitigation - WBV	\$226,149	\$697,508	\$1,256,803	\$2,180,460
BA-0154	Previously Authorized Mitigation - WBV	\$136,652	\$16,160	\$49,767	\$202,579
BA-0158	New Orleans to Venice Mitigation - Plaquemines Non-Federal	\$6,040	\$6,040	\$6,040	\$18,120
BA-0239	Bayou Aux Carpes Augmentation	\$50,802	\$185,846	\$175,483	\$412,131
PO-0038-SF	MRGO Closure Structure	\$1,208	\$0	\$0	\$1,208
PO-0121	HSDRRS Mitigation - LPV	\$278,665	\$106,404	\$398,589	\$783,658
PO-0145	LPV Task Force Guardian Mitigation - Bayou Sauvage	\$189,748	\$194,661	\$66,066	\$450,475
PO-0146	LPV Mitigation Project, Manchac WMA Marsh Creation	\$75,057	\$157,944	\$16,523	\$249,524
LOSCO PROJECT	s				
LA-0278	General Oil Spill - LOSCO	\$41,140	\$41,140	\$68,120	\$150,400
LA-0283	Multiple Oil Spill - LOSCO	\$99,260	\$99,260	\$68,120	\$266,640
STATE-ONLY PRO	DJECTS				
PO-0142	Hydrologic Restoration of the Amite River Diversion Canal	\$99,411	\$45,248	\$24,832	\$169,491
PO-0148	Living Shoreline	\$48,080	\$54,120	\$3,020	\$105,220
	Total Expenditures	\$8,193,237	\$8,618,034	\$9,685,011	\$26,391,062
	NFWF Expenditures (See Table 28)	\$860,786	\$6,040	\$0	\$866,826
	Deepwater Horizon NRDA Expenditures (See Table 28)	\$5,530,409	\$6,047,427	\$6,813,530	\$18,391,366
	Non-Deepwater Horizon NRDA Expenditures (See Table 13)	\$9,060	\$94,328	\$94,328	\$197,716
	RESTORE Expenditures (See Table 28)	\$503,020	\$403,020	\$403,020	\$1,309,060
	Surplus Expenditures (See Table 20)	\$15,100	\$6,040	\$0	\$21,140
	LOSCO Expenditures	\$140,400	\$140,400	\$136,240	\$417,040
	Trust Fund Expenditures	\$1,134,462	\$1,920,779	\$2,237,893	\$5,293,134
Monitoring exper	nditures funded with remaining Berm to Barrier funds (included in Trust Fund Carry Fo	rward in Table 11).			

Monitoring expenditures funded with Surplus funds (see Table 19).

TABLE 23: CWPPRA PROJECTS WITH O&M BUDGET PROJECT EXPENDITURES<sup>1,2,3</sup>

Project ID	Project Name	FY 2025	FY 2026	FY 2027	Program Total (FY 2025 - 2027)
BA-0003-C	Naomi Outfall Management	\$36,208	\$0	\$0	\$36,208
BA-0020	Jonathan Davis Wetland Protection	\$7,912	\$7,912	\$7,912	\$23,736
BA-0027	Barataria Basin Landbridge Shoreline Protection, Phases 1 & 2	\$44,832	\$3,624	\$4,832	\$53,288
BA-0027-C	Barataria Basin Landbridge Shoreline Protection, Phase 3	\$67,248	\$32,248	\$29,832	\$129,328
BA-0027-D	Barataria Basin Landbridge Shoreline Protection Phase 4	\$137,248	\$3,624	\$4,832	\$145,704
BA-0034-2	Hydrologic Restoration & Vegetative Plantings in the des Allemands Swamp	\$49,496	\$4,832	\$4,832	\$59,160
BA-0035	Pass Chaland to Grand Bayou Pass Barrier Shoreline Restoration	\$24,686	\$8,229	\$8,406	\$41,321
BA-0037	Little Lake Shoreline Protection/ Dedicated Dredging Near Round Lake	\$69,664	\$4,832	\$4,832	\$79,328
BA-0038	Pelican Island & Pass La Mer to Chaland Pass Restoration	\$368,944	\$6,038	\$6,571	\$381,553
BA-0039	Bayou Dupont Sediment Delivery System	\$1,066	\$1,184	\$1,184	\$3,434
BA-0041	South Shore of the Pen Shoreline Protection & Marsh Creation	\$1,168,416	\$1,168,416	\$4,262	\$2,341,094
BA-0042	Lake Hermitage Marsh Creation	\$1,184	\$8,643	\$1,184	\$11,011
BA-0048	Bayou Dupont Marsh & Ridge Creation	\$78,584	\$4,854	\$1,184	\$84,622
BA-0068	Grand Liard Marsh & Ridge Restoration	\$27,926	\$4,085	\$1,184	\$33,195
BA-0125	Northwest Turtle Bay Marsh Creation	\$4,832	\$4,832	\$4,832	\$14,496
BA-0164	Bayou Dupont Sediment Delivery - Marsh Creation 3	\$77,222	\$1,066	\$2,960	\$81,248
BA-0171	Caminada Headland Back Barrier Marsh Creation	\$4,832	\$4,832	\$4,832	\$14,496
BA-0217	Grand Bayou Ridge & Marsh Creation	\$106,546	\$140,826	\$198,818	\$446,190
BS-0003-A	Caernarvon Diversion Outfall Management	\$650,000	\$0	\$0	\$650,000
BS-0011	Delta Management at Fort St. Philip	\$7,127	\$7,308	\$7,308	\$21,743
BS-0016	South Lake Lery Shoreline & Marsh Restoration	\$506,040	\$6,040	\$6,040	\$518,120
BS-0032	Mid-Breton Land Bridge Marsh Creation & Terracing	\$5,315	\$5,315	\$1,723,504	\$1,734,134
BS-0038	Breton Landbridge Marsh Creation (West), River Aux Chenes To Grand Lake	\$20,828	\$20,828	\$20,828	\$62,484
CS-0004-A	Cameron-Creole Maintenance	\$170,500	\$851,567	\$851,567	\$1,873,634
CS-0023	Replace Sabine Refuge Water Control Structures at Headquarters Canal, West Cove Canal, & Hog Island Gully	\$2,713,500	\$1,781,500	\$94,000	\$4,589,000
CS-0028-2	Sabine Refuge Marsh Creation, Increment 2	\$942,000	\$491,000	\$87,200	\$1,520,200
CS-0028-4-5	Sabine Refuge Marsh Creation, Increments 4 & 5	\$129,000	\$6,000	\$6,000	\$141,000
CS-0029	Black Bayou Culverts Hydrologic Restoration	\$357,000	\$317,000	\$317,000	\$991,000
CS-0032	East Sabine Lake Hydrologic Restoration	\$1,457,000	\$1,019,800	\$6,000	\$2,482,800
CS-0049	Cameron-Creole Freshwater Introduction	\$137,000	\$69,000	\$259,000	\$465,000
CS-0054	Cameron-Creole Watershed Grand Bayou Marsh Creation	\$149,000	\$149,000	\$6,000	\$304,000
CS-0059	Oyster Bayou Marsh Creation & Terracing	\$197,000	\$159,000	\$6,000	\$362,000
CS-0066	Cameron Meadows Marsh Creation & Terracing	\$340,000	\$280,000	\$6,000	\$626,000
CS-0078	No Name Bayou Marsh Creation	\$3,000	\$9,000	\$9,000	\$21,000
LA-0003-B	Coastwide Nutria Control Program	\$3,167,024	\$3,186,163	\$3,205,877	\$9,559,064
LA-0039	Coastwide Plantings Program	\$50,972	\$50,972	\$50,972	\$152,916
LA-0284	Coastwide Salvinia Weevil Propagation Facility	\$95,152	\$95,152	\$95,152	\$285,456
LA-0328	Statewide Navigation Aids & Signage Program	\$1,090,684	\$272,739	\$190,422	\$1,553,845
ME-0004	Freshwater Bayou Wetland (Phases 1 & 2)	\$6,000	\$4,800	\$4,800	\$15,600

TABLE 23: CWPPRA PROJECTS WITH O&M BUDGET PROJECT EXPENDITURES<sup>1,2,3</sup> (CONTINUED)

Project ID	Project Name	FY 2025	FY 2026	FY 2027	Program Total (FY 2025 - 2027)
ME-0011	Humble Canal Hydrologic Restoration	\$397,500	\$0	\$0	\$397,500
ME-0013	Freshwater Bayou Bank Stabilization	\$6,000	\$4,800	\$4,800	\$15,600
ME-0016	Freshwater Introduction South of Highway 82	\$819,600	\$16,000	\$14,800	\$850,400
ME-0018	Rockefeller Refuge Gulf Shoreline Stabilization	\$49,800	\$19,800	\$19,800	\$89,400
ME-0019	Grand-White Lakes Landbridge Protection	\$722,000	\$0	\$0	\$722,000
ME-0020	South Grand Chenier Hydrologic Restoration Project	\$549,000	\$4,800	\$4,800	\$558,600
ME-0021	Grand Lake Shoreline Protection (CIAP + Tebo Point)	\$14,800	\$394,800	\$394,800	\$804,400
ME-0022	South White Lake Shoreline Protection	\$232,000	\$29,800	\$29,800	\$291,600
MR-0009	Delta Wide Crevasses	\$4,094,222	\$9,422	\$4,832	\$4,108,476
PO-0024	Hopedale Hydrologic Restoration	\$202,560	\$0	\$0	\$202,560
PO-0030	Lake Borgne Shoreline Protection	\$13,288	\$13,288	\$13,288	\$39,864
PO-0033	Goose Point/Point Platte Marsh Creation	\$106,872	\$2,416	\$2,718	\$112,006
PO-0075	Labranche East Marsh Creation	\$13,590	\$16,912	\$16,912	\$47,414
PO-0104	Bayou Bonfouca Marsh Creation Project	\$4,288	\$2,416	\$177,434	\$184,138
PO-0169	New Orleans Landbridge Shoreline Stabilization & Marsh Creation	\$20,828	\$20,828	\$20,828	\$62,484
PO-0181	Bayou Cane Marsh Creation	\$13,530	\$13,530	\$753,573	\$780,633
TE-0034	Penchant Basin Natural Resources Plan Increment 1	\$191,140	\$4,832	\$4,832	\$200,804
TE-0039	South Lake Decade Freshwater Introduction	\$3,624	\$4,832	\$3,624	\$12,080
TE-0040	Timbalier Island Dune & Marsh Restoration	\$0	\$6,624	\$6,624	\$13,248
TE-0043	GIWW Bank Restoration of Critical Areas in Terrebonne	\$628,120	\$22,248	\$21,040	\$671,408
TE-0044	North Lake Mechant Landbridge Restoration	\$109,832	\$4,832	\$4,832	\$119,496
TE-0046	West Lake Boudreaux Shoreline Protection & Marsh Creation	\$4,832	\$4,832	\$4,832	\$14,496
TE-0048	Raccoon Island Shoreline Protection/Marsh Creation	\$7,832	\$9,832	\$7,832	\$25,496
TE-0050	Whiskey Island Back Barrier Marsh Creation	\$7,832	\$9,832	\$7,832	\$25,496
TE-0052	West Belle Pass Barrier Headland Restoration	\$4,832	\$4,832	\$4,832	\$14,496
TE-0072	Lost Lake Marsh Creation & Hydrologic Restoration	\$204,160	\$89,664	\$89,664	\$383,488
TE-0138	Bayou DeCade Ridge & Marsh Creation	\$404,160	\$4,832	\$4,832	\$413,824
TV-0004	Cote Blanche Hydrologic Restoration	\$5,776,400	\$3,838,000	\$66,000	\$9,680,400
TV-0013-A	Oaks/Avery Canal Hydrologic Restoration, Increment 1	\$740,000	\$29,000	\$0	\$769,000
TV-0015	Sediment Trapping at "The Jaws"	\$44,800	\$0	\$0	\$44,800
TV-0021	East Marsh Island Marsh Creation	\$79,000	\$4,800	\$4,800	\$88,600
TV-0063	Coles Bayou Marsh Restoration	\$295,000	\$254,800	\$4,800	\$554,600
	Total CWPPRA O&M Expenditures	\$30,232,430	\$15,034,865	\$8,939,920	\$54,207,215
	Federal CWPPRA O&M Expenditures	\$25,697,566	\$12,779,635	\$7,598,932	\$46,076,133
	State CWPPRA O&M Expenditures	\$4,534,865	\$2,255,230	\$1,340,988	\$8,131,082

<sup>Table shows all approved CWPPRA projects. Demonstration and vegetative planting projects are not shown as they have no O&M budgets. Other projects without O&M budgets have "None" entered in the budget columns. Projects not scheduled to complete within a given year have "Not Constructed" entered in the budget column(s).

State share is based on CWPPRA cost share of 85% Federal/15% State except for PPL 5-6 projects, which have a 90% Federal/10% State cost share.

Projects that the USACE is responsible for O&M are indicated by (USACE) after the project number.</sup> 

TABLE 24: O&M PROJECTED EXPENDITURES FOR CWPPRA PROJECTS WITHOUT FEDERAL COST SHARE

Project ID	Project Name	FY 2025	FY 2026	FY 2027	Program Total (FY 2025 - 2027)
TE-0020	Isles Dernieres Restoration East Island	\$6,624	\$6,624	\$6,624	\$19,872
TE-0024	Isles Dernieres Restoration Trinity Island	\$6,624	\$6,624	\$6,624	\$19,872
TE-0025	East Timbalier Island Sediment Restoration, Phase 1	\$6,624	\$6,624	\$6,624	\$19,872
TE-0027	Whiskey Island Restoration	\$6,624	\$6,624	\$6,624	\$19,872
TE-0030	East Timbalier Island Sediment Restoration, Phase 2	\$6,624	\$6,624	\$6,624	\$19,872
	Total Expenditures	\$33,120	\$33,120	\$33,120	\$99,360

### TABLE 25: PROJECTED EXPENDITURES FOR O&M OF WRDA PROJECTS

Project ID	Project Name	FY 2025	FY 2026	FY 2027	Program Total (FY 2025 - 2027)
BA-0001	Davis Pond Freshwater Diversion	\$6,115,968	\$1,815,968	\$1,815,968	\$9,747,904
BS-0008	Caernarvon Freshwater Diversion	\$1,865,968	\$163,768	\$163,768	\$2,193,504
	Total Expenditures	\$7,981,936	\$1,979,736	\$1,979,736	\$11,941,408
	Federal WRDA Expenditures	\$5,986,452	\$1,484,802	\$1,484,802	\$8,956,056
	GOMESA WRDA Expenditures	\$1,995,484	\$494,934	\$494,934	\$2,985,352

TABLE 26: PROJECTED EXPENDITURES FOR O&M OF OTHER PROJECTS

Project ID	Project Name	FY 2025	FY 2026	FY 2027	Program Total (FY 2025 - 2027)
HURRICANE PRO	TECTION PROJECTS				
BA-0066	West Bank & Vicinity <sup>1</sup>	\$180,970	\$189,818	\$189,818	\$560,606
BA-0067	New Orleans & Vicinity <sup>1</sup>	\$275,453	\$260,619	\$260,619	\$796,691
LA-0154	FEMA LAMP <sup>1</sup>	\$69,984	\$60,000	\$60,000	\$189,984
LA-0206	HSDRRS Armoring <sup>1</sup>	\$11,794	\$12,383	\$12,383	\$36,560
LA-0253	Flood Protection Inspections	\$308,763	\$314,201	\$314,201	\$937,165
LA-0269	CPRA Letter of No Objection	\$438,984	\$460,933	\$460,933	\$1,360,850
LA-0271	O&M Division State Wide Levee Board Meetings	\$114,005	\$119,705	\$119,705	\$353,415
PO-0057	SELA - Overall <sup>1</sup>	\$32,760	\$25,799	\$25,799	\$84,358
PO-0060	Permanent Canal Closures & Pump Stations <sup>1</sup>	\$147,555	\$101,691	\$101,691	\$350,937
PO-0063	Lake Pontchartrain & Vicinity <sup>1</sup>	\$285,978	\$299,814	\$299,814	\$885,606
PO-0096	Flood Protection Assistance <sup>1</sup>	\$590,310	\$618,888	\$618,888	\$1,828,086
USACE MITIGATI	ON PROJECTS	<u>'</u>			
BA-0109	HSDRRS Mitigation - WBV	\$12,080	\$12,080	\$12,080	\$36,240
BA-0154	Previously Authorized Mitigation - WBV	\$12,080	\$12,080	\$12,080	\$36,240
BA-0158	New Orleans to Venice Mitigation - Plaquemines Non-Federal	\$7,248	\$7,248	\$7,248	\$21,744
BA-0159	New Orleans to Venice Mitigation - Federal	\$7,248	\$7,248	\$7,248	\$21,744
PO-0038SF	MRGO Closure Structure	\$58,300	\$58,300	\$58,300	\$174,900
PO-0093	MRGO - Lake Borgne - Bayou Dupre Segment	\$8,154	\$8,154	\$8,154	\$24,462
PO-0094	MRGO - Lake Borgne - Bayou Bienvenue Segment	\$8,154	\$8,154	\$8,154	\$24,462
PO-0095	MRGO - Lake Borgne - Shell Beach Segment	\$8,154	\$8,154	\$8,154	\$24,462
PO-0121	HSDRRS Mitigation - LPV	\$12,080	\$12,080	\$12,080	\$36,240
PO-0145	LPV Task Force Guardian Mitigation - Bayou Sauvage	\$18,944	\$18,944	\$18,944	\$56,832
PO-0146	LPV Mitigation Project, Manchac WMA Marsh Creation	\$13,046	\$13,046	\$13,046	\$39,138
PO-0152	Lake Borgne & MRGO Shoreline Protection	\$8,154	\$8,154	\$8,154	\$24,462
NFWF PROJECTS					
TE-0143	Terrebonne Basin Barrier Island	\$335,010	\$335,010	\$335,010	\$1,005,030
DEEPWATER HOR	RIZON NRDA PROJECTS				
BA-0076	Cheniere Ronquille Barrier Island Restoration	\$57,400	\$57,400	\$57,400	\$172,200
BA-0111	Shell Island West - NRDA	\$57,400	\$57,400	\$57,400	\$172,200
BA-0197	West Grand Terre Beach Nourishment & Stabilization	\$561,080	\$15,000	\$15,000	\$591,080
BA-0202	Queen Bess Island Restoration	\$1,147,865	\$19,832	\$309,070	\$1,476,767
BA-0203	Barataria Basin Ridge & Marsh Creation - Spanish Pass Increment	\$332,596	\$1,928,831	\$132,596	\$2,394,023
BA-0240	Bayou Grande Chenier Marsh & Ridge Restoration	\$145,242	\$41,292	\$921,653	\$1,108,187
CS-0080	Rabbit Island Restoration	\$413,000	\$404,000	\$344,000	\$1,161,000
PO-0163	Golden Triangle Marsh Creation	\$2,213,703	\$2,213,703	\$3,926	\$4,431,332
PO-0174	Biloxi Marsh Living Shoreline	\$104,160	\$104,160	\$104,160	\$312,480
PO-0178	Bayou La Loutre Ridge Restoration & Marsh Creation	\$13,590	\$65,945	\$1,380,793	\$1,460,328
PO-0180	Lake Borgne Marsh Creation - Increment 1	\$14,375	\$1,664,704	\$2,148,709	\$3,827,788
TE-0100	NRDA Caillou Lake Headlands	\$429,160	\$4,832	\$4,832	\$438,824

TABLE 26: PROJECTED EXPENDITURES FOR O&M OF OTHER PROJECTS (CONTINUED)

Project ID	Project Name	FY 2025	FY 2026	FY 2027	Program Total (FY 2025 - 2027)
NON-DEEPWATER	PHORIZON NRDA PROJECTS				
CS-0085	Long Point Bayou Marsh Creation Project	\$106,000	\$6,000	\$817,200	\$929,200
HURRICANE RECO	OVERY - FEMA COST-SHARED PROJECTS				
BA-0027C	Barataria Basin Landbridge Shoreline Protection	\$100,000	\$326,000	\$0	\$426,000
BA-0125	Northwest Turtle Bay Marsh Creation	\$800,000	\$445,000	\$0	\$1,245,000
CS-0004-A	Cameron-Creole Maintenance	\$2,595,000	\$0	\$0	\$2,595,000
ME-0016	Freshwater Introduction South of Highway 82	\$7,362,000	\$0	\$0	\$7,362,000
ME-0018	Rockefeller Refuge Gulf Shoreline Stabilization	\$89,000	\$0	\$0	\$89,000
PO-0148	Living Shoreline	\$100,000	\$328,000	\$0	\$428,000
TE-0176	West Belle Headland Repairs <sup>1</sup>	\$47,520,000	\$15,480,000	\$0	\$63,000,000
STATE-ONLY PRO	JECTS				
BA-0003	Naomi Siphon	\$1,247,776	\$14,496	\$14,496	\$1,276,768
BA-0004	West Point a la Hache Siphon	\$997,708	\$14,496	\$14,496	\$1,026,700
BA-0005	Fort Livingston	\$50,100	\$21,040	\$21,040	\$92,180
BA-0015-X1	Lake Salvador Shoreline Protection Project Extension	\$2,054	\$2,054	\$2,054	\$6,162
BA-0015-X2	Lake Salvador Shoreline Protection Project Extension Phase 3	\$2,054	\$2,054	\$2,054	\$6,162
BA-0016	Bayou Segnette Shoreline Protection	\$2,054	\$2,054	\$2,054	\$6,162
BS-0028	Bayou Mandeville Maintenance Dredging	\$1,524,160	\$0	\$0	\$1,524,160
CS-0002	Rycade Canal	\$249,000	\$209,000	\$1,359,000	\$1,817,000
CS-0033	Cameron Parish Shoreline Restoration	\$4,800	\$4,800	\$4,800	\$14,400
LA-0099	Public Outreach & Field Trips	\$20,536	\$20,536	\$20,536	\$61,608
LA-0170	GPS Network (continued development & maintenance)	\$87,000	\$87,000	\$87,000	\$261,000
LA-0273	Gulf Coast Joint Venture & Partnerships	\$12,880	\$8,856	\$8,856	\$30,592
LA-0331	Maintenance Surveys	\$90,000	\$90,000	\$90,000	\$270,000
ME-0001	Pecan Island Structure	\$29,000	\$29,000	\$29,000	\$87,000
MR-0172	South Pass Bird Island Enhancement Project	\$6,040	\$6,040	\$6,040	\$18,120
PO-0001	Violet Siphon	\$12,080	\$12,080	\$12,080	\$36,240
PO-0036	Orleans Landbridge	\$7,248	\$7,248	\$7,248	\$21,744
PO-0072	Biloxi Marsh	\$6,282	\$40,482	\$40,482	\$87,246
PO-0142	Hydrologic Restoration of the Amite River Diversion Canal	\$378,120	\$278,120	\$478,120	\$1,134,360
PO-0148	Living Shoreline	\$56,294	\$20,295	\$36,590	\$113,179
TV-0072	Quintana Canal	\$259,000	\$1,159,000	\$119,000	\$1,537,000
TV-0013-B	Avery Canal	\$54,800	\$54,800	\$54,800	\$164,400
	Total Expenditures	\$72,225,765	\$28,218,053	\$11,678,988	\$112,122,806
	NFWF Expenditures (See Table 27)	\$335,010	\$335,010	\$335,010	\$1,005,030
	Deepwater Horizon NRDA Expenditures (See Table 27)	\$5,489,571	\$6,577,099	\$5,479,539	\$17,546,209
	Non-Deepwater Horizon NRDA Expenditures (See Table 13)	\$106,000	\$6,000	\$817,200	\$929,200
	Surplus Expenditures (See Table 19)	\$1,105,000	\$1,145,000	\$1,145,000	\$3,395,000
	FEMA Expenditures	\$56,651,400	\$15,775,200	\$0	\$72,426,600
	Trust Fund Expenditures	\$8,538,784	\$4,379,744	\$3,902,239	\$16,820,767
Expenditures par	tially funded with Surplus funds (see Table 19).	,	,		

TABLE 27: OIL SPILL PROJECTED EXPENDITURES<sup>1</sup>

Project ID	Project Name	FY 2025	FY 2026	FY 2027	Program Total (FY 2025 - 2027)
DEEPWATER HOR	ZIZON NRDA PROJECTS				
BA-0153	Mid-Barataria Sediment Diversion (Construction)	\$306,190,750	\$90,547,040	\$418,286,982	\$815,024,772
BA-0213	Bayou Segnette State Park Improvements	\$2,012,000	\$0	\$0	\$2,012,000
BA-0214	Grand Isle State Park Improvements	\$500,000	\$3,610,216	\$0	\$4,110,216
MR-0173	Birdsfoot Hydrologic Restoration	\$2,091,000	\$751,000	\$100,000	\$2,942,000
PO-0163	Golden Triangle Marsh Creation	\$22,950,000	\$0	\$0	\$22,950,000
PO-0178	Bayou LaLoutre Ridge Restoration & Marsh Creation	\$27,000,000	\$0	\$0	\$27,000,000
PO-0180	Lake Borgne Marsh Creation- Increment 1	\$31,500,000	\$0	\$0	\$31,500,000
PO-0191	East Orleans Landbridge Restoration	\$1,060,000	\$45,000	\$45,000	\$1,150,000
PO-0199	Chandeleur Island Restoration	\$1,780,280	\$13,110,479	\$100,295,832	\$115,186,591
TE-0139	Terrebonne Basin Ridge & Marsh Creation - Bayou Terrebonne Increment	\$44,918,000	\$44,918,000	\$44,918,000	\$134,754,000
TE-0163	Raccoon Island Restoration	\$150,000	\$150,000	\$0	\$300,000
TE-0165	Terrebonne HNC Island Restoration	\$30,042,345	\$100,000	\$0	\$30,142,345
TE-0170	Bayou Dularge Ridge & Marsh Creation Project	\$26,205,800	\$22,077,700	\$0	\$48,283,500
N/A	NRDA Recreational Use 1 (External Lead) <sup>2</sup>	\$4,000,000	\$0	\$0	\$4,000,000
N/A	NRDA Recreational Use 2 (External Lead) <sup>3</sup>	\$6,000,000	\$0	\$0	\$6,000,000
N/A	NRDA Restoration Plan 5 - Oysters	\$4,462,056	\$0	\$0	\$4,462,056
N/A	NRDA Regionwide TIG - Oysters	\$2,850,112	\$0	\$0	\$2,850,112
N/A	NRDA Restoration Planning	\$2,351,540	\$2,500,000	\$1,000,000	\$5,851,540
N/A	NRDA Bird Projects & Sea Turtle Gear Management - LDWF	\$24,360	\$25,000	\$25,000	\$74,360
N/A	NRDA Secretive Marsh Bird Habitat - LDWF	\$15,242	\$0	\$0	\$15,242
N/A	NRDA Administrative/OM&M - LDWF	\$4,775,153	\$2,500,000	\$1,500,000	\$8,775,153
N/A	NRDA Nutrient Reduction	\$0	\$10,000	\$10,000	\$20,000
N/A	Regionwide Trustee Implementation Group	\$100,000	\$100,000	\$100,000	\$300,000
N/A	NRDA Adaptive Management	\$11,515,000	\$9,227,160	\$9,632,227	\$30,374,387
N/A	NRDA OM&M (See Tables 22 & 26)	\$11,019,980	\$12,624,526	\$12,293,069	\$35,937,575
	Total <i>Deepwater Horizon</i> NRDA Expenditures	\$543,513,618	\$202,296,121	\$588,206,110	\$1,334,015,849
DEEPWATER HOR	ZIZON NFWF PROJECTS				
BA-0153	Mid-Barataria Sediment Diversion	\$154,186,000	\$441,987,200	\$64,326,800	\$660,500,000
BS-0030	Mid-Breton Sediment Diversion	\$20,268,000	\$3,550,000	\$0	\$23,818,000
BS-0038	Breton Landbridge Marsh Creation (West), River Aux Chenes to Grand Lake <sup>4</sup>	\$4,602,803	\$3,199,433	\$0	\$7,802,236
LA-0276	Sediment Diversion Management	\$820,000	\$820,000	\$205,000	\$1,845,000
TE-0110	Increase Atchafalaya Flow to Eastern Terrebonne	\$2,000,000	\$2,000,000	\$2,000,000	\$6,000,000
TE-0143	Terrebonne Basin Barrier Island & Beach Nourishment	\$6,000	\$0	\$0	\$6,000
N/A	NFWF Adaptive Management	\$2,300,000	\$2,373,904	\$2,300,000	\$6,973,904
N/A	NFWF OM&M (See Tables 22 & 26)	\$1,195,796	\$341,050	\$335,010	\$1,871,856
	Total Deepwater Horizon NFWF Expenditures	\$185,378,599	\$454,271,587	\$69,166,810	\$708,816,996

TABLE 27: OIL SPILL PROJECTED EXPENDITURES (CONTINUED)

Project ID	Project Name	FY 2025	FY 2026	FY 2027	Program Total (FY 2025 - 2027)
RESTORE PROJE	стѕ				
BS-0034	Lake Lery Marsh Creation (Phase 2) (Post-Construction Monitoring) <sup>5</sup>	\$2,449,000	\$0	\$0	\$2,449,000
CS-0087	Calcasieu-Sabine Large-Scale Marsh & Hydrologic Restoration	\$14,095,203	\$69,360,000	\$30,432,000	\$113,887,203
ME-0035	Rockefeller Shoreline Protection - RESTORE Parish Matching <sup>5</sup>	\$3,200,000	\$0	\$0	\$3,200,000
MR-0168	Lowermost Mississippi River Management Program	\$1,000,000	\$0	\$0	\$1,000,000
PO-0029	River Reintroduction into Maurepas Swamp	\$28,410,484	\$30,000,000	\$100,000,000	\$158,410,484
PO-0183	Manchac Landbridge (Rock Breakwater) Shoreline Protection Project <sup>5</sup>	\$1,500,000	\$0	\$0	\$1,500,000
TE-0113	Houma Navigation Canal Lock Complex	\$110,000,000	\$53,126,508	\$0	\$163,126,508
TE-0145	Grand Bayou Freshwater Reintroduction⁵	\$277,000	\$0	\$0	\$277,000
TV-0079	Freshwater Bayou Canal Shoreline Protection⁵	\$1,003,600	\$0	\$0	\$1,003,600
N/A	RESTORE Adaptive Management	\$8,220,000	\$7,620,000	\$8,420,000	\$24,260,000
N/A	RESTORE Bucket 2 Planning Grants	\$209,000	\$0	\$0	\$209,000
N/A	Parish Matching Program - CPRA Costs	\$200,000	\$0	\$0	\$200,000
N/A	RESTORE Center of Excellence	\$2,000,000	\$2,000,000	\$1,500,000	\$5,500,000
	Total RESTORE Expenditures	\$172,564,287	\$162,106,508	\$140,352,000	\$475,022,795
	Total Oil Spill Expenditures	\$901,456,504	\$818,674,216	\$797,724,920	\$2,517,855,640

<sup>Red font denotes projected expenditures for which funding has not yet been procured.

Funding to be utilized for implementation of Elmers Island Access (BA-0208) and Lake Charles Science and Education Center (CS-0083).

Funding to be utilized for implementation of WHARF Phase 1 (BA-0234), Louisiana Wetlands Education Center (BA-0236), Des Allemands Boat Launch (BA-0237), St. Bernard State Park Improvements (BS-0036), and Chitimacha Boat Launch (TV-0084).

Supplemental funding for construction (project principally funded through CWPPRA).

Expenditures represent matching funds for project implementation to eligible parishes identified in 33 U.S.C. \$1321(t)(1)(D)(II) provided that the project constitutes an eligible activity under 31 C.F.R. \$\$ 34.201 and 34.203 and meets the purposes identified in La. R.S. 49:214.5.4(G) & (I).</sup> 

TABLE 28: GOMESA PROJECTED EXPENDITURES

Project ID	Project Name	FY 2025	FY 2026	FY 2027	Program Total (FY 2025 - 2027)
BA-0075-2	Rosethorne Basin Phase 1 & 2 (LAILD)	\$16,696,012	\$2,616,002	\$0	\$19,312,014
BA-0153	Mid-Barataria Sediment Diversion (Construction)	\$0	\$10,000,000	\$0	\$10,000,000
BA-0220	Sunset Levee Upper Barataria Risk Reduction (LBLD)	\$2,500,000	\$0	\$0	\$2,500,000
BA-0221	Pumping Capacity Improvements Phase 1 (BLFWD)	\$6,000,000	\$9,000,000	\$4,500,000	\$19,500,000
BA-0223	Goose Bayou (Penn Levee) (LAILD) <sup>1,2</sup>	\$5,000,000	\$2,995,985	\$392,538	\$8,388,523
BA-0224	Lower Lafitte Tidal Protection	\$2,258,416	\$0	\$0	\$2,258,416
BA-0231	Storm Surge Risk Reduction for Reach E-North (SLLD)	\$400,000	\$0	\$0	\$400,000
BA-0243	100-yr Levee Lift; NOV-NF-W-4, Oakville to LaReusitte & MRL 179 (Plaquemines Parish) <sup>1</sup>	\$1,162,216	\$0	\$0	\$1,162,216
BA-0246	Storm Surge Risk Reduction for Reach D-South Elevation to +18 ft includes D-Ramp (SLLD)	\$7,500	\$0	\$0	\$7,500
BA-0247	Floodwall Improvements for Reach D-South at Crawfish Farm (SLLD) <sup>1</sup>	\$196,000	\$0	\$0	\$196,000
BA-0248	Ludevine Pump Station (NLLD)	\$4,138,000	\$0	\$0	\$4,138,000
BA-0249	Larose Floodwall (SLLD)	\$500,000	\$0	\$0	\$500,000
BA-0251	Port Fourchon Shoreline Protection (Pt. Fourchon)	\$2,000,000	\$0	\$0	\$2,000,000
BA-0259	Ted Gisclair Lock Structure	\$3,000,000	\$1,000,000	\$0	\$4,000,000
BA-0260	Northwest Little Lake Marsh Creation Increment 2	\$0	\$0	\$15,000,000	\$15,000,000
BA-0263	MTG Eastern Tie-in Levee Improvements (NLLD) <sup>1</sup>	\$2,157,000	\$0	\$0	\$2,157,000
BA-0272	Bay Adams Ridge Restoration & Marsh Creation	\$1,250,000	\$1,250,000	\$2,500,000	\$5,000,000
BA-0273	Section A East Interim Levee Improvements	\$1,800,000	\$1,600,000	\$0	\$3,400,000
BA-0277	Grand Isle Shoreline (GIILD)	\$1,000,000	\$500,000	\$0	\$1,500,000
BS-0033	East Bank Sediment Transport Corridor (St. Bernard Parish) <sup>1</sup>	\$10,000	\$0	\$0	\$10,000
LA-0020	Southwest Coastal Louisiana	\$10,000,000	\$0	\$0	\$10,000,000
PO-0029	River Reintroduction into Maurepas Swamp	\$13,000,000	\$0	\$0	\$13,000,000
PO-0062	West Shore Lake Pontchartrain (Construction/Mitigation)	\$0	\$12,000,000	\$0	\$12,000,000
PO-0184	St. Tammany Ring Levee (St. Tammany Parish)	\$3,000,000	\$3,500,000	\$2,000,000	\$8,500,000
PO-0187	Jefferson Parish Lakefront Shoreline Protection	\$2,000,000	\$0	\$0	\$2,000,000
PO-0194	LaBranche Shoreline Protection (St. Charles Parish)	\$6,000,000	\$0	\$0	\$6,000,000
TE-0064	Morganza to the Gulf <sup>3</sup>	\$11,000,000	\$9,000,000	\$0	\$20,000,000
TE-0113	HNC Lock Complex	\$0	\$53,315,455	\$106,441,963	\$159,757,418
TE-0158	Reach L Levee	\$2,800,000	\$0	\$0	\$2,800,000
TE-0167	MTG Reach E Levee Lift (TLCD)	\$9,000	\$3,000	\$0	\$12,000
TE-0172	Recertification System (SLLD)	\$1,000,000	\$0	\$0	\$1,000,000
TE-0173	Grand Bayou Pump Station (Lafourche Parish)	\$4,000,000	\$0	\$0	\$4,000,000
TV-0077	North Vermilion Bay Shoreline Protection (Vermilion Parish)	\$2,000,000	\$0	\$0	\$2,000,000
TV-0086	Jefferson Canal Flap Gate (Iberia Parish)	\$300,000	\$0	\$0	\$300,000
TV-0087	Rodere Canal Water Control Structure (Iberia Parish)	\$160,000	\$0	\$0	\$160,000
Not Avail.	T-Wall for Cousins Pump Station (St. Charles Parish)	\$3,500,000	\$1,126,806	\$0	\$4,626,806
Not Avail.	St. James WSLP Coordination (St. James Parish)	\$2,000,000	\$2,000,000	\$1,000,000	\$5,000,000
Not Avail.	Lakeside Project Improvements (SMLD)	\$3,807,600	\$5,711,400	\$0	\$9,519,000
Not Avail.	Iberia Protection Projects (Iberia Parish)	\$1,000,000	\$12,264,000	\$7,176,000	\$20,440,000
Not Avail.	St. Mary Hydrologic Restoration	\$2,000,000	\$0	\$0	\$2,000,000

TABLE 28: GOMESA PROJECTED EXPENDITURES (CONTINUED)

Project ID	Project Name	FY 2025	FY 2026	FY 2027	Program Total (FY 2025 - 2027)
Not Avail.	Section A West Improvements (SLLD)	\$3,000,000	\$1,400,000	\$0	\$4,400,000
Not Avail.	Bayou Teche Floodgate (SMLD)	\$4,000,000	\$2,000,000	\$2,000,000	\$8,000,000
Not Avail.	MTG Levee Improvements (NLLD)	\$2,000,000	\$1,500,000	\$0	\$3,500,000
Not Avail.	Amelia Levee (Assumption Parish)	\$1,000,000	\$1,000,000	\$0	\$2,000,000
Not Avail.	White Lake Conservation Area Master Plan	\$500,000	\$0	\$0	\$500,000
Not Avail.	Marsh Island Barrier Marsh Creation	\$3,000,000	\$0	\$0	\$3,000,000
N/A	Lafitte Area Tidal Protection (LAILD)	\$2,000,000	\$5,000,000	\$0	\$7,000,000
N/A	GOMESA Beneficial Use	\$2,000,000	\$500,000	\$0	\$2,500,000
N/A	GOMESA Restoration Planning	\$250,000	\$0	\$0	\$250,000
N/A	Tangipahoa Parish Feasibility Study	\$300,000	\$300,000	\$50,000	\$650,000
N/A	Flood Risk & Resilience Program	\$3,100,000	\$3,500,000	\$3,135,180	\$9,735,180
N/A	Parish Matching Program	\$3,000,000	\$4,000,000	\$3,000,000	\$10,000,000
N/A	GOMESA CPRA Allocation	\$2,700,000	\$2,700,000	\$3,000,000	\$8,400,000
N/A	GOMESA OM&M- Diversions	\$9,740,484	\$3,241,734	\$6,876,694	\$19,858,912
N/A	GOMESA Adaptive Management (See Table 14)	\$15,340,000	\$5,660,000	\$5,160,000	\$26,160,000
N/A	Future GOMESA Projects (TBD) <sup>4</sup>	\$0	\$21,150,994	\$21,868,965	\$43,019,959
	Total Expenditures	\$169,582,228	\$179,835,376	\$184,101,339	\$533,518,943

Funding may be utilized for implementation of additional projects within the respective levee district/parish.
 Expenditure forecast dependent on LAILD securing PI Capital Outlay Funds for BA-0223 for FY 2025; GOMESA funding may also be utilized for implementation of Lower Lafitte Tidal Protection (BA-0226).
 Funding may be utilized for the implementation of any component of the Morganza to the Gulf hurricane protection system, including HNC Lock Complex (TE-0113).
 GOMESA funding in outlying years is contingent upon receipt of sufficient funding.

# APPENDIGES

### LIST OF ACRONYMS

Acronym	Project Name	
BERM	Berm to Barrier	
BIMP	Barrier Island Maintenance Program	
BLFWD	Bayou Lafourche Freshwater District	
ВР	British Petroleum	
CDBG	Community Development Block Grant	
CIAP	Coastal Impact Assistance Program	
CON	Construction	
CPR	Coastal Protection and Restoration (Trust Fund)	
CPRA	Coastal Protection and Restoration Authority	
CRMS	Coastwide Reference Monitoring System	
CWPPRA	Coastal Wetlands Planning, Protection and Restoration Act	
DOI	Department of the Interior	
DOTD	Department of Transportation and Development	
DWH	Deepwater Horizon	
E&D	Engineering and Design	
EIS	Environmental Impact Statement	
E-North	SLLD Levee reach	
EPA	Environmental Protection Agency	
E-South	SLLD Levee reach	
FEMA	Federal Emergency Management Agency	
FQ	Fiscal Quarter	
FY	Fiscal Year	
GIILD	Grand Isle Independent Levee District	
GIWW	Gulf Intracoastal Waterway	
GOMESA	Gulf of Mexico Energy Security Act	
GPS	Global Positioning System	
HDDA	Hopper Dredge Disposal Area	
HSDRRS	Greater New Orleans Hurricane and Storm Damage Risk Reduction System	
HUD	United States Department of Housing and Urban Development	
JBE	John Bel Edwards	
LAILD	Lafourche Area Independent Levee District	
LAMP	Louisiana Mapping Program	
LBLD	Lake Borgne Levee District	
LCA	Louisiana Coastal Area	
LDWF	Louisiana Department of Wildlife and Fisheries	
LERRDS	Land, Easements, Rights of Way, Relocation, and Disposal Sites	
LF	Linear Feet	
LOSCO	Louisiana Oil Spill Coordinator's Office	
LPV	Lake Pontchartrain & Vicinity	
MOEX	Mitsui Oil Exploration	
MRGO	Mississippi River Gulf Outlet	
NFWF	National Fish and Wildlife Foundation	
NLLD	North Lafourche Levee District	

### LIST OF ACRONYMS

Acronym	Project Name	
NOAA	National Oceanic and Atmospheric Administration	
NOV-NF	New Orleans to Venice - Non-Federal	
NRCS	National Resource Conservation Service	
NRDA	Natural Resource Damage Assessment	
O&M	Operations and Maintenance	
ОСМ	Office of Coastal Management	
OCPR	Office of Coastal Protection and Restoration	
OM&M	Operations, Maintenance and Monitoring	
OTS	Office of Technology Services	
PLD	Pontchartrain Levee District	
PLN	Planning	
PPL	Priority Project List	
PROG	Program	
R.S.	Revised Statute	
RESTORE	Resources and Ecosystems Sustainability, Tourist Opportunities, and Revived Economies	
SELA	Southeast Louisiana	
SLLD	South Lafourche Levee District	
SPER	Shoreline Protection Emergency Restoration	
SSPM	Small Scale Physical Model	
SWAMP	System Wide Assessment and Monitoring Program	
TBD	To be Determined	
TFU	Task Force Unwatering	
UBRR	Upper Barataria Risk Reduction	
USACE	United States Army Corps of Engineers	
USFWS	Department of Interior - U.S. Fish and Wildlife Service	
WBV	West Bank and Vicinity	
WHARF	Wetlands Harbor Activities Recreational Facility	
WMA	Wildlife Management Area	
WRDA	Title VII Water Resource Development Act	

Basin ID	Project Name
AT	Atchafalaya
BA	Barataria
BS	Breton Sound
CS	Calcasieu Sabine
LA	Louisiana
ME	Mermentau
MR	Mississippi River
РО	Pontchartrain
PR	Pearl River
TE	Terrebonne
TV	Teche Vermilion

Project Type	Project Name	
ВН	Barrier Island/Headland	
FD	Freshwater Diversion	
HP	Hurricane Protection	
HR	Hydrologic Restoration	
IN	Infrastructure	
MC	Marsh Creation	
OR	Oyster Barrier Reef	
ОТ	Other	
SP	Shoreline Protection	

# APPENDICES ONLINE

# AP25.COASTAL.LA.GOV

APPENDIX A
Ongoing Protection and Restoration Project Summaries
APPENDIX B
Barrier Island Status Report
APPENDIX C
CPRA FY 2025 Capital Outlay Requests
APPENDIX D
FY 2025 Atchafalaya Basin Annual Plan

FY 2025 ANNUAL PLAN



This public document was published at a total cost of \$7,356.80. 400 copies of this public document were published. The total cost of all printings of this document, including reprints is \$7,356.80. This document was published by the Coastal Protection and Restoration Authority to inventory projects, present implementation schedules for these projects, and identify funding schedules and budgets for Fiscal Year 2025 under authority of Act 523 of the 2009 Regular Legislative Session, amended by Act 604. This material was printed in accordance with the standards for printing by state agencies established pursuant to R.S. 43:31.

This document was published by OTS-Production Support Services, 627 North 4th Street, Baton Rouge, LA 70802 for the Coastal Protection and Restoration Authority of Louisiana as mandated by the Legislature. This material was printed in accordance with standards for printing by state agencies established in R.S. 43:31. Printing of this material was purchased in accordance with the provisions of Title 43 of the Louisiana Revised Statutes.

Coastal Protection and Restoration Authority, 2024. Annual Plan Fiscal Year 2025: Integrated Ecosystem Restoration and Hurricane Protection in Coastal Louisiana. Coastal Protection and Restoration Authority of Louisiana, Baton Rouge, LA.













# @LOUISIANACPRA

COASTAL.LA.GOV



Louisiana Coastal Protection and Restoration Authority is the single state entity with authority to develop, articulate, implement, and enforce a comprehensive coastal Master Plan of unified vision, to reduce tropical storm surge flood impact, to restore our bountiful natural resources, to build land to protect our nation's critical energy infrastructure, and to secure Louisiana's coast now and for future generations.