



Louisiana's Comprehensive Master Plan for a Sustainable Coast

committed to our coast



Effective June 2, 2017

This public document is published at a total cost of \$13,140.00. Two Thousand (2,000) copies of this public document were published in this first printing at a cost of \$13,140.00. The total cost of all printings of this document including reprints is \$13,140.00. This document was published by OTS-State Printing, 627 North 4th Street, Baton Rouge, LA 70802 for the Coastal Protection and Restoration Authority of Louisiana, to promulgate the comprehensive master plan, to report to the Louisiana Legislature, and inform Louisiana Citizens under authority of R.S. 49:214.5.3. This material was printed in accordance with standards for printing by state agencies established in R.S. 43:31. Printing of this material was purchased in accordance with the provisions of Title 43 of the Louisiana Revised Statutes.

committed to our coast

Effective June 2, 2017

Coastal Protection and Restoration Authority of Louisiana Louisiana's Comprehensive Master Plan for a Sustainable Coast

COASTAL PROTECTION AND **RESTORATION AUTHORITY BOARD MEMBERS**

Johnny Bradberry Governor's Executive Assistant for Coastal Activities

Thomas Harris Secretary, Louisiana Department of Natural Resources Keith Lovell, Designee

Dr. Shawn Wilson Secretary, Louisiana Department of Transportation and Development Janice Williams, Designee

Jack Montoucet Secretary, Louisiana Department of Wildlife and Fisheries

Dr. Chuck Brown Secretary, Louisiana Department of Environmental Quality

Don Pierson Secretary, Louisiana Department of Economic Development Mandi Mitchell, Designee

Mike Strain Commissioner, Louisiana Department of Agriculture and Forestry Brad Spicer, Designee

Jay Dardenne Commissioner, Louisiana Division of Administration Barbara Goodson, Designee

R. King Milling Chair, Governor's Advisory Commission on Coastal Protection, Restoration and Conservation

James Waskom Director, Governor's Office of Homeland Security and **Emergency Preparedness**

Jim Donelon Nedra Davis, Designee

Calvin Mackie Representative East of the Atchafalaya River

Jimmy Cantrelle Lafourche Parish President

Steve C. Wilson Pontchartrain Levee District Representative East of the Atchafalaya River

Windell A. Curole South Lafourche Levee District Representative East of the Atchafalaya River

Guy McInnis St. Bernard Parish President Representative East of the Atchafalaya River

William (Bill) Hidalgo St. Mary Levee District Representative West of the Atchafalaya River

Laurie Cormier Representative West of the Atchafalaya River

Senator Norby Chabert, Ex-officio Designee of Senate President John Alario

Representative Tanner Magee, Ex-officio Designee of Speaker of the House Taylor Barras

Commissioner, Louisiana Department of Insurance

Representative East of the Atchafalaya River

CONTENTS















APPENDICES

Appendix A Project Definition

Appendix B People and the Landscape

Appendix C Modeling

Appendix D Planning Tool

Appendix E Flood Risk and Resilience Program Framework

Appendix F Adaptive Management

Appendix G Outreach and Engagement

Appendices for Louisiana's Comprehensive Master Plan for a Sustainable Coast are available at coastal.la.gov

INVESTING IN OUR FUTURE


BUILDING A COASTAL PROTECTION AND RESTORATION STRATEGY FOR THE NEXT 50 YEARS





EXECUTIVE **SUMMARY**

- 1. CLARITY OF FOCUS
- 2. PROGRESS ON THE GROUND
- 3. DEVELOPING THE MASTER PLAN
- 4. 2017 COASTAL MASTER PLAN
- **5. IMPLEMENTATION** STRATEGY
- 6. LOOKING TO THE FUTURE



EXECUTIVE SUMMARY

- INTRODUCTION
- A CHANGING LANDSCAPE
- THE WORKING COAST
- 2017 COASTAL MASTER PLAN
- WHAT THE PLAN DELIVERS
- MASTER PLAN DATA VIEWER

Photo courtesy of Lindsey Janies Photography **Delacroix, LA**

• PROGRESS ON THE GROUND • FLOOD RISK TO OUR COMMUNITIES



INTRODUCTION

BUILDING ON OUR COMMITMENT TO PROTECT AND RESTORE OUR COAST

Louisiana's coast is a precious natural, economic, and cultural resource. It is an area rich in ecological abundance that supports world-class commercial and recreational fisheries and is home to an array of waterfowl, migratory birds, reptiles, and amphibians. It is an area that maintains five of the top 12 ports (by cargo volume) in the United States. It is a major energy supplier of our nation's oil and natural gas. Above all, the Louisiana coast is home to more than 2 million people – nearly half of the state's population. Our people have a deep and abiding love for their coast and a rich cultural heritage closely connected to the land and water.

This complex and fragile ecosystem is disappearing at an alarming rate. Between 1932 and 2010, Louisiana's coast lost more than 1,800 square miles of land. From 2004 through 2008 alone, more than 300 square miles of marshland were lost to Hurricanes Katrina, Rita, Gustav, and Ike.¹ The major causes of this land loss include the effects of climate change, sea level rise, subsidence, hurricanes, storm surges, disconnection of the Mississippi River from coastal marshes, and human impacts.

The 2017 Coastal Master Plan sets an ambitious path to respond to the loss of our coastal land and the threats from storm surge events. The master plan, in its purest sense, is a list of projects that build or maintain land and reduce risk to our communities. Because the funding for all of those projects is not available now, the master plan identifies a long-term program of construction, operations and maintenance, and adaptive management that is guided by a robust and continuous planning process, to be implemented as funds become available, much like the Federal Highway or the Mississippi River and Tributaries Systems. For the 2017 Coastal Master Plan, we built on the commitment and knowledge gained from the previous master plans. We used the best available science and engineering to prioritize and sequence projects for implementation. We made it a priority to engage our coastal stakeholders and communities in the planning process, because, in the end, they are part of the solution and the most important reason for preserving this national treasure that is coastal Louisiana.





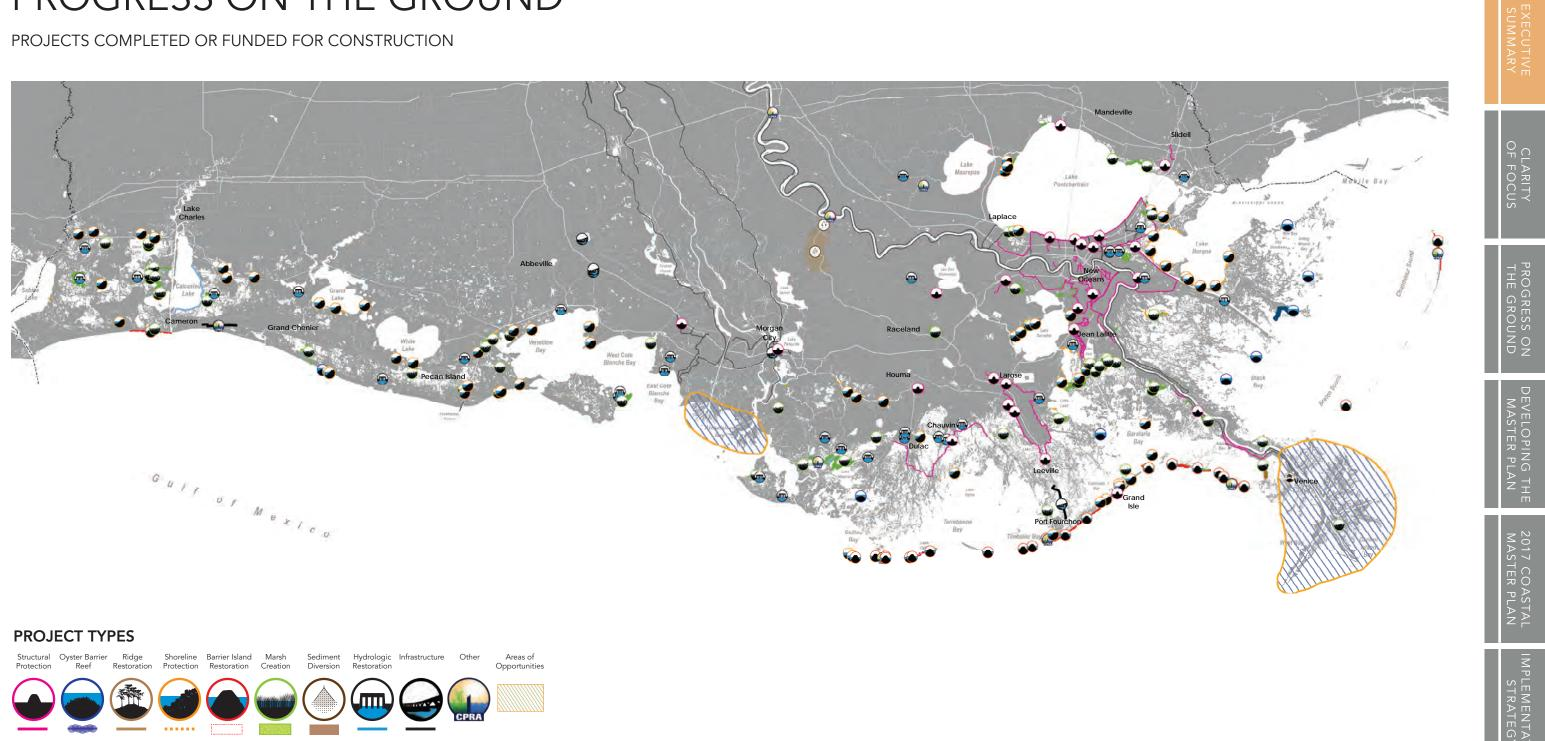
Photo courtesy of Louisiana Sea Grant

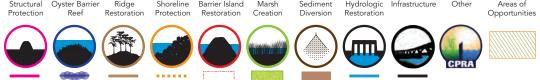
OUR TIE TO THE LAND



While coastal Louisiana provides the state, region, and nation with important natural resources, here the greatest assets are not oil and gas, fisheries, or sugar cane, but the people.

PROGRESS ON THE GROUND





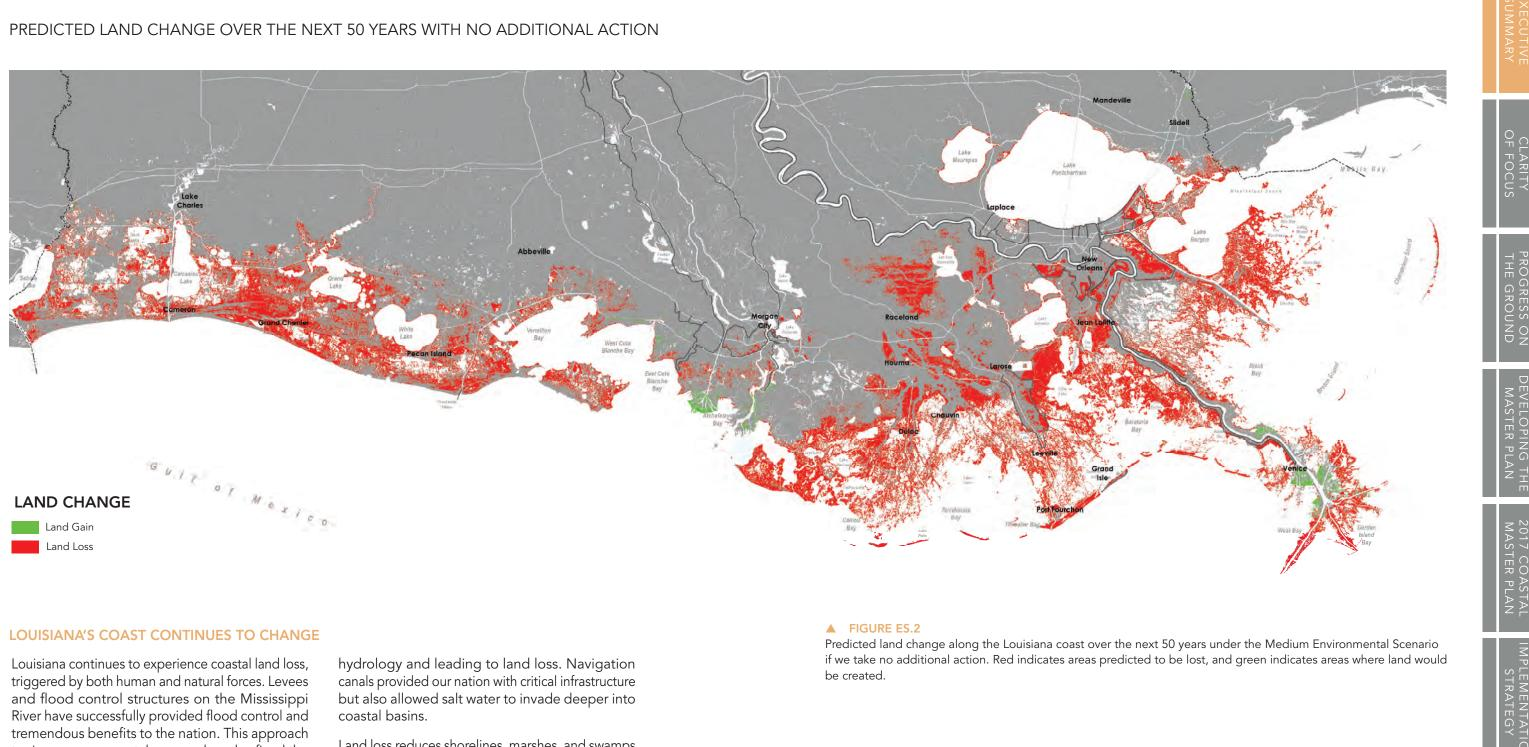
▲ FIGURE ES.1

Projects completed or funded for construction. Structural protection levee segments depicted here represent only those segments that have been built or are funded for construction. Land conservation and vegetative planting and bank stabilization projects are not depicted.

SINCE 2007, WE HAVE COMPLETED OR FUNDED FOR **CONSTRUCTION A TOTAL OF 135 PROJECTS, RESULTING IN** OVER 36,000 ACRES OF LAND BENEFITED, 282 MILES OF LEVEE **IMPROVEMENTS, AND OVER 60 MILES OF BARRIER ISLANDS AND** BERMS CONSTRUCTED OR UNDER CONSTRUCTION.



A CHANGING LANDSCAPE



to river management, however, has also fixed the channel of the Mississippi River and tributaries within its banks, depriving the broader coastal ecosystem of the freshwater, sediment, and nutrients it needs to survive and thrive. Dredging canals for energy exploration and pipelines provided our nation with critical energy supplies, but these activities also took a toll on the landscape, altering wetland

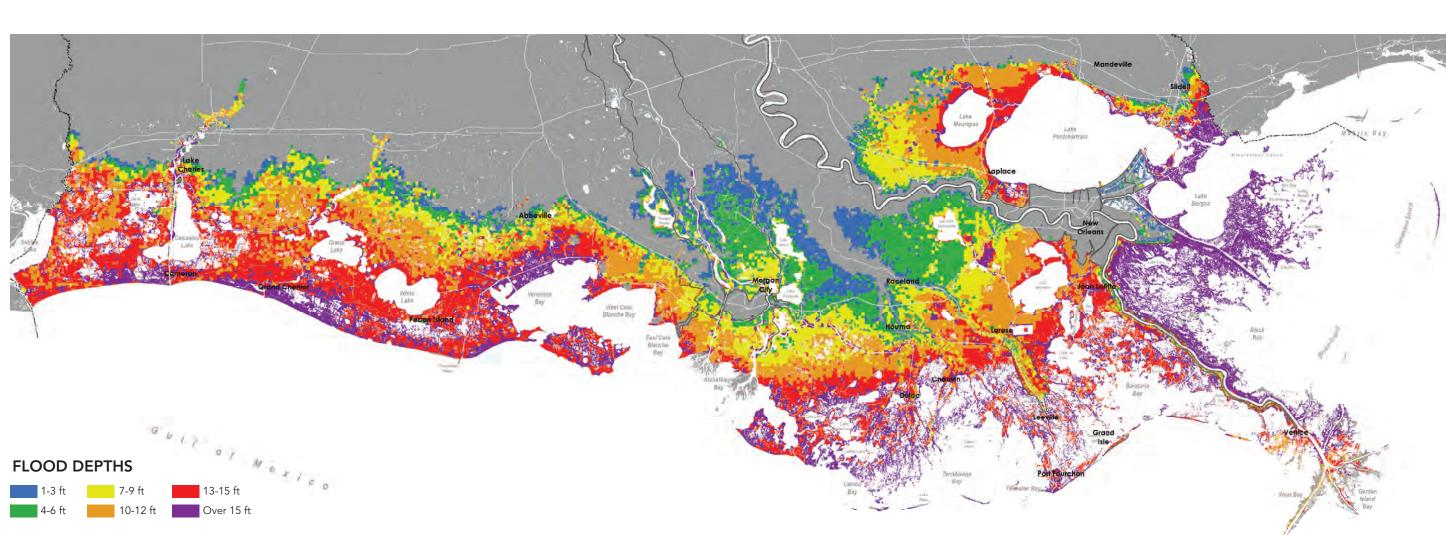
Land loss reduces shorelines, marshes, and swamps that are a vital barrier and our first line of defense against storm surge and flooding. Coastal flooding has become an all too common occurrence due to powerful storm surges associated with tropical events made worse over the years by subsidence, sea level rise, and coastal land loss.

2,250 SQUARE MILES COULD BE LOST IF WE TAKE NO ADDITIONAL ACTION OVER THE NEXT 50 YEARS.



FLOOD RISK TO OUR COMMUNITIES

PREDICTED FUTURE RISK FROM A 100-YEAR FLOOD EVENT WITH NO ADDITIONAL ACTION



LOUISIANA IS DEVELOPING A BLUEPRINT FOR SUCCESS

In response to continued land loss and increasing flood risk and to improve the sustainability of our coastal landscape, communities, and economic future, Louisiana relies on the master plan process to identify and implement robust solutions to counter and address known and anticipated threats. Working in partnership with our local, state, regional, and federal partners, we are building our future together.

The intrinsic value of our coast as home to millions of people, critical infrastructure, and acres of vibrant natural habitats make our coast one of the nation's most unique and valuable landscapes. The challenges we have overcome and continue to face highlight the importance of funding and

implementing strategic measures to reduce and mitigate risk and to improve the sustainability of the coast. By doing so, we improve the resilience of our economies, increase protection for Louisiana homes and businesses, improve the health of our coastal ecosystem, and support the future of our unique culture and communities.

The master plan approach that was implemented with our first plan in 2007 and the technical tools we have developed can be used as a framework to assist other coastal regions, such as Miami, New York, and North Carolina's Outer Banks, that are working to develop and implement adaptation strategies.

▲ FIGURE ES.3

Estimated flood depths for a 100-year flood 50 years from now under the Medium Environmental Scenario with a degraded landscape and no additional flood protection.



Photo courtesy of Louisiana Sea Grant

OUR CHALLENGES



THE WORKING COAST

VALUING A NATIONAL TREASURE

COASTAL INVESTMENTS HAVE NATIONAL SIGNIFICANCE

There is a substantial amount of documentation describing what Louisiana's coast provides the region and country through its ports, natural habitat for birds and other wildlife, and protection for oil and gas infrastructure.

What sets our statistics apart from other coastal areas? Experts have tried various ways to put a value on Louisiana's coast, but it is likely that our numbers understate what coastal Louisiana offers the nation. We do not always have data that captures these benefits. In addition, when assessing the value of this highly managed, intensively used landscape, we need to examine everything from the economic output of oil and gas pipelines to the value of supporting more than 5 million migratory waterfowl.² Doing so is complicated and tends to undervalue the combined effect of having so many different assets compressed into a single region.

One of the ways researchers assign value to natural systems is by considering what are known as ecosystem services, meaning the benefits that the environment provides to people. In Louisiana, these benefits range from oyster and shrimp fisheries, to flood reduction, to nature-based tourism. In 2010, seven independent researchers examined the coast's provision of ecosystem services. Their report stated that the Mississippi River Delta provides at least \$12 billion to \$47 billion in benefits to people each year. If this natural capital were treated like an economic asset, its total economic benefit to the nation would be \$330 billion to \$1.3 trillion per year. Over a 100-year period, the value of the coast's ecological services alone would be between \$237 billion and \$4.7 trillion.³ The researchers note that many data gaps remain in our understanding of what Louisiana's coast provides. As we learn more, our appreciation for the coast's value will likely increase significantly.



Photo courtesy of Louisiana Sea Grant Fishing for menhaden near Venice, LA

This is our home. Our actions over the next two decades will decide whether Louisiana's coast survives. The decisions are not easy. They require us to change some of the things we do now, but these decisions are ours to make, together. We know the coast is changing in increasingly drastic ways. We have a choice to make. Can we embrace the need to change and adapt, despite the difficulty? Can we keep listening, talking, and learning from each other about the best way to proceed? The people of coastal Louisiana have been adapting for generations to the land, water, and resources available across our working coast. Their strength and fortitude is part of their cultural heritage, and their willingness to adapt now gives us great cause for hope.

In view of rising seas and the migration of people away from Louisiana's southernmost parishes, some have asked, "Why not just give up on Louisiana's coast?" The answer is simple: our combination of resources and geography is found nowhere else on earth. The delta of one of the world's great rivers, vast resources, and wetland habitats - these things are all here in coastal Louisiana, and they are worth celebrating and protecting.

In fact, the region is growing and jobs are being created because the country needs what flows from Louisiana's coast. Our transportation and energy hubs cannot be replicated anywhere else, nor can our world-renowned culture. Our efforts to protect these assets through science-based coastal planning has spurred new investment and innovation. As long as people need what our coast provides, we will be here in coastal Louisiana making the working coast our home.

AT THE FOREFRONT OF SCIENCE AND INNOVATION

OUR HOME, OUR FUTURE



Together, the Louisiana coast and the Mississippi River create billions in economic value.^{4,5,6,7,8,9}



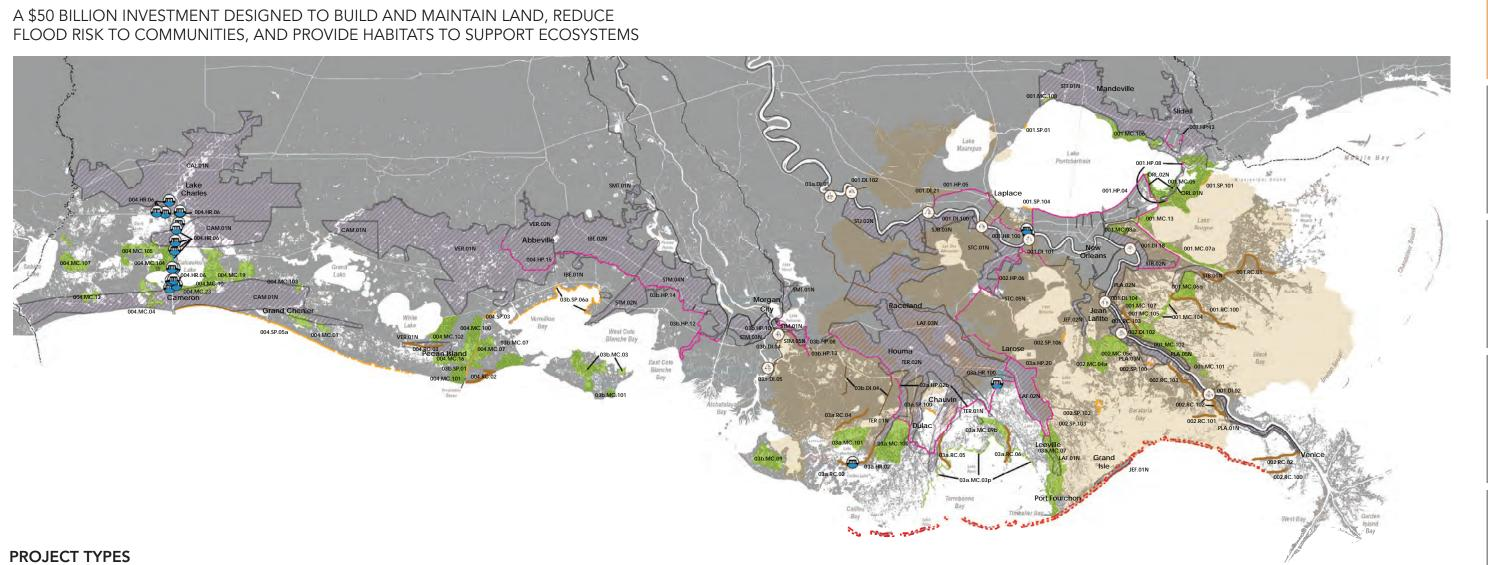
Photo courtesy of Louisiana Sea Grant Barge and ship traffic transporting export cargo on the Mississippi River in the Port of New Orleans, New Orleans, LA

Louisiana's wetlands protect valuable infrastructure petrochemical products, north to U.S. producers or from storm surge and flooding. These assets south to international markets. In 2015, Louisiana include fisheries, oil and gas pipelines, petroleum had the highest commercial fishing landings in reserves, and the Henry Hub (a national distribution the lower 48 states (over 1 billion pounds).⁵ This point for natural gas). The Mississippi River and abundance is only possible because our coastal related ports and navigation channels provide the wetlands provide habitats for these species at conduits for sending goods, such as bulk cargo and varying stages in their lives.

COASTAL LOUISIANA'S CONTRIBUTION TO THE NATION'S ECONOMY RUNS INTO THE HUNDREDS OF BILLIONS OF DOLLARS EACH YEAR, AND OUR COASTAL WETLANDS ARE **CENTRAL TO THESE CONTRIBUTIONS. FROM AN ECONOMIC** STANDPOINT ALONE, RESTORING THE WETLANDS MAKES SENSE. WHETHER YOU LOOK AT IT FROM THE VANTAGE POINT OF AN ECONOMIST, AN ECOLOGIST, OR A COASTAL RESIDENT, THE VALUE OF THE LANDSCAPE IS CLEAR.

EXECUTIVE SUMMARY
CLARITY OF FOCUS
PROGRESS ON THE GROUND
DEVELOPING THE MASTER PLAN
2017 COASTAL MASTER PLAN
IMPLEMENTATION STRATEGY
LOOKING TO THE FUTURE

2017 COASTAL MASTER PLAN





Note: Small-scale hydrologic restoration and oyster reef/living shoreline projects are included programmatically in the 2017 Coastal Master Plan. Consistency of individual projects will be determined on a case by case basis.

2017 COASTAL MASTER PLAN PROJECTS

The plan includes 124 projects that build or maintain more than 800 square miles of land and reduce expected damage by \$8.3 billion annually by year 50, which equates to more than \$150 billion over the next 50 years, and are expected to pay for themselves three times over the course of implementing the plan.

The diversity of projects reflects the need to use all tools available to us, and to construct projects that build land and reduce risk in the near term, while also investing in projects like sediment diversions and structural protection projects that provide long-term benefits.

▲ FIGURE ES.5

The 2017 Coastal Master Plan includes 79 restoration, 13 structural protection, and 32 nonstructural risk reduction projects that will be implemented throughout coastal Louisiana. Restoration projects build or maintain land and support productive habitat for commercially and recreationally important activities coast wide. Structural protection projects reduce flood risk by acting as physical barriers against storm surge. Nonstructural risk reduction projects elevate and floodproof buildings and help property owners prepare for flooding or move out of areas of high flood risk.

TO MORE THAN \$150 BILLION OVER THE NEXT 50 YEARS.

THE PLAN INCLUDES 124 PROJECTS THAT BUILD OR MAINTAIN MORE THAN 800 SQUARE MILES OF LAND AND REDUCE EXPECTED DAMAGE BY \$8.3 BILLION ANNUALLY BY YEAR 50, WHICH EQUATES

LOOKING THE FUTU

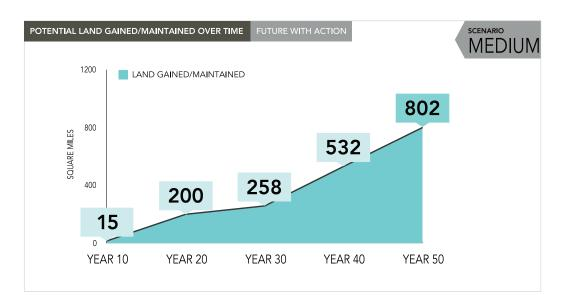
WHAT THE PLAN DELIVERS

BUILDING AND MAINTAINING LAND AND REDUCING FLOOD RISK

- The plan dedicates nearly \$18 billion to marsh creation using dredged material, \$5 billion to sediment diversions, and more than \$2 billion to other types of restoration projects - providing land building benefits of more than 800 square miles, compared to a Future Without Action.
- The plan dedicates \$19 billion for structural protection and \$6 billion for nonstructural risk reduction; these projects will reduce expected annual damage by \$8.3 billion by year 50 as compared to Future Without Action and are expected to pay for themselves three times over the course of implementing the plan.
- We know our risk will increase into the future, but through a combination of structural and • nonstructural risk reduction projects, we estimate that we can reduce the expected annual damage we would face from storm surge by more than 75% for the Houma, Slidell, Franklin and Charenton, Edgard, Kenner and Metairie, and Garyville regions, and by more than 90% for the Ama, Laplace and Reserve, Hahnville and Luling, Montz, Donaldsonville, Convent, Vacherie, Larose and Golden Meadow, Morgan City, Abbeville and Delcambre, and Iberia regions.
- The Flood Risk and Resilience Program focuses on proactive investments to make our • communities more resilient. It recommends floodproofing more than 1,400 structures, elevating more than 22,400 structures, and the acquisition of approximately 2,400 structures in areas that are most at risk.

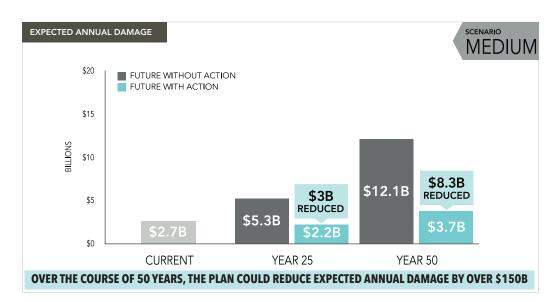


Photo courtesy of Lindsey Janies Photography By increasing flood protection and building or maintaining land, the plan supports coastal industries, their infrastructure, and the workforce they depend on. Above: Bayou Dupont Sediment **Delivery – Marsh Creation Increment 3**



▲ FIGURE ES.6

By the end of 50 years, restoration projects in the 2017 Coastal Master Plan have the potential to create or maintain approximately 800 square miles of land under the Medium Environmental Scenario as compared to a Future Without Action. The land building benefits provided by many of the restoration projects will continue beyond 50 years. These long-term benefits will support the key issues affecting people in and around Louisiana's coast for generations to come.



▲ FIGURE ES.7

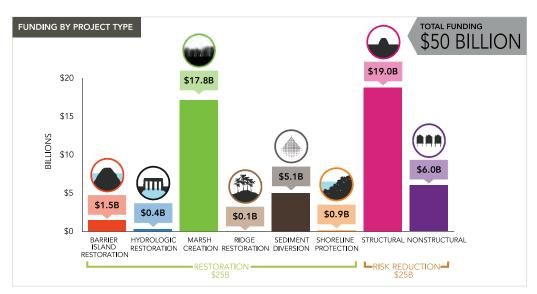
Projects in the 2017 Coastal Master Plan will reduce expected annual damage from flooding by \$8.3 billion throughout Louisiana's coast. Expected annual damage, expressed in dollars, represents the average direct economic damage projected to result from a storm surge flooding event in any given year, taking into account both the expected damage and the overall chance of a storm occurring.



PROTECTING AND RESTORING LOUISIANA'S COAST MAKES SENSE ON ITS OWN MERITS, BUT ACTION AT THE SCALE RECOMMENDED IN THE MASTER PLAN WILL DO MORE THAN DEFEND OUR WAY OF LIFE. BY REBUILDING WETLANDS AND PROTECTING COMMUNITIES FROM FLOODING, WE CAN CREATE NEW JOBS, SPUR SECTORS OF INNOVATION, AND STRENGTHEN OUR STATE AND NATIONAL ECONOMY.

Photo courtesy of Louisiana Sea Grant Kayaking in cypress swamp

- The ecosystem benefits provided by the plan will support commercial and recreational fisheries and wildlife coast wide, along with other ecosystem outcomes that benefit our communities.
- The plan improves coast wide habitat for wild crawfish, largemouth bass, alligator, and mottled duck, as compared to Future Without Action conditions.
- The plan results in increased suitable habitat coast wide for species like adult bay anchovy and spotted seatrout, small juvenile white and brown shrimp, oyster, and green-winged teal, as compared to initial conditions, but reduced suitable habitat as compared to Future Without Action conditions at year 50.
- The plan results in similar coast wide suitable habitat for blue crabs, juvenile gulf menhaden, and gadwall at year 50 when compared to initial or Future Without Action conditions.
- The plan provides a blueprint for action that is consistent with and supportive of other efforts like the Mabus Report, the Gulf Coast Ecosystem Restoration Task Force's Regional Ecosystem Restoration Strategy, the Resources and Ecosystems Sustainability, Tourist Opportunities, and Revived Economies of the Gulf Coast States (RESTORE) Act multi-year implementation plan, the Natural Resource Damage Assessment Programmatic Damage Assessment and Restoration Plan, and the mission of the National Fish and Wildlife Foundation. Additionally, the plan well positions Louisiana for continued state and federal investment.
- The plan provides tremendous economic development opportunities for Louisiana and its citizens. Our investment in coastal research has spurred the growth of related fields. For example, learning to live with water is central to our wetland restoration and flood risk reduction strategies. The state's interest in this subject has created a welcoming business climate for water managers who help communities reduce flooding and promote effective water management strategies.



▲ FIGURE ES.8

material and sediment diversion projects, both of which will provide land building benefits for areas in dire need. The diversity of projects reflects the need to use all tools available to us, and to construct projects that build land and reduce risk in the near term while also investing in projects like sediment diversions and structural protection projects that provide long-term benefits.



The 2017 Coastal Master Plan includes the nation's largest investment in marsh creation using dredged

MASTER PLAN DATA VIEWER

CONNECTING CITIZENS WITH INFORMATION AND MASTER PLAN PROJECTS

The Coastal Protection and Restoration Authority (CPRA) has made public access to information a priority and has provided access through its Master Plan Data Viewer. This interactive tool enables coastal Louisiana residents to view potential flood risk to their community or property over time as well as land loss projections and various socio-economic factors across the coast. The Master Plan Data Viewer also provides updated information on the implementation of projects to enable citizens to stay connected with our progress. The Master Plan Data Viewer encourages flood risk awareness and promotes access to resources that can help communities reduce their flood risk.

MASTER PLAN DATA VIEWER



▲ FIGURE ES.9

Learn more about how flood risk impacts communities today and in the future, as well as how to make your community safer and more resilient. The Master Plan Data Viewer integrates and displays the results from the master plan along with additional coast wide data that allow for a broad examination of how flood risk impacts communities.




isit the Master Plan Data Viewer at http://cims.coastal.louisiana.gov/masterplan/



Community conversation photo courtesy of CPRA

TALK TO US



Chapter 1 CLARITY OF FOCUS

Photo courtesy of Louisiana Sea Grant Louisiana Fisheries Forward shrimp boat

• OUR TREASURED COAST • OUR STRONG NATIONAL TIES • WHAT'S NEW IN 2017 • OUR COMMITMENT

OUR TREASURED COAST

LOUISIANA'S COAST - A PRECIOUS NATURAL, CULTURAL, AND ECONOMIC RESOURCE



Photo courtesy of Louisiana Sea Grant Menhaden fishing boat near South Plaquemines

Our coast is home to more than 2 million people. Whether they are new to Louisiana or have family histories that go back generations, these coastal residents enjoy a unique quality of life. Maybe it is the interplay of land, water, and culture that makes living in south Louisiana so special. As anyone who has seen it can attest, the landscape that frames our communities is one of a kind.

Louisiana's wetlands protect us from storm surge and filter pollutants from water. But beyond these functions, the wetlands shape the way people live. Partly it is the wetlands' sheer size; they account for about half of all coastal marsh in the United States.¹⁰ This abundance offers both beauty and resources to those who live nearby. Many coastal residents are skilled in fishing, hunting, and boating. Their talents spring from long-held traditions and lifetimes of enjoying Louisiana's version of the great outdoors.

People around the world want to share this experience. That's why Louisiana is the nation's top recreational fishing destination, generating over \$3.1 billion each year and supporting 34,000 local jobs.¹¹ Visitors want to see the marsh grass stretching to the horizon; they want to canoe through a swamp decked with Spanish moss. When they do, they see a landscape legend up close.

The vastness of Louisiana's wetlands encompasses many different kinds of habitat. This means that


birds, fish, and mammals depend on the wetlands as much as humans do. Our wetlands and estuaries support breeding, spawning, feeding, and nursery habitat for many fish species. The very same marshes provide winter habitat for more than 5 million migratory waterfowl – an astonishing 20% of the entire North American continent's water bird population. Millions of other migratory birds use the marshes as stopover habitat. Some are considered Species of Greatest Conservation Need. Almost a third of the species so classified depend on Louisiana wetlands for their continued survival.²

Louisiana's commercial fishing industry is the nation's #1 provider of shrimp, oysters, blue crabs, crawfish, alligators.¹³ The industry produces 25% of all seafood in the United States¹⁰ and generates \$2.4 billion in economic benefits and over 26,300 local jobs.¹¹

From hunting and fishing to nature trails and swamp treks, Louisiana's coast draws recreation enthusiasts from far and wide, annually contributing more than \$400 million to the state's economy.¹⁰



Photo courtesy of iStock



OUR STRONG NATIONAL TIES

LOUISIANA'S WORKING COAST IS VITAL TO THE NATIONAL ECONOMY

Coastal Louisiana has strong ties to the entire nation and provides an extensive transportation system for commodity flows to the entire world. Its historic and strategic location at the mouth of the Mississippi River, coupled with the Gulf Intracoastal Waterway and extensive pipeline infrastructure, make Louisiana the #1 export state in the nation. The working coast annually sends more than \$120 billion in goods to the rest of the United States and exports \$36.2 billion internationally.¹⁰ The coast also supports infrastructure that supplies 23% of the nation's waterborne commerce⁵ and 29% (by weight) of the continental U.S. commercial fisheries landings.¹⁴

Although Louisiana has been hit hard by the downturn in the oil and gas industries over the past few years, the state remains a key player in the U.S. petrochemical industry. Louisiana produces 25% of the nation's petrochemicals, which have averaged over \$17 billion in foreign chemical exports in the past 4 years.¹⁵ Louisiana's 18 petroleum refineries are only second in the nation to Texas in both total and operating capacity, producing over 3.3 million barrels per day.¹⁶ Of the annual \$747 billion in national refined petroleum production, \$71 billion (9.5% of all national production) is attributable to coastal Louisiana.¹⁰ Louisiana's 19 natural gas storage facilities have the third largest working gas capacity in the nation.¹⁷ In 2016, the first liquefied natural gas export facility in the lower 48 states opened in Cameron Parish with additional facilities

The working coast annually sends more than \$120 billion in goods and services to the rest of the U.S. and exports \$36.2 billion internationally.¹⁰



Photo courtesy of Louisiana Sea Grant

expected to come online in 2017, building an even greater share of the global marketplace.¹⁸ Additionally, half of the U.S. Strategic Petroleum Reserves, the largest emergency fuel storage of oil in the world, is stored right here in Louisiana.^{16,18}

Coastal Louisiana has taken an unprecedented approach to tackling flood risk reduction, coastal restoration, and urban water management - and in doing so, catalyzed the development of a burgeoning water management and business sector dedicated to improving flood protection and water quality. Louisiana has created exportable expertise that uniquely positions its water management sector to compete for private and government water management jobs nationally and globally.⁴

The water management sector (which includes construction products and services as well as business services, such as surveying, planning, engineering, and design) employs more than 30,350 workers in coastal Louisiana and is projected to grow 23% over the next 10 years that's more than 13,600 projected job openings. By the year 2025, job openings for occupations in both water management and energy will reach 24,200.4

Additionally, Louisiana actively cultivates an ideal business climate for international trade, fisheries, tourism and cultural heritage, energy, petrochemicals, plastics, aerospace, advanced manufacturing, digital media, biosciences, emerging environmental products and services, and many other emerging industries.¹⁹ The payoffs are clear: in 2015, Louisiana was named a Top 10 Business Climate in five national rankings published by international location marketing firm DCI and several economic development, business facilities, chief executive, and site selection magazines.

Louisiana's coastal habitats directly affect the health and biodiversity of the entire gulf region. In fact, the federal Gulf Coast Ecosystem Restoration **Council recognizes** our coast as integral to restoring the health and resilience of the entire Gulf of Mexico ecosystem.




Photo courtesy of iStock

NOWHERE IN THE NATION IS THERE A REGION THAT SIMULTANEOUSLY OFFERS GLOBALLY IMPORTANT HABITAT AND THE BREADTH OF ECONOMIC ASSETS AND HUMAN CAPITAL FOUND IN COASTAL LOUISIANA.

DISRUPTION TO THE NATIONAL **ECONOMY**

and international transportation in coastal Louisiana put between \$5.8 billion and \$7.4 billion in \$8.7 billion and \$51.5 billion, and increased disruption to economic more, Louisiana is committed

PROGRESS ON THE GROUND LOOKING TO

WHAT'S NEW IN 2017


LOUISIANA IS FOCUSED ON PROJECTS THAT BUILD LAND AND REDUCE RISK, WHILE BALANCING DIVERSE OBJECTIVES

The master plan provides an ambitious path to implement effective projects. Developed using the best available science and engineering, the 2017 Coastal Master Plan moves us toward our collective goals of reducing economic losses to homes and business from storm surge based flooding, promoting sustainable ecosystems, providing habitats for a variety of commercial and recreational activities coast wide, strengthening communities, and supporting businesses and industry. In providing a clear path forward, the 2017 Coastal Master Plan builds on past planning efforts from the 2007 and 2012 master plans and incorporates a keener focus on communities and flood resilience, new ideas and information, improved science and analysis, and expanded stakeholder engagement.

AN EMPHASIS ON COMMUNITIES

The goals of coastal restoration and risk reduction ultimately support the people who live and work in coastal Louisiana. More than ever, the 2017 Coastal Master Plan places a greater focus on our coastal communities. It is important to understand the cost of continued land loss and the potential effects of protection and restoration projects on local communities, local businesses, and regional and national economies. This plan weaves together the story of our coast, reflecting on past efforts while steadily moving forward to protect Louisiana's coastal communities.

How does our master plan relate to Louisiana's coastal residents? Appendix B, People and the Landscape, discusses issues of special relevance to people who live and work in coastal Louisiana, with emphasis on explaining the implications of rising sea levels, land loss, insurance issues, population shifts, and new economic opportunities.



FOCUS ON FLOOD **RISK REDUCTION AND** RESILIENCE

Using all the tools available to reduce communities' flood risk, different types of nonstructural options were explored and policies were refined to help communities become more resilient. As a result, this plan presents a detailed path forward for nonstructural project recommendations, implementation procedures, and policy recommendations. The plan presents a multitude of projects that help to achieve our collective goal of reducing flood risk while increasing our resiliency.

The 2017 Coastal Master Plan considers an array of new project ideas not evaluated in 2012, most of which were submitted from across the coast by stakeholders. The result captured local knowledge of areas and problems and broadened transparency and inclusiveness.

The 2012 Coastal Master Plan was developed using state-of-theart analysis, and the 2017 effort builds upon this. The improved project evaluation process reflects a deeper understanding of Louisiana's current coastal environment and the changes expected over the next 50 years. More advanced modeling tools were used to evaluate the projects considered for the 2017 plan. A larger geographic area and a wider range of ecosystem outcomes were incorporated, including additional fish and wildlife species. The spatial details of hydrology and flood risk models were increased. Altogether, these efforts establish a solid scientific and technical foundation for the plan now and in the years to come.

The 2017 Coastal Master Plan builds upon existing partnerships. Input was gathered from a diverse range of coastal stakeholders and extensive dialogue with the public. These partnerships include a coastal stakeholder advisory group as well as focus groups that represent Louisiana's coastal communities, landowners, and commercial activities (fisheries, navigation, energy, and industry). The Coastal Protection and Restoration Authority (CPRA) is also coordinating closely with key groups, such as floodplain managers, hazard mitigation specialists, other state agencies, and non-governmental organizations (NGOs). CPRA continues to reach out to the public in new ways to better share and receive information related to the changing landscape, a community's flood risk, and the solutions to create a more resilient and sustainable coast. In the end, these outreach efforts have strengthened the collaborative spirit, lending to the robust offering of projects in the 2017 Coastal Master Plan that will support our ecosystem and reduce risk for communities and vital economic and cultural resources.

The 2017 Coastal Master Plan is more than just a plan. It is the guiding document of the state's collective efforts to maintain and restore the coast, built on a solid foundation of science and engineering. The master plan is not intended to provide any guarantees about the future, but rather it provides clarity and focus that enables Louisiana to build and implement projects that are the most effective investments for building land and reducing risk. In keeping with the mandate of the legislation that established CPRA, the 2017 Coastal Master Plan sets forth a comprehensive approach that integrates planning for the protection of our communities with planning for the environment to address the needs of the whole coastal system. This plan lays forth the bold strategies that are needed to respond to our ongoing coastal crisis.

NEW IDEAS AND INFORMATION

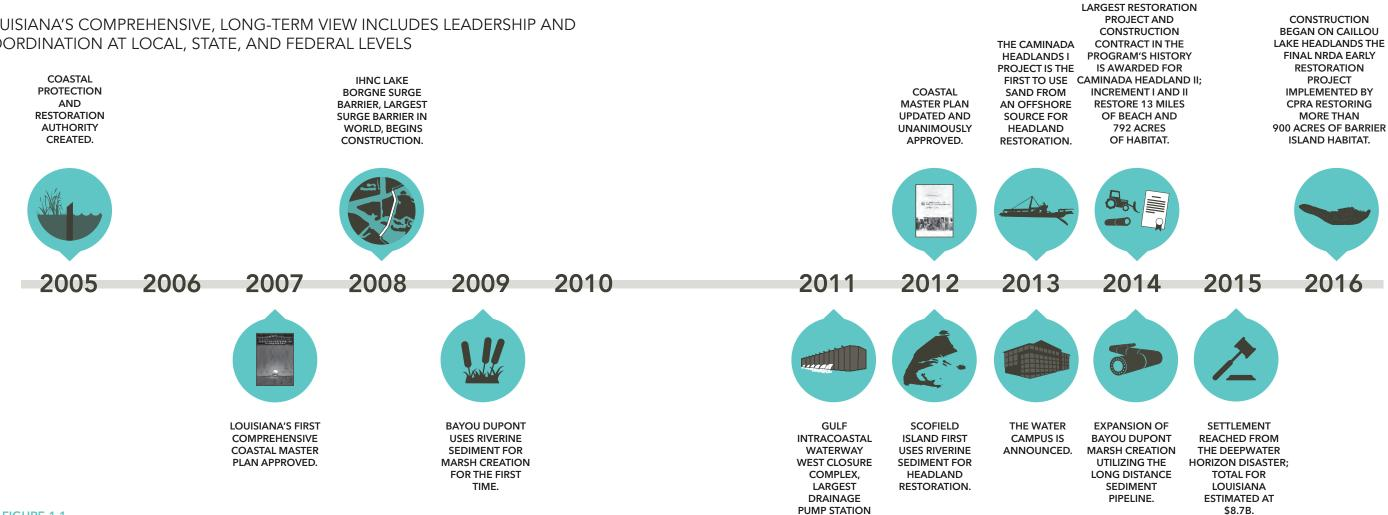
IMPROVED ANALYSIS

EXPANDED PARTNERSHIPS AND **COLLABORATION**



OUR COMMITMENT

LOUISIANA'S COMPREHENSIVE, LONG-TERM VIEW INCLUDES LEADERSHIP AND COORDINATION AT LOCAL, STATE, AND FEDERAL LEVELS



IN THE WORLD,

COMPLETED.

▲ FIGURE 1.1

Since the first master plan was approved in 2007, CPRA and its partners have worked to make comprehensive protection and restoration a reality.

COMMITMENT TO FINDING SOLUTIONS

In 2005, following Hurricanes Katrina and Rita, the Louisiana Legislature established CPRA and set in motion the creation of a comprehensive master plan for our coast that would be updated every five years with the best available information, and a fiscal annual plan that details the funding and implementation schedules for projects.

Much has changed over the past decade - additional hurricanes have ravaged our coast; we experienced the Deepwater Horizon Oil Spill, the worst environmental disaster in the history of our country; new funding sources are now available; and sea level rise projections have dramatically increased. What has not changed is the state's commitment to identify and prioritize projects that build and maintain land and reduce risk to our communities while balancing the diverse objectives of the master plan -

provide flood protection, use natural processes, provide habitat for commercial and recreational activities, sustain our unique cultural heritage, and support our working coast. That groundwork was laid in 2007, refined and focused in 2012, and for 2017, we are building on those previous efforts to make sure our available funding is invested in projects that pay off now and also provide hope for our children and grandchildren.

Our Long-Term View. The master plan is focused on a long-term view and is a vehicle for coordinating Louisiana's local, state, and federal level responses to land loss and potential threats from hurricanes and storm surge events. The master plan provides a list of projects that build/maintain land and reduce risk to our communities that will be refined, planned, engineered and designed, constructed, operated, and monitored.

Because the funding for all of the projects is not have established and the technical tools we have available now, the master plan identifies a longbuilt to develop our master plan can be used as term program of these activities that is guided by a framework to assist places like New York City, a robust and continuous planning process to be Miami, North Carolina's Outer Banks, and the San implemented as funds become available, much like Francisco Bay Delta, to name a few, as they work the Federal Highway or the Mississippi River and to develop and implement adaptation strategies Tributaries Systems. Additionally, these projects specific to their coastal regions. are not an all-or-nothing investment. That is, by Our Mission. CPRA's mandate is to develop, implement, and enforce a comprehensive protection and restoration master plan for coastal Louisiana. In partnership with all levels of government (including local levee districts) and other stakeholders, CPRA

implementing high-priority projects that improve long-term sustainability of other projects, CPRA is ensuring a solid foundation for the future investments in the coast, regardless of when those investments are made. is working to ensure that the Louisiana coast Louisiana is not alone. If the latest "worst-case" supports our communities, the nation's critical scenarios for sea level rise produced by the energy infrastructure, and our bountiful natural scientific organizations participating in the United resources for generations to come by securing States' National Climate Assessment prove to be funding, improving flood risk reduction, and creating accurate, then coastal communities around the and maintaining coastal wetlands and important world will face tremendous risks. The approach we fish and wildlife habitat.



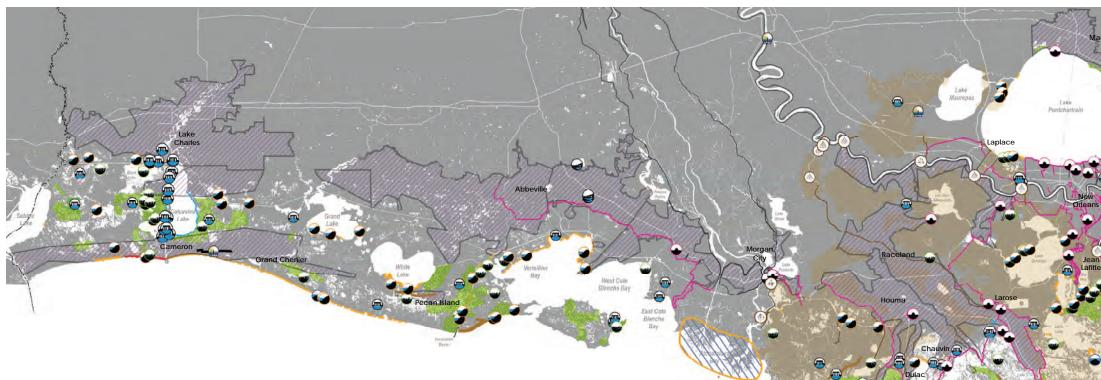
Chapter 2 PROGRESS ON THE GROUND

Photo courtesy of CPRA Gulf Intracoastal Waterway West Closure Complex Sector Gate and Pumps

• PAST, PRESENT & FUTURE WORK PROJECTS UNDERWAY

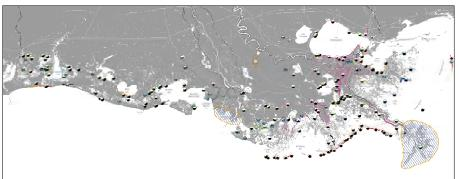
PAST, PRESENT & FUTURE WORK

COMPLETED, ONGOING, AND FUTURE PROJECTS

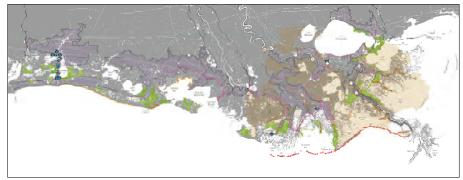


CONSTRUCTED, UNDERWAY, AND FUNDED PROJECTS

▲ FIGURE 2.1



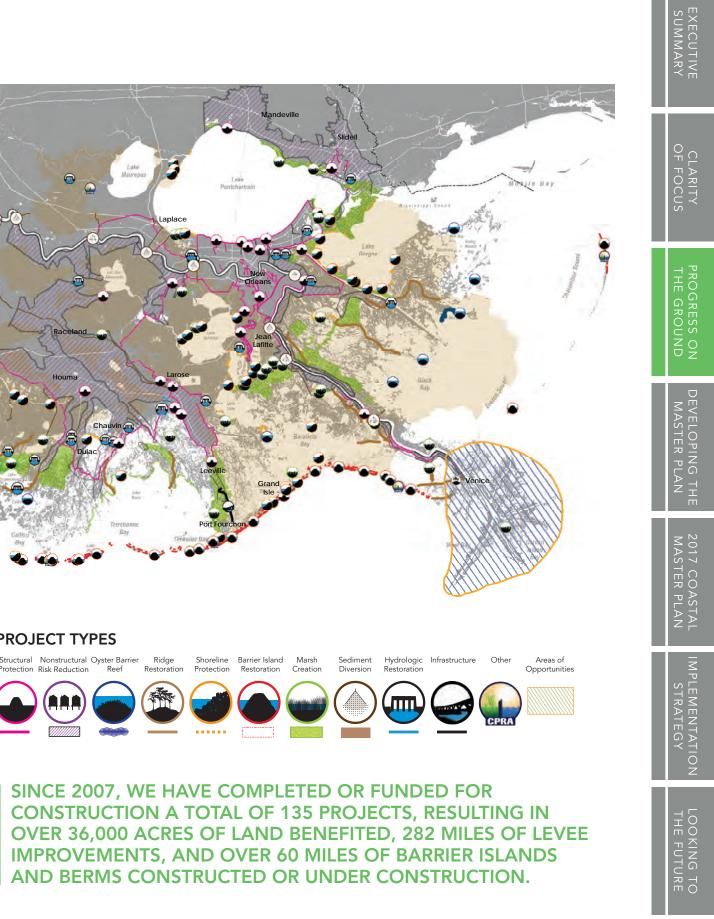
2017 MASTER PLAN PROJECTS



The upper map at left depicts projects that have been or are being constructed, or are already funded for construction. The lower map at left depicts future projects in the 2017 Coastal Master Plan. The large map above combines both sets of projects to show the complete scope of the state's work for Louisiana's coast. Polygons around the Mississippi River and Atchafalaya deltas are intended to demonstrate CPRA's continued support of opportunities to restore and maintain these areas through the beneficial use of dredged material, crevasses, and other actions that result in their overall wise management. Land conservation and vegetative planting and bank stabilization projects are not depicted.

PROJECT TYPES

Structural Nonstructural Oyster Barrie



PROJECTS UNDERWAY

CPRA RESPONDS TO OUR LAND LOSS CRISIS WITH A SENSE OF URGENCY

Since the Louisiana Legislature adopted the first master plan in 2007, more resources have been invested in coastal restoration and risk reduction in Louisiana and more progress has been made than in any other period in our state's history. The key to success has been twofold: (1) our ability to get dollars on the ground quickly and efficiently to effect change and continually develop our foundation; and (2) the science, the tools, and the people that support this critical work.

CPRA and its partners are moving projects forward at an ever-increasing pace to ensure that everything possible is being done to address Louisiana's land loss crisis. In fact, we plan, engineer and design, and construct multiple restoration and risk reduction projects at the same time to expedite our work. Featured below are some of the projects already underway. Progress on additional projects like the Mid-Barataria and Mid-Breton Sediment Diversions and Morganza to the Gulf are discussed in Chapter 5.

LONG DISTANCE SEDIMENT PIPELINE

The LDSP has borrowed and transferred nearly 10 million cubic yards of Mississippi River sediment to support Bayou Dupont Marsh and Ridge Creation projects in Barataria Basin and restoration of the Barataria Landbridge and remains in place as a permanent pipeline corridor for future project use.

Project planning for the Long Distance Sediment Pipeline (LDSP) began in 2009 with construction beginning December 2013. This innovative approach allows for a sustainable sediment source to be transferred 10 or more miles from the Mississippi River and placed at current and future restoration project sites in Jefferson and Plaquemines Parishes. This is an expansive area that desperately needs Mississippi River sediment to better protect the communities south of New Orleans and in Plaquemines and Jefferson Parishes. The pipeline project itself will create and nourish approximately 542 acres of marsh. This project represents the first time sediment was dredged from the Mississippi River with the sole purpose of creating wetlands. This is important for two reasons. First, it brings in "new" sediment from outside of the coastal system rather than using dredged material from within that system. Second, it is a renewable source of sediment that can be periodically tapped using the permanent pipeline corridor.

BAYOU DUPONT MARSH AND RIDGE CREATION

Bayou Dupont Marsh and Ridge Creation projects have used a combination of marsh creation, ridge restoration, and earthen terraces to create over 1,000 acres of marsh and over 11,000 linear feet of restored ridge.

Crucial sediment resources have been prevented from reaching this highly degraded area in the Barataria Basin for many years as an outcome of the Mississippi River flood-control levee system. Due to a combination of subsidence, dredging of oil and gas canals, and lack of freshwater and sediment input, between 1956 and 1990, there was an average per year land loss rate of 2.76% around the project area. Located approximately 15 miles south of the community of Belle Chasse in Plaquemines and Jefferson Parishes, the Bayou Dupont Marsh Creation project is a three-phase project that has been underway since before the 2007 Coastal Master Plan. All three projects are part of CPRA's concerted effort to restore marsh that was part of the original Barataria Landbridge. The third and final phase of the project was completed in December 2016. Because they used the LDSP, these projects have also used valuable and renewable sediment resources from the Mississippi River.

The Caminada Headland is a 13-mile stretch of sandy beach and dune landscape located between Belle Pass to the west and Caminada Pass to the east at the southern end of Lafourche and Jefferson Parishes. Over the last 100 years, Caminada Headland has experienced significant shoreline erosion and loss of critical marsh, wetland, beach, and dune habitats including Elmer's Island Wildlife Refuge managed by the Louisiana Department of Wildlife and Fisheries.

The Caminada Headland Beach and Dune Restoration project utilized valuable sediment deposits from Ship Shoal located approximately nine miles offshore. This project marked the first time Ship Shoal was used for restoration efforts. Originally part of a barrier island system that was submerged many years ago, Ship Shoal contains over 900 million cubic yards of high quality beach sand. These deposits not only add a tremendous source to the depleting coastal sand budget, but also improve barrier shoreline restoration project integrity and lifespan. Over \$200 million in funding was invested in this project through the Coastal Impact Assistance Program, National Fish and Wildlife Foundation (NFWF), and state surplus dollars.







Photos courtesy of Patrick M. Quigley and Lindsey Janies Photography Top: Long Distance Sediment Pipeline Corridor; Bottom: Caminada Headland Beach and Dune Restoration - Aerial images of barrier shoreline restoration efforts along the Caminada shoreline

CAMINADA HEADLAND **BEACH AND DUNE** RESTORATION

Spanning over 13 miles, requiring over 8 million cubic yards of sediment, and restoring nearly 800 acres, the Caminada Headland project is one of the largest restoration efforts CPRA has conducted to date.







CAMERON PARISH SHORELINE RESTORATION

Beach nourishment widened the Cameron Parish shoreline area up to 285 feet along some of the most severely eroded sections of beach, and sand fencing was installed to capture windblown sediment and to build the dune.

Portions of the shoreline along Cameron Parish in southwest Louisiana have been impacted by severe erosion, anywhere from 5 to 30 feet per year since 1953. Construction of the Cameron Parish Shoreline Restoration project was completed in early 2014, and the project extends a little over five miles westward of Calcasieu Pass along the shoreline to Holly Beach. Along this stretch of shoreline is a portion of Highway 82/27 and approximately 40,000 acres of freshwater marsh that was at a high risk of being permanently inundated with high salinity water if protection measures were not taken to prevent breaching of the shoreline. Field surveys located promising sediment deposits at two sites between 20 and 25 miles offshore from the project site. These deposits contained beach-grade sands that matched that of the historical shoreline and improved overall project longevity. In total, nearly 2 million cubic yards of sediment were dredged from offshore sources to benefit the project area.



Photo courtesy of Coast & Harbor Engineering **Cameron Parish Shoreline Restoration: Aerial view of** sediment installation along the project shoreline

The Town of Jean Lafitte is situated along the Barataria Bay Waterway approximately 13 miles south of New Orleans and has seen a history of flood events from rainfall, tropical storms, and even extreme high tides. One project currently under construction in this area includes three miles of floodwall protection for the Fisher Basin that will tie into the pre-existing levee embankment on the east side, providing risk reduction to over 453 acres of zoned residential and non-residential property. The project was funded through a combination of surplus, capital outlay, and state wide flood control funds from CPRA and the Department of Transportation and Development (DOTD). On schedule to be completed by December 2018, the Lafitte Independent Levee District (LILD) is leading this project and will be handling operations and maintenance after completion.

An additional project currently undergoing engineering and design is Rosethorne Tidal Protection, which will provide approximately two miles of floodwall protection and 3.5 miles of improved back levee, resulting in an increased level of risk reduction to 610 acres of residential and non-residential property. CPRA and LILD are focused on securing nearly \$308 million in additional project funding to complete Rosethorne and future projects; these include tidal protection projects for Crown Point, Paillet Basin, Goose Bayou, and Lower Lafitte, resulting in improved flood risk reduction for residential and non-residential property.



Illustration courtesy of Arcadis Lafitte Tidal Protection Basins



High priority projects in the Jean Lafitte area will provide increased risk reduction to residential and nonresidential property through floodwall protection, improved back levees, and tidal protection.



NATURAL RESOURCE DAMAGE ASSESSMENT (NRDA) PROJECTS NRDA projects are benefitting thousands of acres of marsh habitat. Lake Hermitage March Creation – NRDA Early Restoration Project involves the creation of marsh within a project footprint known as the Lake Hermitage Marsh Creation Project developed for and funded through the Coastal Wetlands Planning, Protection, and Restoration Act (CWPPRA) Program. The NRDA project substitutes approximately 104 acres of created brackish marsh for approximately 5 to 6 acres of earthen terraces that were planned to be constructed as part of the CWPPRA project. The 104 acre marsh creation area was planted with native marsh vegetation to accelerate the benefits to be realized from this project.

Louisiana Oyster Cultch Project involves the placement of oyster cultch onto approximately 850 acres of public oyster seed grounds throughout coastal Louisiana, including 3-Mile Bay, Drum Bay, Lake Fortuna, South Black Bay, Hackberry Bay, and Sister Lake, as well as construction of an oyster hatchery facility in Grand Isle to enhance existing operations and produce supplemental larvae and seed.

Louisiana Outer Coast Restoration Project involves the restoration of beach, dune, and back-barrier marsh habitats at Caillou Lake Headlands (also known as Whiskey Island), Chenier Ronquille Island, Shell Island (West Lobe and portion of East Lobe), and North Breton Island (a part of the Breton National Wildlife Refuge). The U.S. Department of the Interior and the National Oceanic and Atmospheric Administration (NOAA) will lead restoration of North Breton Island and Chenier Ronquille Island, respectively.



Photo courtesy of Pine Bluff Sand and Gravel Company Lake Hermitage Marsh Creation – NRDA Early Restoration Project

The Coastal Forest Conservation Initiative was developed to provide incentives to willing landowners to conserve coastal forests through fee title or conservation servitude purchases. The goal of the program is to prevent conversion of coastal forests to non-forested uses, thus protecting increasingly scarce coastal forest habitats for their significant ecological values, storm damage reduction potential, and other ecosystem services to communities, while allowing landowners to retain mineral rights and surface rights consistent with conservation goals.

To date, CPRA has worked to set aside nine properties, totaling over 40,000 acres, across the coast. Over 32,000 acres were added to Wildlife Management Areas for public recreation. The Nature Conservancy developed Conservation Management Plans for each property to provide guidance for long-term stewardship, thus preserving habitat conservation values in perpetuity.



Photo courtesy of CPRA The Coastal Forest Conservation Initiative program purchased a perpetual conservation servitude on Adeline Plantation in St. Mary Parish, preserving 1,892 acres of high quality forest along the shoreline of Lake Fausse Pointe.

COASTAL FOREST CONSERVATION INITIATIVE

Coast wide, over 40,000 acres of coastal forest habitats have been set aside to protect their ecological values and storm damage reduction potential.

CALCASIEU SHIP CHANNEL SALINITY CONTROL MEASURES

This project is expected to reduce land loss by 12,000 acres and includes building structures that will reduce heightened levels of salinity throughout the basin while also maintaining existing levels of flood risk reduction without hindering operations for the Port of Lake Charles. By reducing salinity intrusion from the current channel, the project will also help mitigate damage to fish and wildlife that depend on freshwater inflow inputs to reduce loss of valuable marsh.

The hydrology of the Chenier Plain has been substantially altered by the construction of navigation channels including the Calcasieu Ship Channel, Sabine-Neches Waterway, Gulf Intracoastal Waterway and numerous smaller canals. Saltwater intrusion due to these channels and relative sea level rise are considered to be the largest drivers of wetland loss in the Chenier Plain.

Local outreach efforts have enabled key feedback from commercial and recreational fishermen on their use of important waterways, whereby the design and location of project structures can reduce impacts to their businesses. The original project concept as included in the 2012 Coastal Master Plan included a navigation lock complex in the lower portion the shipping channel. During the planning phase, CPRA evaluated a range of structural approaches to control saltwater intrusion, including gates, locks, and sills to limit entry of saltwater into the Calcasieu Ship Channel, as well as berms to prevent saltwater in the ship channel from passing into the lake and surrounding marshes. Collaboration with the Port of Lake Charles during the project's advanced planning effort helped to gather information on vessel traffic and enable project alternatives that both meet project goals and do not hinder port operations.

CPRA received a \$16 million grant from the U.S. Department of the Treasury in August 2016 to move forward with engineering and design of this project under the Resources and Ecosystems Sustainability, Tourist Opportunities, and Revived Economies of the Gulf Coast States (RESTORE) Act, with a target date of 2020 to have the project construction ready.

Following the recommendation of the Increase Atchafalaya Flow to Terrebonne project in the 2012 Coastal Master Plan, a project investigation was initiated in 2013. The concept of the investigation was to design a river diversion along the Atchafalaya River between the Wax Lake Outlet and Bayou Lafourche to divert river water around the Bayou Boeuf Lock where the river intersects with the Gulf Coast Intracoastal Waterway (GIWW). Analysis has shown that navigability can be maintained and substantial wetland benefits derived with a flow of 5,000 cubic feet per second (cfs) over the first 30 years of operation.

Data collection efforts identified an extensive array of oil and gas pipelines crossing the GIWW where dredging was initially planned. Hydrodynamic modeling was used to look at dredging alternatives, which demonstrated that even with reduced dredging, the primary project objective of increasing eastward flow was possible, while minimizing the number of pipeline relocations and reducing costs. Shortening the extent of dredging reduced the amount of material available for beneficial use. CPRA is now examining locations on Avoca Island for marsh creation in place of the GIWW shoreline locations included in the 2012 Coastal Master Plan. Additional dredging will occur along distributary channels near the GIWW to direct flow into deteriorating marshes in southern Terrebonne.

THE NEED TO BE PROACTIVE

CPRA is working to develop a healthy, resilient coast that is prepared to withstand future storms. In addition to identifying projects to be included in the master plan, CPRA is also working to secure funds for project implementation. Having priority projects identified in the master plan has allowed CPRA to respond more rapidly and effectively when recovery is necessary. For example, because master plan projects were identified, planned, and in in response to the Deepwater Horizon Oil Spill. CPRA's Flood Risk and Resilience Program recommended for implementation in some of our most vulnerable coastal communities. These projects were also designed to consider future flood depths and environmental conditions so that our communities are able to plan ahead for changing levels of risk. Additionally, CPRA is developing a plan for barrier islands that identifies sources of sand a storm event or as part of a regular rebuilding program. Another benefit of these types of early planning efforts is that the costs associated with project implementation are generally

INCREASE ATCHAFALAYA FLOW TO TERREBONNE

This river diversion would help reduce salinity levels by allowing more freshwater to flow into wetlands that are being impacted by seasonal salinity spikes. The freshwater diversion would also allow fine sediment from the Atchafalaya River to be diverted into the western Terrebonne wetlands to reduce land loss by approximately 13,500 acres.

EXECUTIVE SUMMARY



Chapter 3 DEVELOPING THE MASTER PLAN

Photo courtesy of Lindsey Janies Photography Shell Island West

 PROGRESS CONTINUES • OBJECTIVES & PRINCIPLES • OUTREACH & ENGAGEMENT EXPANDED COORDINATION • PUBLIC ENGAGEMENT • THE PLAN DEVELOPMENT PROCESS • PROJECT TYPES CONSIDERED • PROJECTS CONSIDERED FOR 2017 ENVISIONING OUR FUTURE COAST PLANNING FOR UNCERTAINTY • FUTURE WITHOUT ACTION • FLOOD RISK TO OUR COMMUNITIES • EVALUATING OPTIONS • GROUPING PROJECTS TOGETHER DECISION POINTS • RESPONDING TO PUBLIC INPUT

PROGRESS CONTINUES

THE 2017 COASTAL MASTER PLAN STRATEGICALLY BUILDS ON PAST PROGRESS



Photo courtesy of USACE This depiction of ongoing work at the 17th Street Canal Pump Station is an example of CPRA's continued commitment to New Orleans' Hurricane Storm Damage Risk Reduction System (HSDRRS)

Planning efforts to address risk reduction and restoration in coastal Louisiana have been ongoing for many decades, but it was not until after the devastating hurricanes in 2005 that coastal restoration and risk reduction planning and implementation were integrated through the master plan process led by CPRA. With the 2007 Coastal Master Plan, CPRA defined its strategy to coordinate large-scale, coast wide risk reduction and restoration planning, thereby establishing a focused and effective approach to stakeholder coordination and comprehensive project implementation. Since then, CPRA and its partners have continued to incorporate the latest scientific research, refine modeling approaches, and advance decision-making processes.

This updated plan carries the 2007 and 2012 plans forward by improving the tools used to ensure projects are effectively evaluated and selected to achieve risk reduction and restoration goals. As before, the master plan objectives and principles shape our focus and strategy. We have used a detailed

assessment of the future if we take no new action in combination with innovative tools and stakeholder input to identify the highest performing projects and most effective use of dollars. We have used large-scale solutions involving extensive dredging and placement of materials, better management of the resources of the Mississippi and Atchafalaya Rivers, as well as improved hydrology to address root causes of land loss and reduce flooding risk. We have used structural and nonstructural risk reduction measures to help mitigate risk for coastal residents.

EVERY FIVE YEARS, THE LATEST ADVANCES IN SCIENCE AND ENGINEERING ARE **INCORPORATED INTO CPRA'S DECISION-MAKING PROCESS** TO ENSURE WE DEVELOP THE MOST EFFECTIVE MASTER PLAN.

OBJECTIVES & PRINCIPLES

OUR MASTER PLAN'S OBJECTIVES REFLECT THE KEY ISSUES AFFECTING PEOPLE IN AND AROUND LOUISIANA'S COAST

Our objectives seek to improve flood protection for families and businesses, harness the natural processes that built Louisiana's coastal landscape, sustain our unique cultural heritage, and ensure that our coast continues to be both a Sportsman's Paradise and a hub for commerce and industry.



Photos courtesy of CPRA, NASA's Earth Observatory, Louisiana Sea Grant, Louisiana Sea Grant, and lotsemann, respectively

Flood Protection. Reduce economic losses from storm surge based flooding to residential, public, industrial, and commercial infrastructure.

Natural Processes. Promote a sustainable coastal ecosystem by harnessing the natural processes of the system.

Coastal Habitats. Provide habitats suitable to support an array of commercial and recreational activities coast wide.

Cultural Heritage. Sustain the unique cultural heritage of coastal Louisiana by protecting historic properties and traditional living cultures and their ties and relationships to the natural environment.

Working Coast. Promote a viable working coast to support regionally and nationally important businesses and industries.

2017 COASTAI MASTER PLAN IMPLEMENT/ STRATEG

OUR PRINCIPLES REFLECT YEARS OF COASTAL PLANNING AND SERVE AS **GUIDELINES FOR FULFILLING THE PLAN'S OBJECTIVES**

Urgent Need for Action. The master plan recognizes the urgent need for action. A sustainable system is one characterized by consistent levels of productivity and resilience (the ability to withstand naturally variable conditions and/or recover from disturbances). Creating a sustainable system will reduce the longterm costs of projects, both in terms of energy use and operation and maintenance expenses. The plan relies, to the maximum extent possible, on natural cycles and processes while also keeping limited funding and resource budgets in mind.

Long-Term Solutions. The master plan is charged with providing a sustainable long-term solution for coastal protection and restoration. In keeping with this charge, our projects' tangible effects should be of long duration. For planning purposes, projects were evaluated, prioritized, and integrated using a planning horizon of 50 years. Beyond 50 years, uncertainties about environmental conditions such as sea level rise, project costs, and other factors become too great for the evaluation results to be reliable.

Systems Approach. The master plan was developed using a systems approach to flood risk reduction and restoration, whereby benefits of actions and the most effective portfolio of solutions were identified.

Clear Expectations. Evaluations were made with the understanding that we cannot recreate the coast of the 20th century. Instead, we must seek to fashion a new landscape that will support viable natural and human communities into the future.

Acknowledging Residual Risk. The master plan acknowledges that risk reduction systems (both structural and nonstructural) and restored coastal habitats cannot eliminate all storm surge based flooding risks, and that some degree of residual storm surge-related risk will be inevitable in coastal Louisiana. The plan supports and promotes close coordination among all jurisdictional authorities to minimize the risk of property damage and inform stakeholders of ongoing residual risk.

Collective Responsibility. The master plan acknowledges the leadership that the state and its federal partners must show in defining the path forward. At the same time, achieving a sustainable coast is a collective endeavor. In addition to effective government action, success will require stakeholders to offer their ideas as planning proceeds and make informed decisions about living and working in south Louisiana. Strong flows of information between agencies and all stakeholders are essential to continued progress.

Providing for Transitions. Louisiana's coastal crisis is currently displacing people, infrastructure, and entire communities. As we address this crisis, sensitivity and fairness must be shown to those whose homes, lands, livelihoods, and ways of life may be affected, in the near term and long term, by master plan projects or by continued land loss and flooding.

Participatory Process. The master plan was developed with the participation of the many diverse interests that live, work, play, and own property in coastal Louisiana, along with national interests that have a stake in coastal Louisiana's landscape.

Accounting for Uncertainties. The master plan considers how both financial and scientific/technical uncertainties influence the selection of projects. Although our restoration and risk reduction efforts must be based on sound and robust science, we must also acknowledge that substantial uncertainties remain, especially in regard to climate change. For example, we do not know with certainty the rate of sea level rise we can expect over the life of a restoration project, nor can we fully predict all ecological responses to actions such as sediment diversions. We do know, however, that dramatic land loss will continue unless we act boldly. In many cases, the risk of doing nothing is far greater than the risk of acting with incomplete knowledge. Thus, we used the best available science and engineering, while recognizing that the quest for perfect knowledge may be both fruitless and ultimately counterproductive. Calculated risks will need to be taken to accomplish the objectives of the master plan.

Adapting to Changing Circumstances.

To accommodate the dynamic nature of coastal processes, reducing flood risks and the restoration of coastal Louisiana is an evolving process. The master plan should lay the groundwork for an effective monitoring and evaluation process that seeks to reduce scientific and engineering uncertainty, assess the success of the plan, and support the adaptive management program. The plan will be revisited regularly, as mandated by legislation, and after exceptional events such as hurricanes. The plan will also be refined as necessary to respond to changing economic, social, environmental, and climatic conditions.

Efficient Use of Resources. The master plan was developed in a way that acknowledges the need for efficient use of resources, such as funding and sediment. The plan's analysis seeks to capitalize on synergies among projects, resolve overlaps and conflicts, and promote sound management of resources.

Sediment for Restoration. At present, limited supplies of, or access to, renewable sediment resources constrains the restoration efforts we can undertake. As a result, we have to also consider dredging options if natural processes do not offer us the sediment we need. The master plan recognizes the need to maximize the use of sediment sources outside the system.

Regulatory Effects. Revisions to some laws and regulations may be needed to help the state's coastal program achieve its goals. The master plan highlights where such changes may be needed so that local, state, and federal partners are able to act in concert with the plan.

Role of Private Landowners and Business and

Industry. Because the majority of Louisiana's coast is privately owned, close working relationships with private landowners are essential, not only for their support, but to gain from their knowledge about private coastal lands. Since Louisiana's is also a

working coast, partnerships with businesses and industries are also required for the success of the coastal program. The support of all of these entities is essential for providing coast wide consistency with the master plan's objectives and outcomes as well as innovative approaches to project implementation.



ENSURING CONSISTENCY

Given the emergency facing coastal Louisiana, it is imperative that all government agencies act guickly and in accordance with the master plan. Governor Edward's Executive Order No. JBE 2016-09 highlights the need for the plan to drive and expedite state action across agencies. The same need applies to the state's partners at the local and federal levels, consistent with their mandates and missions. While the master plan provides the blueprint for restoration and planning activities in coastal Louisiana, a coalition of support from the nation will be required if we are to create a more sustainable and resilient coastal Louisiana.



OUTREACH & ENGAGEMENT

THE MASTER PLAN REPRESENTS OUR COLLECTIVE DESIRE TO PROTECT AND **RESTORE OUR COAST**

The 2017 Coastal Master Plan is a Louisiana plan for Louisiana people - a plan based on science and responsive to the needs of our communities. Given the concentration of industrial development and a large population made up of individuals who each have their own unique stories and sense of place, the master plan must represent a number of diverse groups with varied opinions. By bringing these stakeholders together through consistent engagement and ongoing dialogue, we find common ground in our collective desire to protect and restore our coast for generations to come.

IMPROVEMENTS TO OUTREACH AND ENGAGEMENT

CPRA engages coastal stakeholders and communities to better understand the challenges facing citizens impacted by coastal land loss, gather their input, and improve integration between state and local activities. The 2017 Coastal Master Plan builds upon extensive engagement networks, offers opportunities for input, and provides information through web-based tools.

Expanding Outreach Groups. To engage communities, CPRA hosts targeted meetings across the coast for various initiatives. These meetings include an informal open house or use a small group format to facilitate interactions so citizens can ask questions and voice concerns or suggestions. The state works closely with NGOs and community organizations to co-host small meetings focused on providing key information about the master plan and receiving critical feedback and input. Based on stakeholder feedback, new focus groups were established to further engage and incorporate the perspective of community organizations and landowners. In addition, the Oil and Gas Focus Group was expanded to become the Energy and Industry Focus Group to better represent the variety of Louisiana's coastal industries. Other efforts to expand engagement include forming the State Steering Committee, which is comprised of more than 20 state agencies that represent a broad range of mandates affected by our efforts to protect and restore coastal Louisiana. In addition, a Parish Floodplain Manager's Group was established to gather feedback on the 2017 plan and the Flood Risk and Resilience Program. Lastly, the Flood Risk and Resilience Stakeholder Group was formed. It includes local floodplain managers, parish planners, NGOs, community groups, and researchers/academics and provides valuable feedback on key areas of the Flood Risk and Resilience Program.

Providing New Tools and Platforms for Engagement. The 2017 plan's outreach program utilized a variety of digital outlets to engage citizens and provide them with resources and information. One of the main tools we used was a more comprehensive website. The CPRA website, http://coastal.la.gov/, includes several webbased portals that provide users access to information about master plan and other projects, and a wide range of supporting geospatial data through the Coastal Information Management System (CIMS). The website includes educational resources, such as downloadable documents, webinars, and educational videos that are available in English and Vietnamese, as well as a 2017 Coastal Master Plan brochure availabile in French, Spanish, and Vietnamese. We used social media platforms, such as Facebook, to publicize upcoming events, post photos from meetings, and provide other information of interest. To reach a broader audience, CPRA hosted webinars about the technical tools, project selection process, decision-making framework, and Flood Risk and Resilience Program. One of the new tools available to the public is the Master Plan Data Viewer. This interactive tool enables residents to view potential flood risk to their community or property over time, as well as land loss projections, and various socio-economic dimensions across the coast. The Master Plan Data Viewer also provides updated information on the implementation of coastal master plan projects and lets citizens track their progress.

A variety of stakeholders serve as key partners and advisors. To provide input throughout the development of the 2017 Coastal Master Plan, we engaged a diverse group of stakeholders to serve as key partners and advisors in helping to determine how best to meet the state's current restoration and risk reduction needs and adapt to future conditions. These stakeholders represent communities, business and industry, federal agencies, non-profits, academia, local organizations, coastal scientists, planning experts, and more. These groups did not formally or informally endorse the master plan; instead, their role was to provide recommendations and guidance as it was developed so that the master plan would ultimately reflect a broad range of perspectives and a world-class technical approach. Appendix G, Outreach and Engagement, lists the groups' participants and provides meeting summaries.

PARTNERS AND ADVISORY GROUPS



The Framework Development Team (FDT) served as the primary collaborative group supporting and providing insight and counsel to the Planning Team. FDT membership included federal, state, and local governments; NGOs; business and industry; academia; and coastal communities. FDT members offered specific guidance on major elements of the 2017 Coastal Master Plan and, as key advisors, they identified, discussed, and reached a common understanding about the tough choices that lie at the heart of protecting and restoring Louisiana's coast. FDT members reached out to citizens, bringing their ideas to the table and, later, reporting back to these citizens about how their ideas were discussed and addressed in the 2017 plan. In this capacity, the FDT served as an important distribution network for early-stage communications.

Focus Groups met regularly with the Planning Team to discuss plan development and implementation as part of CPRA's effort to expand stakeholder engagement and to incorporate their input on an ongoing basis. Large-scale coastal restoration and risk reduction affects communities, businesses, and industry in south Louisiana, the entire state, and even the nation. The Planning Team utilized five focus groups to integrate community, fisheries, landowner, energy, industry, and navigation perspectives. At least one member of the FDT supported each focus group, and results from the focus groups' deliberations were reported at FDT meetings.

The Science and Engineering Board (SEB) includes scientists, engineers, and planners with national or international experience who cover the range of disciplines addressed in the 2017 Coastal Master Plan. The SEB provided independent technical review of plan elements and made recommendations about how the Planning Team could improve the scientific basis and/or planning elements to create the most credible approach.

Technical Advisory Committees (TACs) were small advisory groups made up of nationally known researchers and practitioners who offered insight into specific elements of the master plan process. The 2017 Coastal Master Plan included two technical advisory committees. First, the Resiliency TAC offered working-level guidance and recommendations on the programmatic and policy measures needed to implement a comprehensive Flood Risk and Resilience Program. Second, the Predictive Models TAC advised the technical teams working to improve the analytical tools that assessed how the coastal Louisiana landscape will evolve over the next 50 years and how that may result in changes in risk for coastal communities.

EXPANDED COORDINATION

At the federal level, Louisiana is enhancing coordination of structural protection, nonstructural risk reduction, and restoration project activities. Federal agencies are a key partner in the planning and implementation of restoration and risk reduction projects and in the development of other programmatic initiatives. In addition to serving an important regulatory and oversight role, federal agencies are significant stakeholders in Louisiana's various initiatives to reduce flood risk, improve mitigation, and promote healthy ecosystems across the coast.

Louisiana works closely with the U.S. Army Corps of Engineers (USACE) on a wide range of initiatives, including flood risk reduction and large-scale restoration planning. CPRA is a member of the USACE Louisiana Silver Jackets Team, an intergovernmental team composed of federal, state, and local agencies with missions pertaining to flood risk, hazard mitigation, emergency management, floodplain management, natural resources management, and conservation. CPRA is also the primary local cost share partner for USACE levee construction and flood control activities. Along with local levee districts, the state recently assumed the operations and maintenance of many of the components of the Greater New Orleans HSDRRS. USACE declared the newly upgraded \$14 billion levee, flood gates, and pump station system complete in 2014 and turned responsibility for ongoing levee lifts, maintenance, and operational activities over to the state and local agencies.

The Louisiana Coastal Area (LCA) program utilizes a systematic approach to coastal restoration and promotes critical near-term ecosystem restoration projects and large-scale studies and programs to restore natural features and ecosystem processes. CPRA and USACE are working on the LCA Mississippi River Hydrodynamic and Delta Management Study (LCA River and Delta Study), a \$25.4 million study that assesses in-river processes and evaluates restoration opportunities in the adjacent basins. The project's goal is to provide a decision-making framework for the management of a sustainable coastal ecosystem that integrates navigation, fisheries, flood control, land building, and the needs of coastal communities.

CPRA also partnered with USACE for the Southwest Coastal Louisiana Feasibility Study, a 50-50 cost share project to develop a comprehensive hurricane/storm damage risk reduction and coastal restoration plan for Cameron, Calcasieu, and Vermilion Parishes. The Study was recently completed and is awaiting funding from Congress for implementation. Louisiana continues to work with USACE to increase the beneficial use of dredged material. Recognizing that rebuilding wetlands depends on increasing available sediment

FEDERAL, STATE, AND LOCAL PARTNERSHIPS HELP BUILD OUR SUCCESS

FEDERAL PARTNERSHIPS



FEDERAL PARTNERSHIPS (CONTINUED)

resources, CPRA has partnered with and continues to encourage USACE to use all sediment it dredges beneficially for ecosystem restoration, which in turn supports the resilience of the nation's navigation system.

As recommended in the 2012 Coastal Master Plan, CPRA enrolled in the Cooperating Technical Partners (CTP) program with the Federal Emergency Management Agency (FEMA). Through this process, CPRA will work with FEMA and other CTP partners, including DOTD, the Governor's Office of Homeland Security and Emergency Preparedness (GOHSEP), The Water Institute of the Gulf, and the Louisiana State University (LSU) AgCenter to support FEMA's Risk Mapping, Assessment, and Planning (Risk MAP) initiative. This initiative will improve Louisiana's flood insurance rate maps. CPRA continues to monitor and participate in FEMA's Levee Analysis and Mapping Procedures Program to ensure that levees and coastal features are considered when evaluating local communities' flood risks.

Louisiana partners with the United States Department of Housing and Urban Development (HUD) to implement Community Development Block Grant (CDBG) funds that are used for flood risk reduction infrastructure projects. Since 2012, \$29 million in CDBG funds have been approved for flood risk reduction projects. Recently, CPRA partnered with the Office of Community Development-Disaster Recovery Unit (OCD-DRU) to apply for a HUD National Disaster Resilience Competition (NDRC) grant. By integrating CPRA's analysis of future land change and flood risks, the state received \$92.6 million in grants for the Louisiana Strategic Adaptations for Future Environments (LA SAFE) Fund and Isle de Jean Charles Resettlement projects.

CPRA helped develop the NOAA Office for Coastal Management's "Sea Level Rise and Coastal Flooding Impacts" viewer, which visually displays data showing the effects of increasing sea level rise (up to 6 feet) on coastal Louisiana. CPRA is a key partner in refining the tool and provides input into the tool's Louisiana flood protection infrastructure data, technical analysis process, and other data utilized.

CPRA collaborates with the United States Geological Survey (USGS) to obtain new datasets (e.g., LiDAR) to inform modeling and master plan implementation. USGS helps CPRA manage its data and recently developed the CIMS web-accessible database. CIMS provides users with information about CPRA's protection and restoration projects, Coastwide Reference Monitoring System (CRMS) data, master plan data, and other documents and datasets for download. As part of this initiative, USGS created CPRA's Master

Plan Data Viewer. Lastly, USGS is also expanding the Louisiana Sand Resources Database (LASARD), which manages data on sand/ sediment available for coastal restoration.

Through the CWPPRA Program, CPRA works with five federal agencies - U.S. Environmental Protection Agency, NOAA National Marine Fisheries Service, National Resources Conservation Service (NRCS), U.S. Fish and Wildlife Service (FWS), and USACE - to develop coastal wetlands restoration projects. The program has invested nearly \$300 million in restoration over the last four years.

The 2017 Coastal Master Plan is Louisiana's plan. Because many state departments and agencies representing a broad range of interests and mandates are involved in coastal protection and restoration, we established a State Steering Committee. The State Steering Committee includes representatives from approximately 20 departments and agencies and provides an opportunity for these individuals to receive regular updates and to share their input in the development of Louisiana's 2017 Coastal Master Plan.

The Flood Risk and Resilience Subcommittee was established to improve cross-agency collaboration. This group consists of representatives from the CPRA Board, GOHSEP, OCD, Louisiana Housing Corporation, Department of Environmental Quality (DEQ), DOTD, Department of Economic Development, Department of Insurance, Division of Administration, local levee boards, and parishes who provide specific insight into future nonstructural measures and activities. The Subcommittee streamlines, coordinates, and helps to develop individual agency efforts to enhance decision making, focus resources on critical areas, and provide recommendations on policies and procedures for nonstructural implementation.

With an increased focus on the Flood Risk and Resilience Program and developing Louisiana's nonstructural application process, CPRA is improving coordination with GOHSEP and OCD to incorporate lessons learned from other hazard mitigation and nonstructural grant programs and to leverage existing resources and expertise. In addition to developing the 2017 Coastal Master Plan and Flood Risk and Resilience Program, CPRA works with GOHSEP to develop the State Hazard Mitigation Plan. CPRA also works with the Department of Natural Resources Office of Coastal Management (DNR-OCM) and the Louisiana Coastal Resources Program to ensure consistency across all projects in the coastal zone.

STATE PARTNERSHIPS

LOCAL PARTNERSHIPS

At the local level, the state works to increase coordination and collaboration between local levee districts, parish governments, tribal leaders, and community groups. For instance, CPRA works with local levee districts to further structural and nonstructural risk reduction projects and restoration planning and implementation. The CPRA Board includes representatives from Southeast Louisiana Flood Protection Authority East, Pontchartrain Levee District, the South Lafourche Levee District, and the St. Mary Levee District. CPRA also reached out to the Association of Levee Boards of Louisiana to inform development the master plan.

Additionally, CPRA established the Floodplain Manager's Group to improve coordination with local parishes and floodplain managers in providing feedback on the 2017 Coastal Master Plan and the Flood Risk and Resilience Program. The group is composed of local coastal zone managers, floodplain managers, emergency preparedness managers, planners, and local officials. The group's input is critical to the development of a comprehensive nonstructural program that reduces flood risk across the coast.

Louisiana continues to foster partnerships with tribal communities and local community advocates through the creation of the Community Focus Group. The focus group helps guide the development and implementation of the master plan and educates and informs other citizens about ongoing coastal protection and restoration activities. Community Focus Group members include tribal leaders from the Grand Caillou/Dulac Band of Biloxi-Chitimacha-Choctaw, Pointeau-Chien Indian Tribe, and United Houma Nation. Other NGOs and community advocates include Bayou History Center, Bayou Interfaith Shared Community Organizing, Catholic Charities of the Diocese of Houma-Thibodaux, Coastal Communities Consulting, Inc., Lower 9th Ward Center for Sustainable Engagement and Development, Mary Queen of Vietnam Community Development Corporation, and Oxfam. The state is also partnering with local NGOs and community groups to communicate with local communities about the master plan.

Local non-profit organizations and foundations also play a vital role in supporting the master plan and in conducting outreach to their respective constituents and communities about coastal protection and restoration activities. Many of these organizations have a pulse on the community, including long-term relationships and direct insight into the needs or concerns of citizens, and serve as a liaison between CPRA and Louisiana's citizens. Public participation and collaboration is vital and the inclusion of various community groups and community advocates bring local citizen's perspectives to developing and implementing the master plan.

PUBLIC ENGAGEMENT

LOUISIANA'S CITIZENS AND LEADERS PROVIDE KEY INSIGHTS AND PERSPECTIVES

The 2017 Coastal Master Plan public engagement effort combined opportunities to hear from coastal communities in person and online. Our 2017 outreach and engagement efforts began in 2014 as we requested restoration and risk reduction project ideas and concepts from citizens. We received 155 project ideas from 42 project sponsors and used this information to develop the list of projects that were analyzed as part of the master plan effort.

During the spring of 2015 and again in the spring of 2016, we hosted a series of community meetings across coastal Louisiana to hear residents' perspectives about successful flood risk mitigation efforts, including what worked well, what could be improved, what prevents them from taking steps to reduce flood risk, and what types of nonstructural projects would be most beneficial.

These community conversations, combined with the development of tools and materials to help communities understand available resiliency measures, have placed coastal citizens and leaders in the unique position of active ownership in their future adaptation decisions. In addition, they provided CPRA with local community perspectives on flood risk and resilience and have empowered individuals in coastal communities to understand their flood risk mitigation options.

During October and November 2016, the Planning Team hosted seven community meetings in partnership with local community organizations. These community meetings used facilitated discussions to obtain feedback on draft lists of potential restoration and risk reduction projects. More than 500 individuals participated in these community conversations. The meetings brought out several key issues and themes that were factored into the development of the 2017 Coastal Master Plan.



Community conversation photo courtesy of CPRA

COMMUNITY CONVERSATIONS

COMMUNITY CONVERSATIONS (CONTINUED)

Some of the key take-aways from our community conversations are as follows:

Balance. Many attendees recognized the need for balance: shortterm and long-term needs, science and people, and restoration, structural, and nonstructural projects.

Understanding. Citizens sought more details on predicted future land loss and flood risk, specific projects, implementation schedules, and available funding, and requested more details be provided when the draft plan was released. Participants also understood there are finite financial resources to implement projects, and this was a major concern, especially as it relates to the Flood Risk and Resilience Program.

Coordination and Streamlining. Residents also stressed the need for urgent action along Louisiana's coast and encouraged continued and increased coordination between government and private entities to leverage funding streams and streamline permitting. Others discussed policy details such as mitigation requirements and availability and affordability of flood insurance. Lastly, citizens stressed the need to make decisions based on science and to be transparent in order to build trust and credibility at home and in Washington, D.C.

BRIEFINGS AND PRESENTATIONS

Throughout the planning process, we hosted in-person meetings and webinars with the technical community to provide updates on different analytical aspects of the 2017 plan. The feedback helped refine our technical analysis and approach. Additionally, we made available for public review the majority of the technical appendices documenting the models used to evaluate projects and alternatives for the 2017 plan well in advance of its release.

Our top priorities were to inform, engage, and receive feedback from citizens and stakeholder groups. We worked with FDT members and other partners to identify industry associations, state task forces, local/regional governmental entities, advocacy organizations and non-profits, community groups, and citizens. These groups were helpful in identifying existing meetings and avenues at which to present and gain feedback on the master plan effort. In total, we conducted over 115 such briefings. We also created a speaker's bureau presentation and supporting materials that were widely distributed to partners throughout coastal Louisiana so they could help spread the word about the master plan.

COMMUNITY CONVERSATIONS

You spoke, and we listened. At seven community conversations held in the fall of 2016, CPRA staff gave guick updates of their work and then let coastal residents do the talking. People shared everything from detailed policy suggestions to one-line reality checks from the front lines of coastal change. We value these ideas and look forward to learning more. Here's a sampling of what we heard:

"Focus on the people! Tell the truth! No false hope!"

"Why should we give up because of sea level rise? The river can build land."

"People will try to stay with their livelihoods; they'll fight to the end to stay."

"Listen to the communities you are trying to protect."

But everyone will need to be involved."

"It's too good to lose."

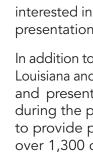


- "Our kids and grandkids won't see the delta; they won't know what a beautiful place this is."
- "Make sure that people understand that things are happening, and they shouldn't be scared.

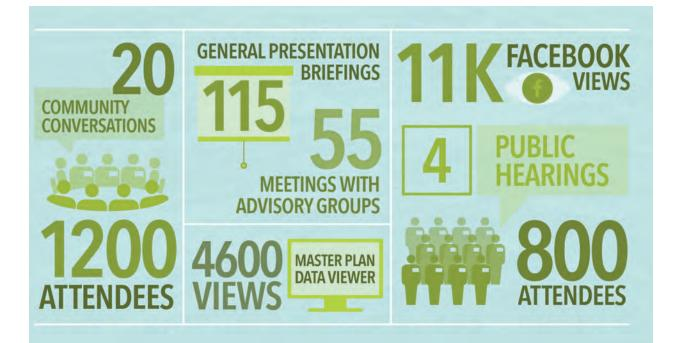


DRAFT PLAN PUBLIC HEARINGS AND BRIEFINGS

After the draft master plan was released on January 3, 2017, we hosted four official public hearings to receive feedback and comments. Over 800 people attended these meetings. Unlike traditional public hearings that consist of an overview presentation and brief public comment period, the meetings included a 2-hour open house session where over 15 members of our team were available to chat with citizens, answer their questions, and hear their concerns firsthand. Citizens had the chance to enter public comments electronically, in writing, or could speak with a team member and ask that those comments be captured for the public record. During the open house, citizens were encouraged to learn more about the master plan by visiting one of seven exhibit booths we set up to explain different elements of the master plan. After the open house session, an overview presentation was given, and we



In addition to the public hearings, our team traveled across coastal Louisiana and participated in approximately 50 meetings, briefings, and presentations, meeting with thousands of stakeholders during the public comment period. Citizens were encouraged to provide public comments by mail, email, or online. In all, over 1,300 comments were received. We read, reviewed, and considered all public comments, categorized them by major themes, and provided responses to each theme (see Responding to Public Input later in this chapter and Appendix G, Outreach and Engagement).



▲ FIGURE 3.1

The master plan development process places high priority on collaborative partnerships and public engagement, which in turn offers Louisiana's coastal citizens and leaders active ownership in our future adaptation decisions.



January 17, 2017 – Lake Charles Lake Charles Civic Center



January 24, 2017 – Houma Houma Terrebonne Civic Center Public hearing photos courtesy of CPRA

received formal public comments from those citizens that were interested in doing so. We used Facebook Live to broadcast the presentation and reached more than 11,000 additional citizens.



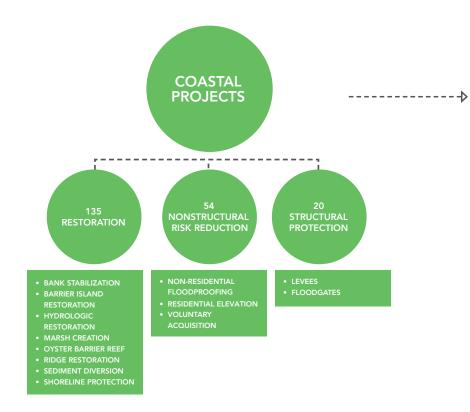
January 18, 2017 – New Orleans Port of New Orleans Auditorium

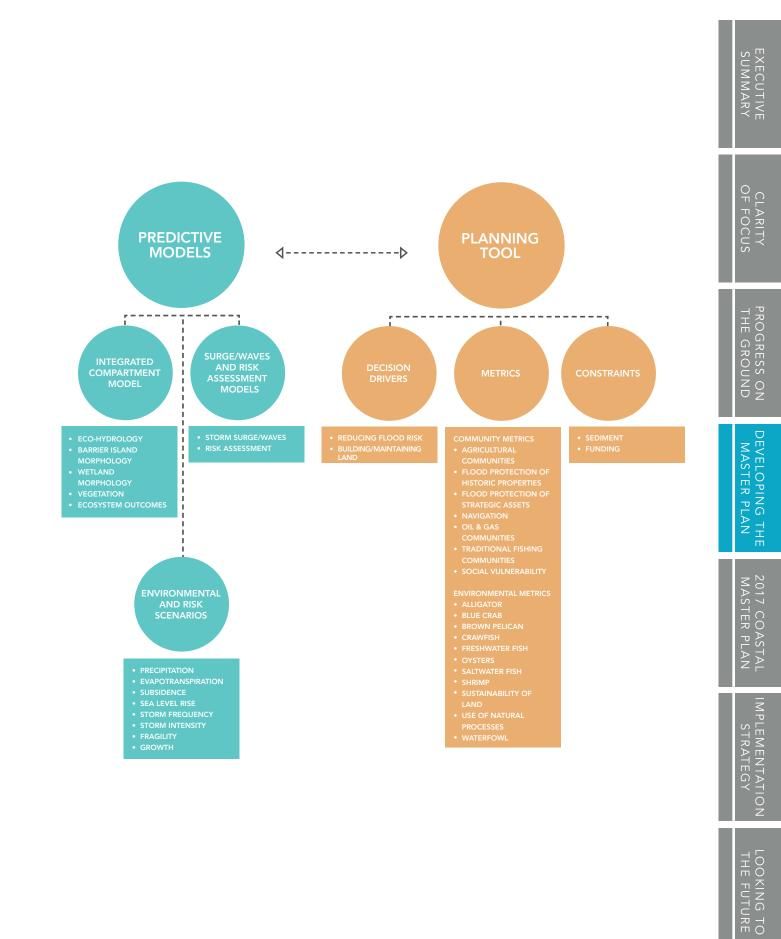


January 25, 2017 – Mandeville David C. Treen Instructional Technology Center

THE PLAN DEVELOPMENT PROCESS

2017 COASTAL MASTER PLAN DEVELOPMENT PROCESS





▲ FIGURE 3.2

Projects identified for potential inclusion in the master plan were evaluated by Predictive Models and the Planning Tool. Predictive Models provide insights into the combined effects of physical forces and predicted environmental conditions. The Planning Tool compares these potential project outcomes to help identify the highest performing projects.

PROJECT TYPES CONSIDERED

NEW PROJECT IDEAS FOR THE 2017 COASTAL MASTER PLAN

To develop the 2012 Coastal Master Plan project list, CPRA mined existing studies, plans, reports, and presentations for project concepts. This included review of available parish, regional, and coast wide plans. For 2017, CPRA used the New Project Development Program to gather new ideas to be considered for the master plan. Everyone's ideas were welcome and screened according to the project development criteria described below (see Appendix A, Project Definition, for additional detail).

New projects could be proposed by any source - citizens, parishes, elected officials, agencies, landowners, businesses, industries, NGOs, and academia were all encouraged to contribute ideas. The proposed projects aimed to help build and maintain land, provide significant flood risk reduction, address shifts in the coastal landscape, or confront future uncertainty challenges. Project ideas were screened according to the criteria summarized below.

- 1. Is this a marsh creation project? If yes, would this project benefit at least 500 acres of marsh? The master plan uses a large-scale, regional approach to coastal risk reduction and restoration.
- 2. Is this project proposed for a geographic area where natural processes are already producing the desired effects? Areas where natural processes are already producing the desired effects were not considered.
- 3. Do we have adequate information about this project that will allow it to be evaluated using the master plan models? Sufficient detail must be available.
- 4. Does this project align with the objectives and principles of the master plan? Projects must clearly contribute to and be consistent with the master plan.
- 5. Would this project overlap or duplicate another project? Only projects that are significantly different than any project previously analyzed through the master plan process were considered.

For the 2017 Coastal Master Plan, 42 project sponsors submitted a total of 155 project ideas during two public solicitation periods totaling 140 days.

CPRA also considered over 600 project nominees from the CWPPRA and NRDA programs, as well as ongoing Mississippi River and diversion studies. These projects were also screened according to the project development criteria.

In total, over 750 new project ideas were considered for inclusion in the 2017 Coastal Master Plan. Fifty projects submitted through the New Project Development Program, seven CWPPRA and NRDA projects, and three diversion projects met the project development criteria resulting in 60 new projects considered for inclusion in the master plan.

IN TOTAL, 209 RESTORATION, STRUCTURAL PROTECTION, AND NONSTRUCTURAL RISK **REDUCTION PROJECTS WERE IDENTIFIED THROUGH THIS** PROCESS AND CONSIDERED FOR INCLUSION IN THE 2017 COASTAL MASTER PLAN.

Eighty restoration and structural protection proje e Upper recommended in the 2012 Coastal Master P ncluded were also considered for inclusion in the 20 of these plan. Using feedback from the FDT and oth n in the stakeholders, CPRA identified potentially hi uplicate performing projects that were evaluated but r feasible included in the 2012 Coastal Master Plan, as w as potentially high performing projects locat to read on critical landscape features determined entifying USACE as necessary for storm surge protection potential projects and the attributes needed to and comprehensive risk reduction. Finally, through evaluate them. the Project Development and Implementation Program, local entities worked with CPRA to



Photo courtesy of Louisiana Sea Grant Our choice of projects springs from scientific research and also from listening to coastal residents who have generations of expertise to share.

ects	develop new alternatives for projects like
lan	Barataria Risk Reduction that were not in
017	in the 2012 Coastal Master Plan. All o
her	projects were reconsidered for inclusior
igh	2017 plan if they did not overlap or du
not	another 2017 project and were still fe
well	to implement.
ted	
by	See Appendix A, Project Definition, t
tion	details about CPRA's process for ider

EXECUTIVE SUMMARY
CLARITY OF FOCUS
PROGRESS ON THE GROUND
DEVELOPING THE MASTER PLAN
2017 COASTAL MASTER PLAN
2017 COASTAL IMPLEMENTATION MASTER PLAN STRATEGY

RESTORATION PROJECTS BUILD AND MAINTAIN LAND AND HELP MAINTAIN PRODUCTIVE HABITAT FOR COMMERCIALLY AND RECREATIONALLY IMPORTANT SPECIES

Bank Stabilization is the onshore placement of earthen fill and vegetation planting designed to reduce wave energies and maintain shorelines in open bays, lakes, and bayous.

Barrier Island/Headland Restoration is the creation and restoration of dune, beach, and back barrier marsh to restore or augment offshore barrier islands and headlands.

> Diversions use channels and/or structures to divert sediment and fresh water from the Mississippi and Atchafalaya Rivers into adjacent basins.

> Hydrologic Restoration conveys fresh water to areas that have been cut off by man-made features or prevents the intrusion of salt water into fresh areas through man-made channels and eroded wetlands.

> Marsh Creation establishes new wetlands in open water areas such as bays, ponds, and canals through sediment dredging and placement.

> Oyster Barrier Reefs are bioengineered to improve oyster propagation and serve as breakwaters to attenuate wave energies.



Ridge Restoration uses dredging, sediment placement, and vegetative plantings to restore natural ridge functions in basins.



Shoreline Protection provided by near-shore rock breakwaters reduces wave energies on shorelines surrounding open bays, lakes, sounds, and bayous.

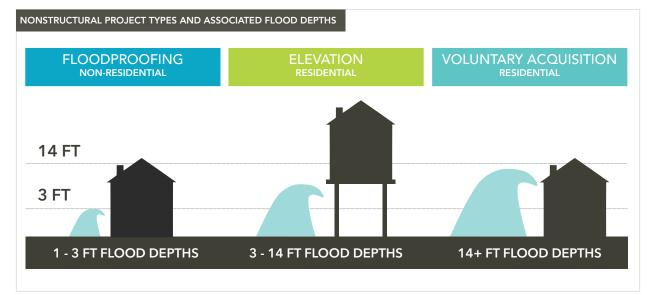
RISK REDUCTION PROJECTS HELP REDUCE FLOOD RISK AND PREPARE FOR FLOODING CONDITIONS



Structural Protection projects reduce flood risk by acting as physical barriers against storm surge. These systems can include earthen levees, floodwalls, floodgates, and pumping stations.







▲ FIGURE 3.3

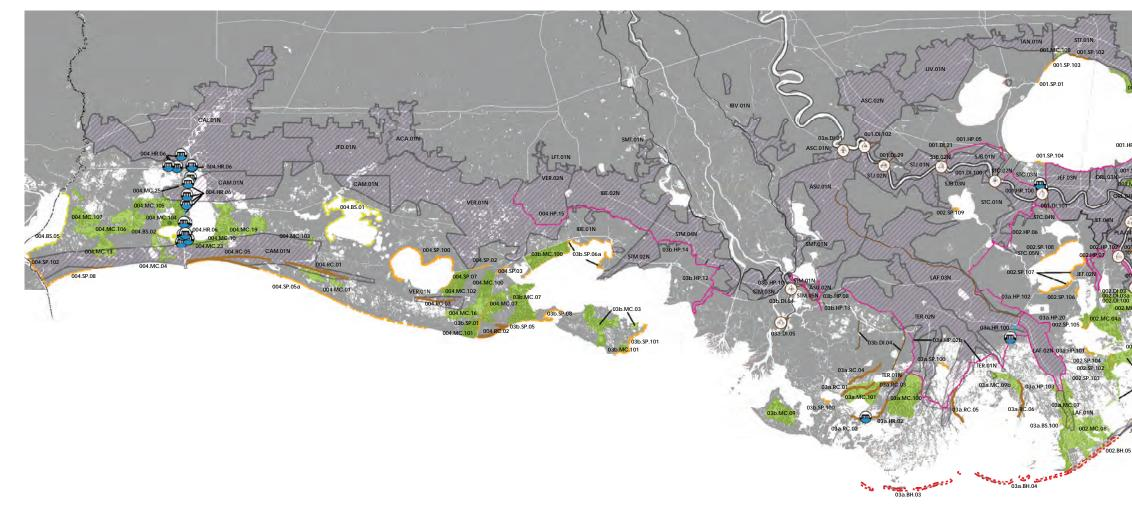
Nonstructural projects include raising a building's elevation, floodproofing structures, and acquiring residential structures. Non-residential structures in areas with projected 100-year flood depths of 3 feet or less would be mitigated so they can be resistant to flood damage. Residential structures located in areas with a projected 100-year flood depth of between 3 and 14 feet would be elevated so that their lowest floors are higher than projected flood depths. In areas where projected 100-year flood depths make elevation or floodproofing infeasible and where residential structures would need to be elevated higher than 14 feet, residential acquisition is considered. All nonstructural mitigation projects are voluntary.

Nonstructural Risk Reduction projects elevate and floodproof buildings and help property owners prepare for flooding or move out of areas of high flood risk.



PROJECTS CONSIDERED FOR 2017

GEOGRAPHIC DISTRIBUTION OF PROJECTS CONSIDERED FOR INCLUSION IN THE 2017 COASTAL MASTER PLAN



PROJECT TYPES

Structural Nonstructural Bank Protection Risk Reduction Stabilization Restoration

Ridge Protection

......

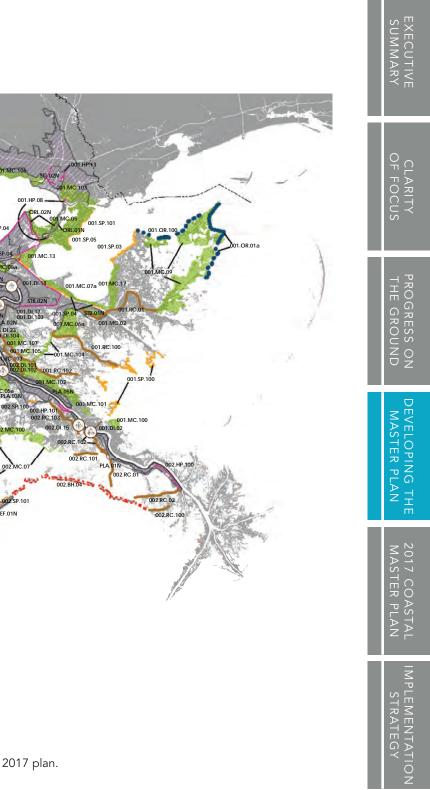
Shoreline Barrier Island Marsh Restoration Creation

Hydrologic Sediment Diversion Restoration



▲ FIGURE 3.4 Geographic distribution of projects considered for the 2017 plan.

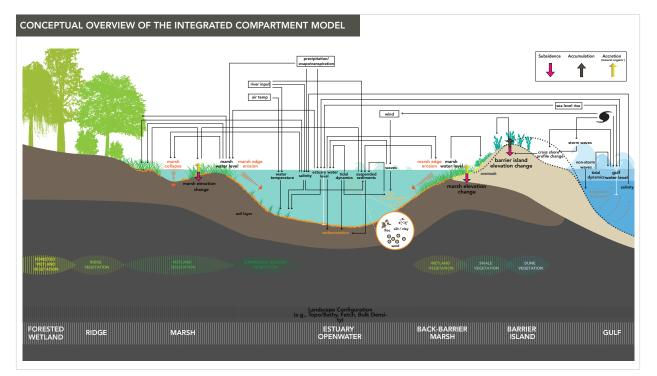
UP TO \$150 BILLION WERE CONSIDERED FOR INCLUSION IN THE 2017 COASTAL MASTER PLAN.



A TOTAL OF 135 RESTORATION, 20 STRUCTURAL PROTECTION, AND 54 NONSTRUCTURAL RISK REDUCTION PROJECTS WORTH

ENVISIONING OUR FUTURE COAST

PREDICTIVE MODELS ANALYZE PROCESSES DRIVING COASTAL LAND AND ECOSYSTEM CHANGE AND ESTIMATE DIRECT ECONOMIC DAMAGE FROM COASTAL FLOODING



▲ FIGURE 3.5

This cross section conceptually illustrates the physical and vegetative processes represented in the model.

The Integrated Compartment Model (ICM) illustrated above represents natural processes that drive coastal land and ecosystem change. The model analyzes hydrodynamic variables such as salinity and water level, water quality, changes in land area and elevation (including the barrier islands), changes in vegetation location and type, and habitat suitability and community dynamics for various species. Simply put, the ICM predicts future landscape and ecosystem conditions and the effects restoration and risk reduction projects have on those conditions.

The Risk Assessment Models evaluate the effects of projects on storm surge and wave heights from tropical events of different sizes and intensities and identify flood depths associated with different frequencies of inundation across the coast (for example, the depth expected for a 100-year flood event). The models then predict how future coastal changes could lead to increased risk of damage from storm surge based flooding to residential buildings,

vehicles, agricultural crops, ports, transportation infrastructure, and commercial assets (including heavy industrial). The possible failure of structural protection systems is also factored in. Further, the models provide an estimate of direct economic damage from coastal flooding and assess the degree to which potential master plan projects could reduce this type of risk.

We used Predictive Model outputs to evaluate individual restoration and risk reduction projects as well as alternatives (or groups of projects) under multiple environmental scenarios. The analysis helped CPRA understand project effects on land loss and land gain and how those landscape changes affect coastal habitats and fish and shellfish biomass across the coast over time. The analysis also helped CPRA estimate the effects of projects on flood depths and direct economic damage. Predictive Models work together to provide a holistic view of our coastal environment today and the changes we can expect over the next 50 years.

Where will land, water, and vegetation be?

Information derived from the ICM identifies the future locations of land, water, and vegetation that will support various fish, shellfish, and wildlife common to coastal Louisiana. CPRA used the ICM as the central landscape and ecosystem modeling platform for the 2017 Coastal Master Plan.

Where will productive fish and wildlife habitat be?

Habitat Suitability Index (HSI) and Ecopath with Ecosim (EwE) models evaluated the ability of an area to support blue crab, brown shrimp, white shrimp, Gulf menhaden, bay anchovy, spotted seatrout, largemouth bass, and oysters. HSI models also evaluated suitable habitat for a variety of waterfowl and wildlife species. A larger array of fish and shellfish species were evaluated using EwE. Data from Louisiana Department of Wildlife and Fisheries were used to support development of the models.

Where will storm surge and waves cause flooding?

The coupled ADvanced CIRCulation (ADCIRC) and Unstructured Simulating WAves Nearshore (UnSWAN) model system takes landscape outputs from the ICM and analyzes the effects of storm surge and waves to identify where flooding caused by hurricanes and storm surge will occur.

How deep will flooding be, and what will be the cost of damage?

The Coastal Louisiana Risk Assessment model (CLARA) takes the combined outputs from the ICM, ADCIRC, and UnSWAN to identify flood depths both inside and outside of enclosed levee systems, as well as behind unenclosed surge barriers, and quantifies the cost of direct economic damage caused by flooding.

These Predictive Models were used to evaluate restoration and risk reduction projects across a variety of scenarios at multiple time periods across the 50-year plan outlook. See Appendix C, Modeling, Chapter 3, and associated attachments to read a detailed explanation of CPRA's modeling approach.

IMPROVED ANALYSIS

CPRA partnered with 19 organizations and over 75 experts with knowledge of coastal systems and experience working in Louisiana to develop a modeling approach that reflects both the environmental complexity of the coast and our appreciation for the natural resources we share. The 2017 Model Improvement Plan helped to further advance the state-of-the-art models used in developing the 2017 Coastal Master Plan. Key improvements include development of new process-based algorithms for sediment distribution, integration of landscape and ecosystem model codes into a single common framework, and increased resolution of model grids for eco-hydrology and risk assessment.



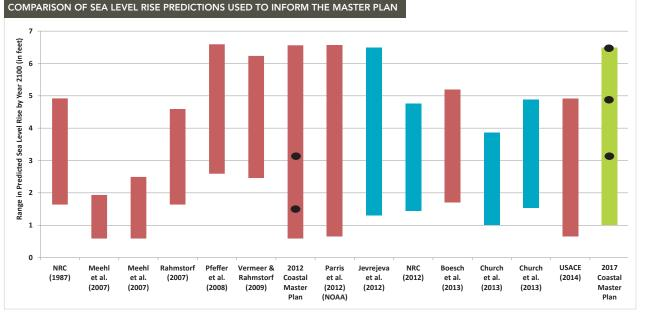
PLANNING FOR UNCERTAINTY

SCENARIOS REVEAL HOW LAND LOSS AND FLOOD RISK MAY CHANGE IN THE FUTURE

We know that sea level rise and subsidence, along with precipitation, evapotranspiration, and hurricane frequency and intensity are key environmental drivers that influence our coastal landscape. To make informed decisions pertaining to the master plan, we need an understanding of how these drivers could influence land loss and flood risk over the next 50 years. We used scenarios to explore the effects of different possible future conditions. The scenarios are not intended to represent exactly what will happen. Rather, they are a means of gaining insight into the uncertainty of the future. A combination of scientific literature, analysis of existing information, input from subject matter experts, and best professional judgment was used to guide development of the scenarios.

Three scenarios of potential future conditions were selected for use in the 2017 Coastal Master Plan. These Low, Medium, and High Environmental Scenarios represent a range of possible future conditions for Louisiana to consider, and the results show an increase in land loss and flood depths over time, with the High Environmental Scenario representing the highest magnitude of land loss and flood risk.

See Appendix C, Modeling, Chapter 2, Future Scenarios, to read a detailed explanation of CPRA's process and methodology for evaluating environmental drivers.



▲ FIGURE 3.6

The relationship between past predictions of sea level rise (red) and regionally adjusted predictive model outputs (blue) were used to establish the plausible range of Gulf of Mexico sea level rise values for use in the 2017 Coastal Master Plan (green). The black dots indicate values used for the 2012 and 2017 Coastal Master Plans. The range of sea level rise values used for the 2017 plan incorporates the available literature through 2014, when analyses for the 2017 plan began. Since 2014, additional information has been published and will be used for future master plan analyses.



ENVIRONMENTAL DRIVERS AND VALUES USED IN SCENARIOS

▲ FIGURE 3.7

Drivers and values used in environmental scenarios. Sea level rise is measured in feet per 50 years, and the rate is not linear. Precip = precipitation. ET = evapotranspiration.

where flood risk and vulnerability increase over Risk assessment scenarios provide a potential range of economic damage that could be experienced time to areas with lower flood depths. Given over the next 50 years triggered by changes in the potential for population shifts away from population and asset growth and the fragility of the coast as flood risks increase in future years, the hurricane risk reduction system. Our evaluation an annual coast wide growth rate of 0.00% was considered the connections between population assumed for the No Growth scenario. This is vulnerability, coastal flooding, and population consistent with post-storm population trends migration, as well as how the distribution of from 2000 to 2010. population and assets might vary with changes

Scenarios of levee fragility, or probability of to the landscape over a 50-year period. levee structural failure, capture the wide range of uncertainty within risk reduction systems and We selected three scenarios of potential future population and asset growth - Historic Growth, how they may respond to flood events. The 2017 Concentrated Growth, and No Growth – and used analysis considers the potential for levee failure through three fragility scenarios that reflect the them to compare damage reduction estimates of the structural and nonstructural risk reduction probability of levee or floodwall failure due to projects under consideration. The Historic Growth three mechanisms - seepage, slope stability, and scenario assumed an annual coast wide growth overtopping. rate of 0.67%, which is equal to the annual rate See Appendix C, Attachment C3-25, Storm of population growth from 1990 to 2000. The Surge and Risk Assessment, to read a detailed Concentrated Growth scenario also assumes explanation of CPRA's process and methodology an annual coast wide growth rate of 0.67%, for evaluating risk. but it shifts the population away from areas

EVEL SE	SUBSIDENCE	STORM FREQUENCY	AVG STORM INTENSITY
ASTAL I	MASTER PLAN		
41′	20% OF RANGE	-28%	+10.0%
07′	20% OF RANGE	-14%	+12.5%
72′	50% OF RANGE	0%	+15.0%

FUTURE WITHOUT ACTION

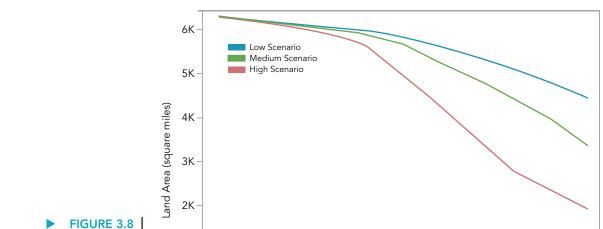
PREDICTED LAND CHANGE OVER THE NEXT 50 YEARS WITH NO ADDITIONAL ACTION

Because Louisiana's coast is a dynamic, everchanging system, the conditions 50 years from now will be different from those today. In addition, many projects included in the master plan will not be implemented for several years, or even decades, as further design is undertaken and funding is obtained. Given these uncertainties, the most accurate way to predict the effects of projects in the master plan is to compare them against the future landscape that would occur without the plan. To capture this comparison, we investigated what we called "Future Without Action" conditions for the next 50 years, meaning conditions that would be present throughout coastal Louisiana if we do nothing further to protect and restore the coast.

To estimate Future Without Action conditions, our models included projects that are already constructed, as well as projects that will be built in the near future because they have received construction funding. Public entities, like levee districts and port authorities, as well as private landowners and industries such as oil and gas operators, shipyards, and manufacturing facilities, are constantly developing, mitigating, and restoring significant areas of the landscape outside the footprint of master plan projects. Additionally, dredged materials in support

of navigation and commerce is being beneficially used across our coast. CPRA is supportive of these efforts, but given the uncertainty as to what, where, and when projects will be built, we are unable to account for and include these projects in our Future Without Action analysis. See Appendix A, Project Definition, and CPRA's Annual Plan to learn more about how CPRA tracks projects.

Under the Low Environmental Scenario, 1,207 square miles could be lost over 50 years. Under the Medium Scenario, 2,254 square miles could be lost. Under the High Scenario, 4,123 square miles could be lost. This predicted land loss is in addition to the nearly 1,900 square miles of land area lost between 1932 and 2010. While land loss is occurring in most of coastal Louisiana, the Atchafalaya River Delta, Wax Lake Outlet, and areas near Fort St. Philip and West Bay along the Lower Mississippi River provide evidence that coastal landscapes can be created in the face of rising sea levels and subsidence. These locations are examples of the power of nature and the natural processes CPRA seeks to restore through restoration efforts. The 2017 Coastal Master Plan includes sediment diversion projects that aim to replicate these land building processes.



This graph shows the range of total land loss coastal Louisiana could experience over the next 50 years if we take no additional action.

POTENTIAL LAND LOSS OVER THE NEXT 50 YEARS

30

25

20

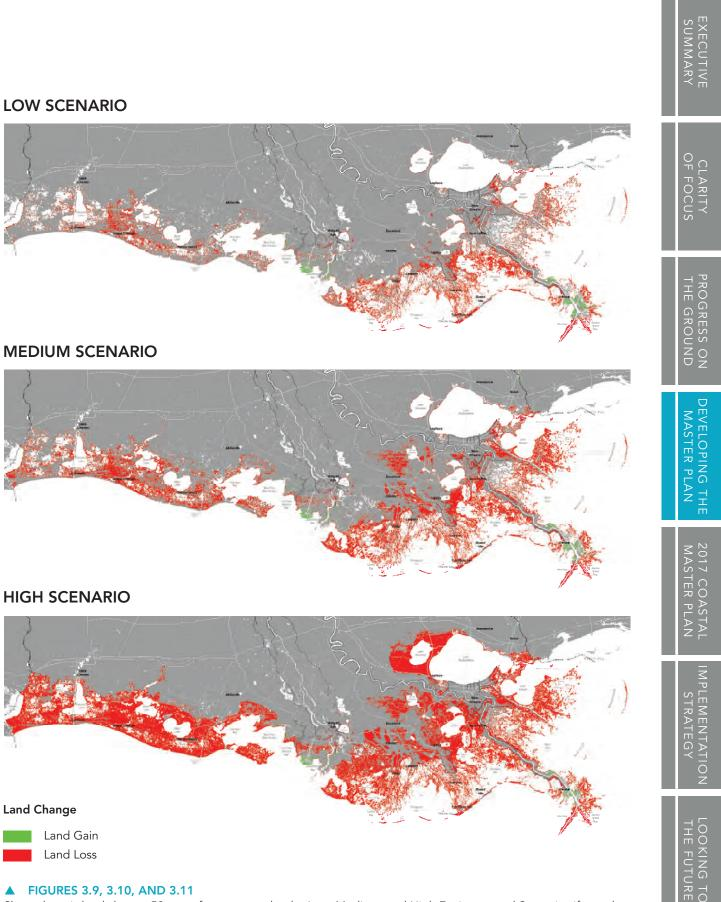
35

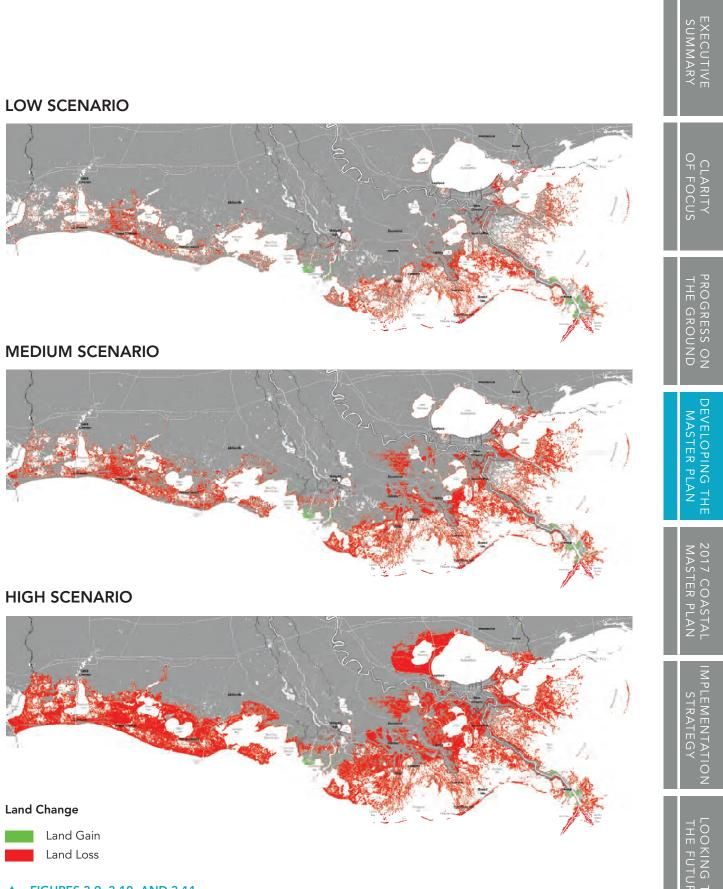
40

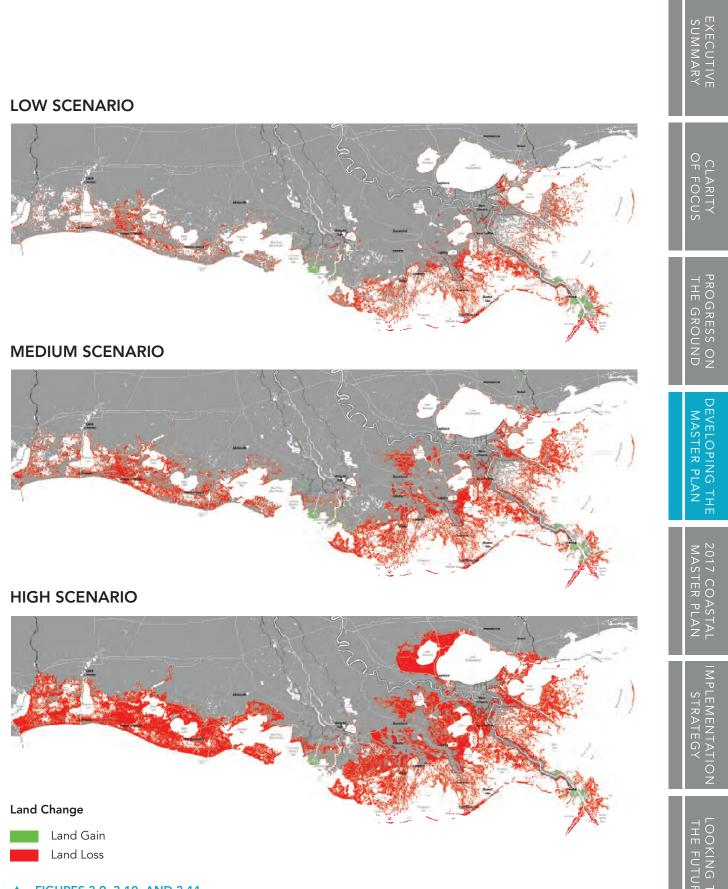
50

45

1K · 0K 10 15









▲ FIGURES 3.9, 3.10, AND 3.11

Shown here is land change 50 years from now under the Low, Medium, and High Environmental Scenarios if we take no additional action. Red indicates areas predicted to be lost, and green indicates areas where land would be created.

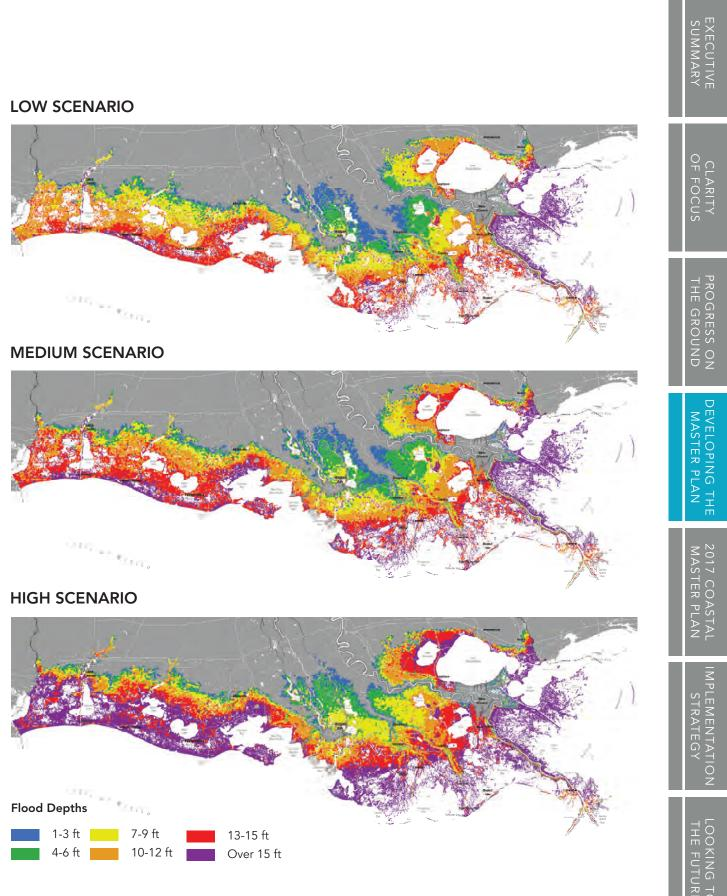
FLOOD RISK TO OUR COMMUNITIES

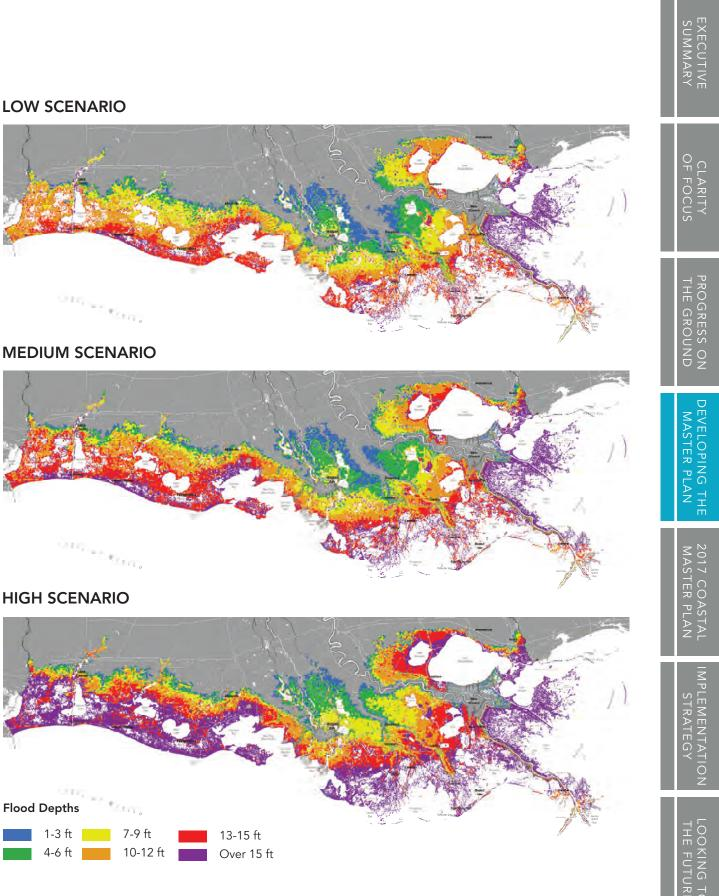
PREDICTED FUTURE RISK FROM A 100-YEAR FLOOD EVENT WITH NO ADDITIONAL ACTION

Flood depths increase in the future as we lose our natural defenses. While many of our major urban centers such as metro New Orleans, the North Shore, and Lake Charles are projected to undergo significant increases in flood depths, it will be the low-lying areas of the coast which see the most pronounced changes. For example, in 50 years, Houma could see 5 to 9 feet of flooding, Lafitte could see 10 to 15 feet of flooding, and Cameron could see over 15 feet of flooding from a 100year flood event. Expected annual damage from storm surge based flooding events could be over seven times greater in the future if nothing else is done.

> Low Scenario Medium Scenario

High Scenario







EXPECTED ANNUAL DAMAGE FROM FLOODING **OVER THE NEXT 50 YEARS**

FIGURE 3.12

\$20B

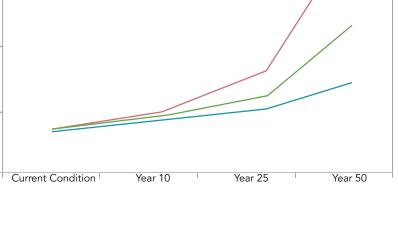
\$15B-

\$10B-

\$5B-

\$0 -

This graph shows the range of direct economic damage from flooding coastal Louisiana could experience over the next 50 years if we take no additional action. Expected annual damage under initial conditions is approximately \$2.7 billion. In 50 years, coast wide expected annual damage could reach approximately \$6.7 billion under the Low Scenario, \$12 billion under the Medium Scenario, and \$19.9 billion under the High Scenario.



FIGURES 3.13, 3.14, and 3.15 Shown here are flood depths 50 years from now under the Low, Medium, and High Environmental Scenarios if we take no additional action.

COMMUNITY FLOODING IMPACTS

Low-lying Louisiana communities are affected by flooding that comes from weather fronts and high tides many times a year, impacting roads, homes, and businesses. These events are expected to increase as our coast degrades and sea levels rise.

25-year time horizon. Ten communities will be particularly vulnerable to flooding in the next 25 years, assuming a Future Without Action, a Medium Environmental Scenario for sea level rise, and not counting the effects from future hurricane damage. These communities include Cocodrie; Delacroix; Grand Isle; Isle de Jean Charles; Kraemer, Lafitte, Crown Point, and Barataria; Leeville; Lower Pointe Aux Chenes; Paradis; and Venice.

50-year time horizon. Eleven communities are expected to be dramatically changed by flooding in the next 50 years, assuming a Future Without Action and a Medium Environmental Scenario for sea level rise, and not counting the effects from future hurricane damage. These communities include Cocodrie; Delacroix; Dulac; Grand Isle; Isle de Jean Charles; Kraemer; Lafitte, Crown Point, and Barataria; Leeville; Lower Pointe Aux Chenes; Paradis; and Venice.

Of course, we do not propose a "no action" future. Much can be done to reduce flooding risk for many of these communities through implementation of structural and nonstructural risk reduction projects. Nevertheless, some communities may decide to move, and we will all have to work together - residents, state and local agencies, and funders – to decide how relocation should happen. For example, CPRA can share detailed information on risk through its Master Plan Data Viewer and meet with communities to explain what our projections tell us about future trends.







tesy of Alysha Jordan, Jocelyn Augustino, ana Sea Grant, respectivel Flooding in Crown Point, New Orleans, and Mandeville, LA, respectively

EVEN WITH THE BEST AVAILABLE DATA, THERE ARE LIMITATIONS TO PREDICTING FUTURE CONDITIONS

PREDICTING FUTURE CONDITIONS

CPRA and its partners base analyses on the best by a wide range of factors including changes to available data for sea level rise, subsidence, and the national and regional economy, changes to the other environmental drivers. It is important to note coastal landscape itself, other population trends, that no one can predict with absolute certainty and the potential for future uncertainties. how these environmental drivers may change in INDIVIDUAL PROJECT MODELING AND the future. Therefore, the scenarios and Future Without Action analyses are not meant to be **ALTERNATIVE MODELING** absolute predictions and are not meant to capture As part of the development of the 2017 Coastal extreme or unforeseen events, or tipping points. Master Plan, modeling data from individual Rather, they provide a comparative baseline for projects were used to assess the effects of assessing the relative benefits of projects considered each restoration and risk reduction project on for inclusion in the master plan across a range of Louisiana's coast over the next 50 years. different environmental futures. For example, we have to make assumptions about future Mississippi Combinations of potentially high-performing River flow and sediment loads and assess how projects were also evaluated to predict their changes could affect our coastal landscape. We combined effects. In some instances, we found also do not know when and where storms will that modeling an individual project resulted in impact barrier islands.

lower project outcomes than modeling the same project working in concert with other projects. Further, the risk assessment model estimates direct For example, the Calcasieu Lake Marsh Creation economic damage to physical assets along the project did not provide enduring benefits when coast, but does not consider effects on the local, considered alone, but when modeled as part regional, or national economy from coastal storms. of a group, including hydrologic restoration Risk assessment scenarios also provide a high-level and salinity control structures, the project did assessment of how critical infrastructure assets could provide benefits. These types of analyses helped be affected by flooding. The scenarios do not, us determine which projects to recommend in however, include damage to critical infrastructure, the master plan. address the functionality of critical infrastructure systems during storm events, or estimate supply Our modeling analysis also demonstrated that in some instances, levees and wetlands, when

chain impacts or broader effects on the regional and national economy. implemented together, can increase a project's effectiveness and can play an important role in Our ability to estimate economic damage is limited a large-scale flood risk reduction system. The by the accuracy of the structural inventory data. In degree of risk reduction varies with the project order to estimate economic damage from flooding type and storm size, but the benefits of marsh in future years, it would be necessary to predict the creation are important considerations in future number and location of future economic assets. There levee system planning.

is, of course, tremendous uncertainty surrounding such long-term projections, which can be influenced

EVALUATING OPTIONS

ANALYZING THE DATA

Predictive Models were used to analyze the effects of individual projects over the next 50 years for multiple future scenarios. Results from the models, along with information on the project costs, and constraints on sediment and funding availability, served as inputs to the 2017 Planning Tool, a computer-based decision support software system. The Planning Tool allowed us to compare projects on a level playing field with respect to land area built or maintained, risk reduction, effects across various metrics, and costs. It was then used to select groups of projects (or alternatives) that would build the most land and reduce the most flood risk given the constraints, while also allowing the Planning Team to examine how alternatives affected each metric. These alternatives, in turn, were analyzed by the predictive models to identify project synergies over the next 50 years leading to positive cumulative effects as more projects are placed on the landscape.

The Planning Tool presents the results of analyses through interactive visuals, which helped support deliberations among CPRA and its partners and coastal stakeholders as the 2017 Coastal Master Plan was developed and refined. It is important to note that the Planning Tool is an analytical computer program that synthesizes information so that CPRA can make the most informed decisions about which projects should be included in the master plan.

THE PLANNING TOOL SUPPORTS PROJECT **COMPARISON, AND** THE FORMULATION AND EVALUATION **OF ALTERNATIVES IN** THE 2017 COASTAL MASTER PLAN.

The tool does not make decisions, but instead reports information about the extent to which projects and alternatives meet one or more of the master plan objectives. The Planning Tool helps answer these questions:

- What is the greatest land building benefit that can be achieved given our constraints?
- How are alternatives affected by emphasis on different metrics or different funding allocations?
- Which projects are high performers under different environmental scenarios?
- Which projects or alternatives are the best performers in the near term versus the long term?

PLANNING TOOL FUNCTIONS

Comparing Projects. Compare and rank projects based on ecosystem and risk outcomes.

Formulating Alternatives. Define sets of projects to implement over 50 years that best meet Louisiana's goals for land building and risk reduction, subject to funding and sediment constraints.

Evaluating Alternatives. Evaluate key differences among alternatives and define a range of possible investment strategies consisting of the near-term and longer-term investments best suited for future conditions.

Supporting Deliberations. Present key results of Planning Tool analyses using interactive visualizations for use in deliberations with CPRA and its partners.

See Appendix D, Planning Tool, to read more about how the tool works and is used in decisionmaking processes.

LAND AREA AND FLOOD RISK REDUCTION BENEFITS ARE PRIMARY DECISION DRIVERS FOR THE MASTER PLAN

Land area and flood risk reduction decision drivers **DECIDING WHAT IS MOST IMPORTANT** are used within the Planning Tool to filter and select Determining the benefits of restoration and risk the set of projects that best build and maintain reduction projects in both the near and long term land and reduce flood risk, both in the near term based on land area built and maintained and and long term. CPRA uses land area and flood flood risk reduced is the fundamental basis of risk reduction as decision drivers because they how projects are selected. Essentially, CPRA uses are key requirements of CPRA's mission, are well understood, and simplify the analysis while allowing decision drivers to help answer these questions: flexibility for refining the plan.

Projects that build or maintain land area focus on restoring the landscape and the ecosystem. Examples include marsh creation, sediment diversions, and ridge restoration. These projects may have an added benefit of reducing flood risk, but their success is measured by how much land has been built and

maintained in the near term and long term. CPRA used metrics as criteria for evaluating the effectiveness of potential projects as well as Flood risk reduction projects seek to reduce the understanding how benefits differ between projects. impacts of flooding to communities. Examples Metrics align with the 2017 Coastal Master Plan include structural protection projects such as objectives and take into consideration flood risk levees, and nonstructural projects such as elevating reduction benefits to coastal communities, as well homes. These projects are evaluated by how as the ability of projects to support habitats and well they reduce expected annual damage for a enhance natural processes. Metrics are derived particular area. Expected annual damage measures by combining model outputs together in different the average damage anticipated to occur from a ways to more directly show how projects and storm surge based flooding event from a Category alternatives link to the master plan objectives. See 1 or greater storm in any given year, taking into Appendix C, Attachment C4-11, Metrics Report, account both the expected damage and the overall for details on how the metrics were calculated. chance of such a storm occurring.



Photo courtesy of Louisiana Sea Grant

- 1. How well do potential restoration projects build new land or maintain the land we already have?
- 2. How well do potential risk reduction projects reduce flood risk?

CONSIDERING METRICS

Flooding costs are not just about dollars and cents. When a home or business floods, people suffer. They lose family treasures, they lose sleep, and they lose precious time trying to get back to a starting point that is threatened by each new flood. Even when there is a respite from disaster, coastal residents must live with the question of whether they and their homes will be safe in the long run.

METRICS HELP IDENTIFY PROJECTS THAT MEET THE MASTER PLAN'S DIVERSE **OBJECTIVES**



Sustainability of Land considers both progress toward building land and the long-term trajectory of land building.



Support for Navigation considers the potential effects of projects on navigability of shallow and deep draft federally authorized channels.



Support for Traditional Fishing Communities considers the potential of projects to reduce damage to non-residential, residential, and infrastructure assets within a traditional fishing community, and the availability of habitat for the representative species needed by the community.



Support for Oil and Gas Activities and Communities considers damage to nonresidential, residential, and infrastructure assets within an oil and gas community and land area within the region.



Support for Agricultural Communities considers damage to non-residential, residential, and infrastructure assets within agricultural communities and potential for continued agricultural practice.



Use of Natural Processes considers the degree to which a project type establishes natural process connections within the coast, the use of sediment from outside the coastal system, and the degree to which a project impedes existing natural process connections.



Flood Protection of Historic Properties considers the ability of projects to improve flood risk protection for archaeological sites and historic properties, historic sites, and historic districts.



Flood Protection of Strategic Assets considers the proportion of locally and nationally important assets protected by a project.



Social Vulnerability considers the presence and location of socially vulnerable groups and how projects may impact these populations.



Ecosystem Metrics consider the ability of projects to create or maintain suitable habitat for various species, as well as the effects of projects on biomass for fish and shellfish communities across the coast over time.

CONSTRAINTS

In addition to the decision drivers and metrics that helped CPRA evaluate projects, constraints also influenced which potential projects could be included in the 2017 Coastal Master Plan. The 2017 Coastal Master Plan is constrained by the availability of sediment and funding over the next 50 years. Some projects require dredged sediment for construction, but only so much sediment is available from each borrow area. Mississippi River-based sources of sediment are renewable approximately every five years, while other borrow areas are not considered renewable. All projects require funding to plan, implement, operate, and maintain into the future. Therefore, funding constraints represent assumptions about future funding streams for risk reduction and restoration projects across multiple project implementation periods. CPRA takes into consideration both the availability of sediment and funding over a 50-year period when evaluating and selecting potential projects.

LOOKING AT TIMELINES

The 2017 Planning Tool helps determine the order in which projects should be implemented over the next 50 years by answering the questions:

- What projects are most effective in the near term versus long term?
- How should projects be sequenced to maximize near-term and long-term benefits?

The Planning Tool evaluates the effects of projects and alternatives over a 50-year period – from initial conditions to 50 years into the future. In this way, the Planning Tool identifies optimal restoration projects to implement during the first 10 years, the next 20 years, and after 30 years have passed, as well as optimal risk reduction projects to implement during the first 30 years, and the 20 years that follow.

RESTORATION PROJECT IMPLEMENTATION PERIODS

Implementation Period 1: Years 1 to 10

Assumes projects will begin engineering and design in year 1 and accrue costs from that year forward.

Implementation Period 2: Years 11 to 30

Assumes projects will begin engineering and design in year 11 and accrue costs from that year forward.

Implementation Period 3: Years 31 to 50

Assumes projects will begin engineering and design in year 31 and accrue costs from that year forward.

RISK REDUCTION PROJECT IMPLEMENTATION **PERIODS**

Implementation Period 1: Years 1 to 30

Assumes projects will begin engineering and design in year 1 and accrue costs from that year forward.

Implementation Period 2: Years 31 to 50

Assumes projects will begin engineering and design in year 31 and accrue costs from that year forward.

	SUMMARY	EXECUTIVE	
	OF FOCUS	CLARITY	
	THE GROUND	PROGRESS ON	
	MASTER PLAN	DEVELOPING THE	
	MASTER PLAN	2017 COASTAL	
	STRATEGY	IMPLEMENTATION	
	THE FUTURE	LOOKING TO	

SETTING A BUDGET

When setting a budget constraint for the master plan, CPRA used the Planning Tool to analyze funding scenarios to examine how changes in the amount of funding and its timing affected the amount of land that could be built or the amount of risk reduction that could be achieved over the 50-year planning period. Budgets of \$40 billion, \$50 billion, and \$60 billion were investigated. While increasing the budget from \$40 billion to \$50 billion improved land building and risk reduction outcomes, increasing the budget to \$60 billion did not result in a commensurate increase in land building or risk reduction. The analysis showed that for the set of projects examined, the most beneficial and cost-effective projects were selected with a budget of \$50 billion. As a result, the \$50 billion budget was used to constrain the selection of projects for the 2017 plan.

For the 2012 Coastal Master Plan, funding was allocated equally over the 50-year period of analysis; however, for 2017, the budget was front-loaded for the first 30 years because the near-term funding picture has become clearer since 2012 and, more importantly, because there is an urgent need for action. Consequently, the majority of funds were allocated to the first and second implementation periods with a 50-50 split between restoration and risk reduction project funding.

Since the state will not possess all \$50 billion at once, projects are prioritized to implement the most cost-effective projects first while continually advocating for additional funds to implement

additional projects. Although the master plan is estimated to cost \$50 billion in present-day dollars, it will cost more over the full 50-year period. Operations and maintenance costs associated with projects include an inflation rate of 2.5% annually over the project's lifespan. By utilizing this methodology, analyses can equitably compare, select, and sequence projects over time despite uncertain revenue streams and environmental and economic scenarios. CPRA acknowledges that future investments will be needed from federal, state, and local authorities to fully fund the master plan over the coming decades.

RESTORATION/RISK REDUCTION BALANCE

When it comes to establishing a balance between restoration and risk reduction projects, CPRA splits the \$50 billion budget equally with \$25 billion going to restoration projects and \$25 billion going to risk reduction projects. Restoration and risk reduction budgets are divided equally since these two decision drivers are equally weighted within the Planning Tool. Within this framework, there is a further breakdown that seeks to establish a balance between near-term and long-term project effects for both restoration and risk reduction. The master plan seeks to satisfy principles of sustainable and long-term solutions while also recognizing the urgent need for action. Some near-term projects, such as dredging or shoreline armoring, offer immediate benefits in the near term but might not be on the landscape for the long term. Some long-term projects, such as diversions that build land over time, may take several years to realize their benefits.

USING SCENARIOS also lead to some regret. Nevertheless, the results of the preliminary analysis molded our view that it In addition to considering the sequencing of projects is prudent to conservatively plan for unfavorable based on near-term and long-term benefits and the conditions, but hope for a more favorable future. funding constraint, CPRA uses the Planning Tool Our belief in planning for severe conditions in the to understand the predicted outcomes of projects future is founded on trends we have observed in under the Low, Medium, and High Environmental the global scientific community's predictions on Scenarios. This analysis, in turn, helps CPRA identify sea level rise: with each new release of predictions, which environmental scenario to use in developing anticipated sea level rise rates increase. By using the master plan. the High Environmental Scenario to guide decision making, the 2017 Coastal Master Plan includes We compared outcomes from the individual Environmental Scenario is realized.

projects that will perform well even if the High project analysis across the Low, Medium, and High Environmental Scenarios. This analysis is valuable since all scenarios could plausibly occur Once near-term funding and the optimal scenario in the future, and we needed to understand the to plan for became clear, we focused our efforts implications of anticipating one possible future but on selecting and sequencing projects both for the experiencing another. By comparing outcomes across near term and over the next 50 years. Funding for each scenario, the analysis revealed that there are many restoration projects may be available through tradeoffs in benefits if we plan for one scenario but the allocation of Deepwater Horizon Oil Spill funds; a different scenario actually occurs. For instance, therefore, the certainty associated with this and conservatively planning for the most unfavorable other near-term funding sources was an important conditions (the High Environmental Scenario), but factor in CPRA's decision-making process. Many experiencing something more favorable, results in projects included in this analysis are already in 50 square miles more land than if the reverse was feasibility planning or engineering and design and true (planning for the Low Environmental Scenario will continue moving forward in the first 10 years and seeing something more unfavorable in the of the master plan. Refer to Chapters 4 and 5 for future). Formulating the master plan for the High discussion of projects included in the 2017 Coastal Environmental Scenario, but experiencing the Master Plan and how they will be implemented. Medium or Low Environmental Scenarios, could

GROUPING PROJECTS TOGETHER

FINDING SYNERGIES AND OPTIMIZING PROJECT SUITES

CPRA used the Planning Tool and discussions among the Planning Team to identify alternatives that would build and maintain the most land and reduce the most flood risk given the funding and sediment constraints while also benefiting other metrics. Key questions from CPRA and stakeholders were used in the Planning Tool analysis to select alternatives that emphasize different coastal conditions. These questions included the following:

- Which projects are always selected across different funding and environmental scenarios?
- How does project selection change across funding and environmental scenarios?
- How much can future land loss be reduced under different environmental and funding scenarios?
- How much future risk can be reduced under different environmental, risk, and funding scenarios?

Once alternatives were identified, the Planning Team reviewed the alternatives along with various stakeholder groups and discussed the outcomes and tough decisions that would need to be made before implementing each alternative. This process of alternative formulation was iterative with each new set of analyses, providing important information about how coast wide outcomes would change based on the group of projects included in each alternative. The team used the Planning Tool to identify a variety of alternatives. Numerous alternatives were examined to develop the master plan, such as Maximize Risk Reduction and Maximize Land Area Alternatives, and Modified Maximize Risk Reduction and Maximize Land Alternatives.

Maximize Risk Reduction and Maximize Land Area Alternatives. This first set of alternatives provided CPRA with estimates of how much risk could be reduced and how much land could be built or maintained across different funding levels and environmental scenarios, which helped CPRA focus on a single funding level (\$25 billion for risk reduction projects and \$25 billion for restoration projects) and one environmental scenario (High) for subsequent alternatives.

Modified Maximize Risk Reduction and Maximize Land Alternatives. Based on the results of the previous set of alternatives, CPRA developed this modified set of alternatives to reflect ongoing CPRA activities. For example, diversion projects that already have funding allocated for planning or engineering and design were designated for implementation in the first period. This recognizes the urgency to make progress on large-scale restoration solutions in the near term. A similar approach was taken for risk reduction projects that have a federal authorization.

DECISION POINTS

WE USE SCIENCE AND PUBLIC INPUT TO INFORM THE MASTER PLAN

Stakeholder feedback and policy considerations are Scenario. The composition of alternatives developed important parts of the master plan's development by the Planning Tool changed depending upon process and ensure that each aspect of the master which scenario was being considered, and CPRA plan will address real world situations and will be reviewed the different sets of projects included in informed by stakeholder feedback. Additionally, each alternative and the estimated land area and risk programmatic guidelines create efficiency in reduction benefits of each alternative. Formulating decision making for situations where uncertainty alternatives based on the High Environmental is high and the tools, data, and timing available Scenarios, and experiencing something better, for analysis are limited. Programmatic guidelines results in less regret than if the converse was true. enable CPRA to guide and define future master As a result, alternative formulation was based on the High Environmental Scenario. plan investments.

Ultimately, the master plan is limited to actions the Near-Term and Long-Term Results. Projects were state and its partners can perform and oversee now. analyzed to determine which would build the most With each iteration of the master plan, CPRA is land in the near term and long term, placing equal dedicated to expanding Louisiana's ability to develop emphasis on each term. innovative strategies that assist communities in Policy Adjusted Alternatives. In some cases, addressing flood risk and maximize the effectiveness project implementation periods were designated to of the master plan.

POLICY CONSIDERATIONS

CPRA uses information from the Planning Tool to determine the degree to which restoration and risk reduction projects build and maintain land and reduce risk in the near term and long term. The individual projects are then combined into alternatives based on how well they perform under risk reduction projects for the master plan.

In any planning process, there are often limitations constraints for each scenario. Following is a summary to the tools and data available at the time when of considerations used to select restoration and analyses are performed. In other cases, the timing or magnitude of future environmental or geomorphic uncertainties, such as hurricane events, cannot Overall Funding. Budgets of \$40 billion, \$50 be accurately predicted. These situations often billion, and \$60 billion were analyzed to observe require programmatic guidelines to foster efficient whether break points existed based on allowable assignment of funds to projects and programs. expenditures. The analysis showed that, for the The discussion below is intended to detail several set of projects examined, the most beneficial CPRA programmatic decisions that will guide and and cost-effective projects were selected with define future state investment. a budget of \$50 billion.

The Future of Barrier Islands. Louisiana has invested Funding Split. The balance of funding between hundreds of millions of dollars over the past two projects designed primarily for risk reduction decades restoring its barrier islands and shorelines versus projects designed for coastal restoration and plans to continue to invest in rebuilding these was analyzed. An equal split of \$25 billion each features. Unlike the 2012 Coastal Master Plan, which for restoration and risk reduction was determined called for restoration of specific barrier islands, the to provide the appropriate balance. 2017 Coastal Master Plan recommends funding

ensure that progress continues on projects that have funding and are underway. Under some alternatives, the project was selected in the second or third period, but was designated for the first so that work could continue.

CONSIDERING THE BIG PICTURE

Louisiana's Barrier Island Program, which CPRA is currently developing. Rather than recommending specific barrier island and shoreline projects and assigning them to a certain implementation period, CPRA intends to restore the Terrebonne, Timbalier, and Barataria barrier islands and shorelines as part of a regular rebuilding program. This will allow monitoring and assessment of these critical features to drive project investment and for CPRA to be able to nimbly react when catastrophic events like future hurricanes impact these areas. This decision was informed through the 2017 modeling effort; model results indicated that, under the High Environmental Scenario, recently restored barrier islands and shorelines tended to survive. One and a half billion dollars of the \$25 billion restoration budget has been identified to fund the Barrier Island Program.

Lake Charles Flood Protection. The Lake Charles area is Louisiana's fastest-growing industrial corridor and is strategic not only to the state, but also to the nation for its petrochemical facilities. It is the location of ongoing investments in industrial infrastructure. As was similarly described in the 2012 Coastal Master Plan, modeling results indicate that Lake Charles could experience increased future flood risk. Our analysis indicates that, under the Medium Environmental Scenario, the Cameron and Calcasieu regions could be exposed to \$293 million in expected annual damage by year 25 and \$460 million in expected annual damage by year 50 if no action is taken. We are continuing to examine how best to achieve risk reduction for the Lake Charles area, whether it be through structural and nonstructural risk reduction projects, or a combination thereof, while considering the views and findings of the local stakeholders and recently completed studies such as the Southwest Coastal Louisiana Feasibility Study conducted by USACE. The Calcasieu Nonstructural Risk Reduction Project is recommended for implementation in the first period, but more comprehensive risk reduction needs to be further explored by CPRA and stakeholders in this area in the near future.

Small-Scale Projects and Programs. CPRA often receives project submissions for local hydrologic control structures, oyster reef restoration/living

shoreline projects, and conservation partnerships. We have historically supported these efforts as evidenced through our Coastal Forest Conservation Initiative and other ongoing projects (e.g., Ducks Unlimited and North American Wetlands Conservation Act projects).

While these types of projects often satisfy our objectives of creating or maintaining land and reducing flood risk, the effects of projects such as local flap-gated culverts for salinity control, or small-scale living shoreline projects cannot be accurately captured in our current models. Therefore, we do not have these specific project types captured in the 2017 Coastal Master Plan. However, hydrologic restoration and oyster reef/ living shoreline projects are considered by CPRA to be consistent with the 2017 Coastal Master Plan, and we will continue to strategically analyze the merit of and investment in these projects on a case by case basis.

Bankline Stabilization of Navigation Channels.

In 2011, CPRA adopted by resolution an official state policy that restoration funds would not be authorized for use in federal navigation channel bank stabilization. This resolution was adopted into the master plan guidelines. The resolution states that the legal obligation for maintaining the banks of navigation channels rests with USACE. CPRA will continue to support the funding of bank stabilization measures through operation and maintenance budgets and evaluate projects involving bank stabilization on a case by case basis. The policy has become part of the Master Plan Consistency Guidelines that no more than 25% of the overall cost of a project receiving state funding may be composed of bank stabilization or shoreline protection features on navigation channels.

Consistency with Federally Authorized Studies.

CPRA has partnered with USACE on many federally authorized studies that have been completed throughout coastal Louisiana, including the LCA Ecosystem Restoration Study, the Mississippi River Gulf Outlet (MRGO) Ecosystem Restoration Feasibility Study, the Southwest Coastal Louisiana Feasibility Study, and the West Shore Lake Pontchartrain Feasibility Study. There is much common ground

between the projects identified in these efforts and those identified in the 2017 Coastal Master Plan, and our primary focus will, of course, be on those common projects. Nevertheless, if federal funds are appropriated to implement a project from one of these studies that is not specifically identified in the 2017 Coastal Master Plan, CPRA will consider partnering in its implementation. With funding being a primary constraint and impediment to our success, CPRA will work with our local and federal partners to maximize all available funding opportunities. As long as projects that are part

COMMUNITY LESSONS LEARNED

Our choice of projects for the 2017 Coastal Master Plan was developed from scientific research and from listening to coastal residents who have generations of expertise to share. We incorporated the following lessons when selecting projects for the master plan.

Make it practical. The master plan must recommend projects that build land and reduce flooding, both now and in the long term.

Certain projects are key. We have to use sediment diversions to build land in certain parts of the coast, or we risk ecosystem collapse. In the same way, levees have a place in reducing flood risk.



hoto courtesy of Lindsey Janies Photography Delacroix, LA

of these studies are consistent with the overall objectives of the master plan, the state will support and encourage those additional investments.

Operations and Maintenance of Protection Features. As part of our planning and evaluation of the overall Risk Reduction Program, CPRA assumed the HSDRRS was maintained at its authorized protection level for the life of the plan. The same assumption will be made for all future federal levees as they are implemented.

Use a mix of tools. Levees are not the only way to protect communities. In some areas, elevating homes and floodproofing businesses are more effective strategies. Similarly, the master plan's sediment diversions are located near the Mississippi or Atchafalaya Rivers. Other regions require different approaches to land building. In all, the plan uses 10 types of projects to build land and reduce flood risk.

We cannot fix everything. Some coastal residents will be able to live, work, and play in and around the coast for the foreseeable future. Communities in particularly hard hit areas, however, will have to adapt, with support from CPRA and its partner agencies.



RESPONDING TO PUBLIC INPUT

INCORPORATING FEEDBACK FROM DRAFT TO FINAL

While this master plan was developed using scientific rigor, it is also a plan for the citizens and communities of Louisiana, and it was important that their voice be heard and their opinions considered. A draft version of the master plan was released to the public for review and comment, and our team received over 1,300 comments via public hearings, email, CPRA's website, and mail. While there were different regional issues raised during each public meeting and in the comments we received, the overall tone of comments was very supportive of the level of detail, scientific analysis, and systematic approach taken by CPRA. Changes to the draft plan were made based on the feedback received at the public meetings and through public comments. We would like to thank all of those who took the time to speak with us or send a written comment. Hearing citizens' ideas firsthand is a crucial part of the master plan's development, and we sincerely appreciate the time that so many people gave to the process. To read the public hearing transcripts see Appendix G, Attachment G1, Public Hearing Transcripts. All public comments are available in Attachment G2, Public Comments.

We read, reviewed, and considered all public comments received on the 2017 Coastal Master Plan. The comments were categorized by major themes, and responses are provided on each theme listed below. Themes ranged from support of sediment diversions and suggestions for shoreline protection projects, to support for local workers and businesses as the plan is implemented. Policy and implementation related comments will help guide our thinking as we move from the plan development phase to implementation of master plan projects and programs.

PUBLIC COMMENTS – COMMON THEMES AND RESPONSES

Sediment Diversions. Many citizens commented on their support of the state's effort to continue to push for large-scale implementation of projects that build the most land and restore the natural functions of the Atchafalaya and Mississippi Rivers. Public comments focused on prioritizing sediment diversion projects and acting quickly to get these projects operational. Based on public and scientific support, it is no longer a question of whether we will do these types of diversion projects, but how quickly we will do them.

The master plan focuses on prioritizing 10 sediment diversion projects across the central and southeast coast for implementation within the first period (Years 1 to 10) and dedicates approximately \$4.2 billion to these projects. Specifically, the master plan recommends two Atchafalaya River diversions and eight Mississippi River diversions in the first implementation period. The Mid-Barataria Diversion (002.DI.102) was recently awarded federal "fast track" status from the White House, which will streamline the federal permitting process and significantly reduce the time needed to move the project to construction. CPRA will continue to move forward with urgency to finalize engineering and implementation of these priority projects in coming years.

Shoreline Protection. Based on public comment, the 2017 Coastal Master Plan now includes the Vermilion Bay and West Cote Blanche Shoreline Protection (03b.SP.06a) and the Gulf Shoreline Protection (Calcasieu River to Rockefeller; 004. SP.05a) projects. These projects will provide near-

shore rock breakwaters that will reduce wave have been completed throughout coastal Louisiana, including the LCA Ecosystem Restoration Study, energies on the Vermilion and West Cote Blanche the MRGO Ecosystem Restoration Feasibility Study, Bay shorelines and along the gulf shoreline of the Southwest Coastal Louisiana Feasibility Study, Cameron and Vermilion Parishes, respectively. and the West Shore Lake Pontchartrain Feasibility Marsh Creation. Based on public input, the Study. The state's primary focus is on the projects state has included \$90 million within the first that are recommended in these studies and included implementation period to complete planning, in the 2017 Coastal Master Plan. However, if federal engineering, and design of the Terrebonne Bay funds are appropriated to implement a project Rim Marsh Creation (03a.MC.03p) project to provide from one of these studies, CPRA will consider benefits to communities in Terrebonne Parish and partnering in its implementation.


the Morganza to the Gulf protection system.

Local Workforce Involvement. Many comments Structural Protection. Based on public comments, encouraged CPRA to utilize the local workforce in the Bayou Chene (03b.HP.13) project was added project implementation. Public input ranged from to the 2017 Coastal Master Plan. This structure requesting workforce training in water management has demonstrated on the ground results when and energy sectors, to prioritizing local, small addressing the risk of river flooding; therefore, businesses for contracting and construction jobs the state has included \$80 million for this project created by the implementation of the 2017 Coastal in the first implementation period. Master Plan. The state understands the vital need to invest in the local workforce and local businesses Nonstructural Risk Reduction. Many citizen and is considering the best method to involve those comments were provided in support of the parties so that they may capture the benefits of nonstructural risk reduction projects recommended in the fastest-growing job sector in coastal Louisiana.

the 2017 Coastal Master Plan. The state is committed to identifying funds to implement these projects. Clarification of the process by which the Flood Risk and Resilience Program prioritizes Low to Moderate Income households and works with parishes to implement projects was added to Chapter 5. Based on public comment, the Calcasieu Nonstructural Risk Reduction (CAL.01N) project was moved from the second implementation period to the first.

Mississippi River Gulf Outlet/Federal Consistency Issues. Many comments applauded the master plan for including projects focused on restoring and protecting the ecosystem impacted by the MRGO. Numerous federally authorized studies

Miscellaneous Comments. Numerous miscellaneous comments that do not fit into a specific theme identified above were received. Some comments involved questions specific to projects or why certain sea level rise rates were selected. Other comments were not directly related to the master plan or were general statements regarding coastal restoration and protection in Louisiana. All comments were treated the same and were read, reviewed, and considered by the Planning Team.

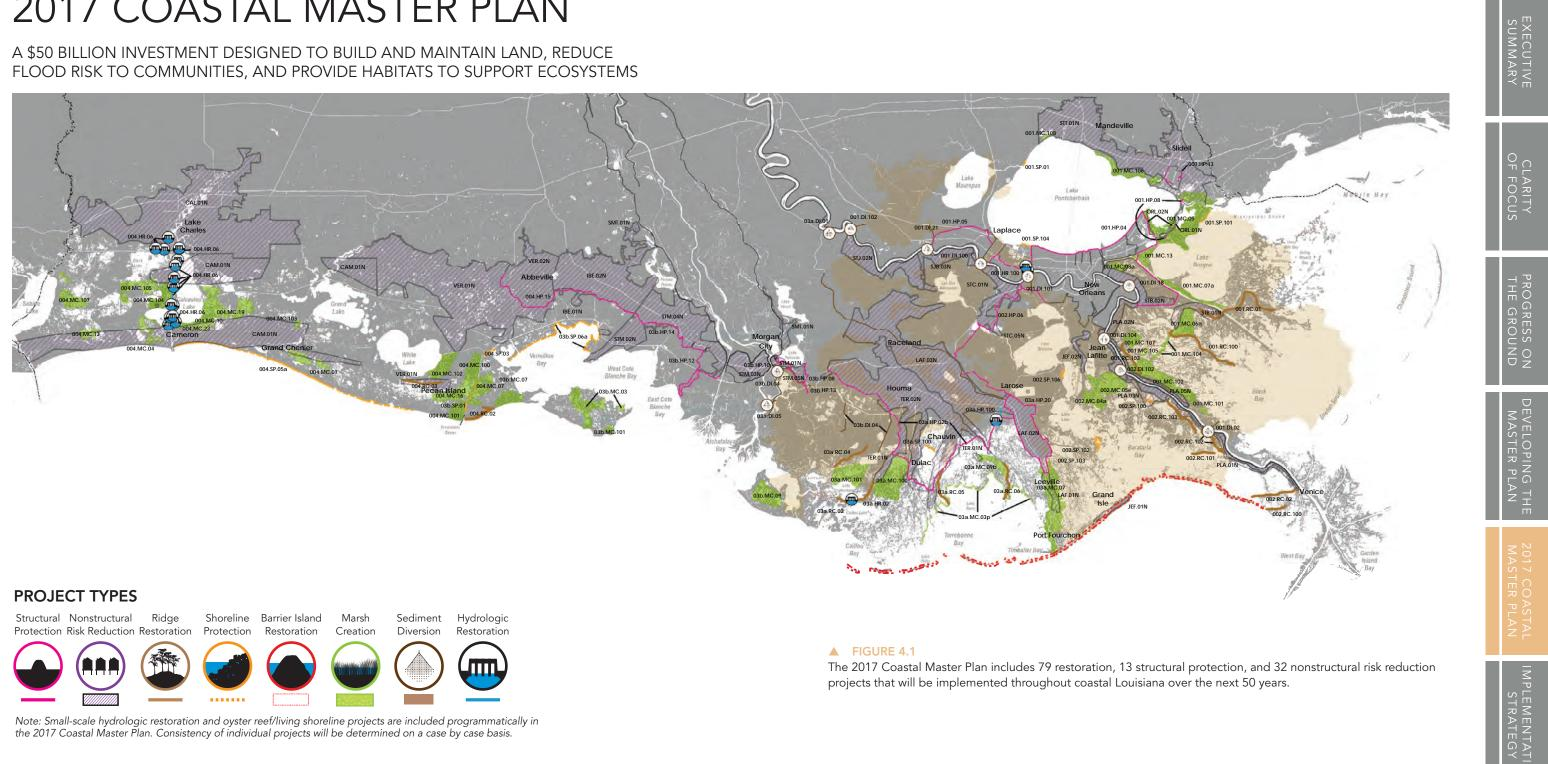


Chapter 4 2017 COASTAL MASTER PLAN

Photo courtesy of Lindsey Janies Photography Grand Liard Marsh and Ridge Restoration

• 2017 COASTAL MASTER PLAN LAND BUILT OR MAINTAINED • COAST WIDE LAND BENEFITS • FLOOD RISK REDUCTION BENEFITS COAST WIDE RISK REDUCTION • WHAT THE PLAN DELIVERS • HIGH SCENARIO BENEFITS • SOUTHWEST COAST PROJECTS • CENTRAL COAST PROJECTS • SOUTHEAST COAST PROJECTS

2017 COASTAL MASTER PLAN





2017 COASTAL MASTER PLAN PROJECTS

The 2017 Coastal Master Plan identifies projects designed to build and maintain land, reduce flood risk to our citizens and communities, and provide habitats to support ecosystems. These projects were selected with a comprehensive, long-term focus and commitment to balancing the diverse objectives of the master plan. Beyond the projects, the master plan acknowledges that our coast is

dynamic and additional adaptation will be required by individuals, businesses, and government if we are to continue to live, work, and play in coastal Louisiana. The plan provides a foundation for coordinating local, state, and federal responses to our coastal land loss crisis and potential threats from storm surge events.

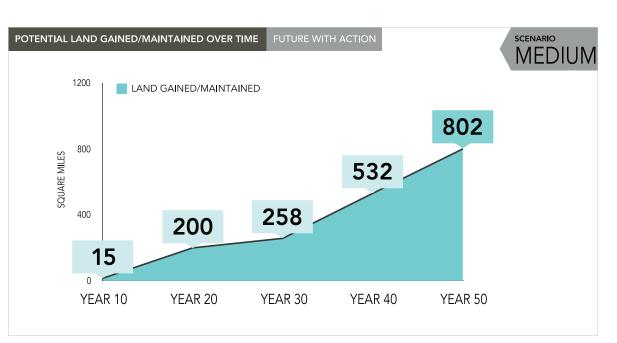
THE PLAN RECOMMENDS 124 PROJECTS THAT BUILD OR MAINTAIN MORE THAN 800 SQUARE MILES OF LAND AND REDUCE EXPECTED DAMAGE BY \$8.3 BILLION ANNUALLY BY YEAR 50, WHICH EQUATES TO MORE THAN \$150 BILLION OVER THE NEXT 50 YEARS.

LOOKING TO THE FUTURI

LAND BUILT OR MAINTAINED

MASTER PLAN RESTORATION PROJECTS BENEFIT 800 SQUARE MILES

It is expected that the restoration projects in the 2017 Coastal Master Plan will build and maintain approximately 800 square miles of land by year 50, as shown on Figure 4.3. In some areas, such as the Upper Pontchartrain and Upper Barataria regions, we expect land areas to be largely maintained with implementation of the 2017 Coastal Master Plan, while in other areas, such as the Bird's Foot Delta, we anticipate land areas to greatly diminish.



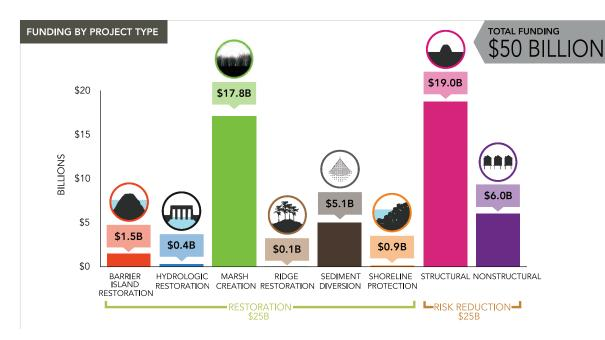
▲ FIGURE 4.3

By the end of 50 years, restoration projects in the 2017 Coastal Master Plan have the potential to maintain or create approximately 800 square miles of land under the Medium Environmental Scenario as compared to Future Without Action. The land building benefits provided by many of the restoration projects will continue beyond 50 years. These long-term benefits will continue to support the needs of people in and around Louisiana's coast.

FUNDING ALLOCATION ACROSS PROJECTS

Our plan represents a step forward in our understanding of Louisiana's coastal ecosystem and the restoration and risk reduction projects necessary to reduce coastal flood risk, promote viable ecosystems, provide habitats, strengthen communities, and support businesses and industries.

Equal funding of \$25 billion is allocated to restoration and risk reduction projects, and project selection is based on a project's effectiveness in providing near- and long-term land area or risk reduction benefits within the funding constraint. More than two thirds of the investment in restoration is directed to marsh creation projects, while structural protection projects receive the largest investment of risk reduction funds.

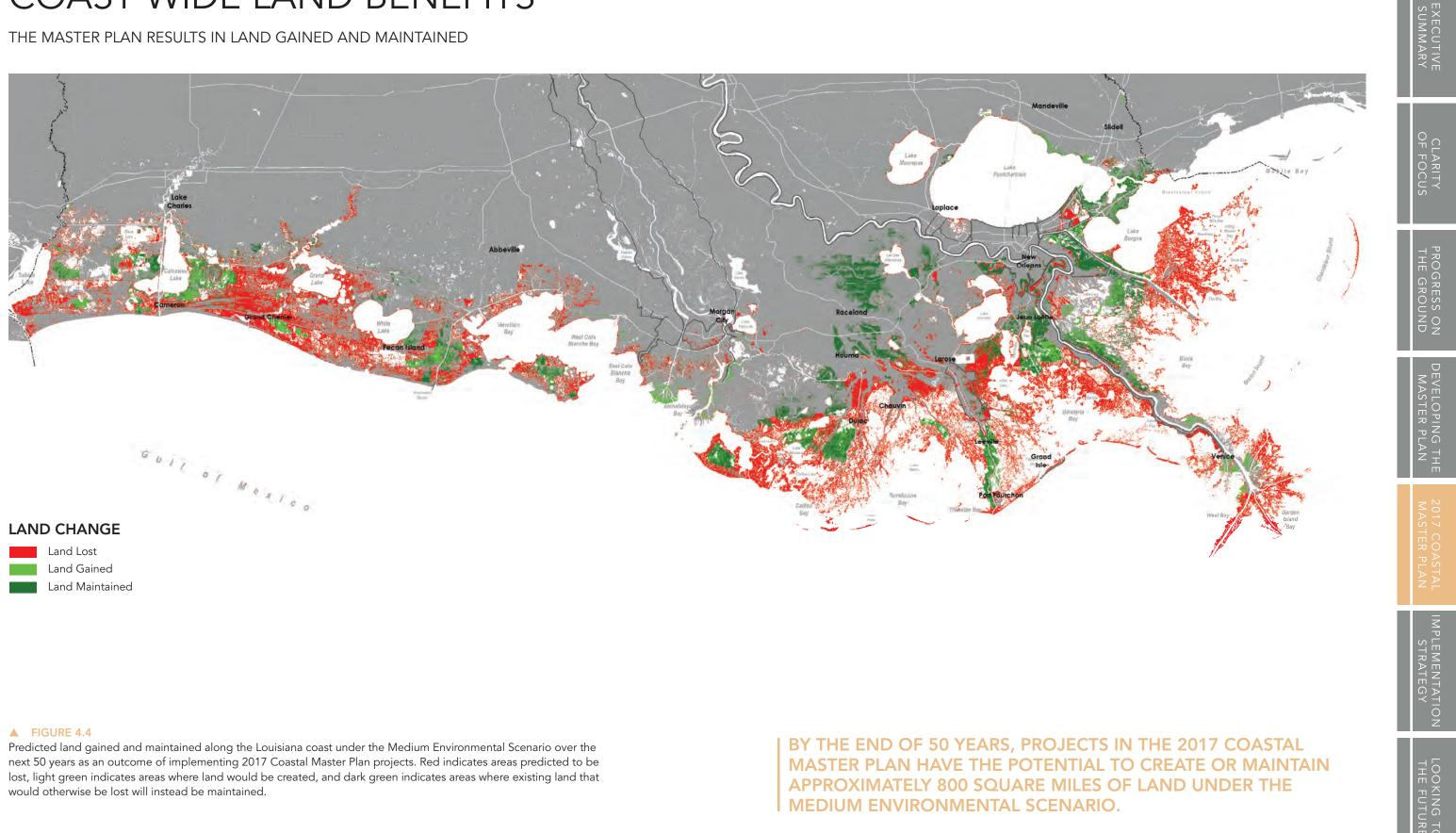


▲ FIGURE 4.2

The 2017 Coastal Master Plan includes the nation's largest investment in marsh creation using dredged material and sediment diversion projects, both of which will provide land building benefits for areas in dire need. The diversity of projects reflects the need to use all tools available to us, and to construct projects that build land and reduce risk in the near term while also investing in projects like sediment diversions and structural protection projects that provide long-term benefits.



COAST WIDE LAND BENEFITS

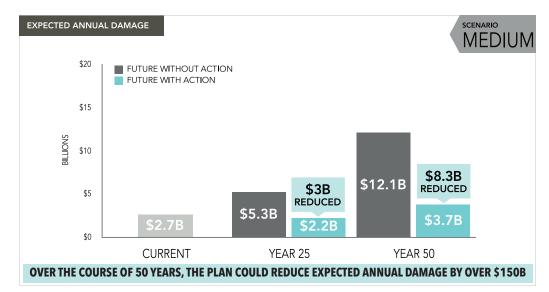


FLOOD RISK REDUCTION BENEFITS

THE MASTER PLAN REDUCES EXPECTED ANNUAL DAMAGE ACROSS THE COAST

Louisiana's coastal communities are no strangers to storm surge based flooding. We cannot eliminate the impacts of storms, but we can take steps to significantly reduce their impacts. If we do nothing more than we have done to date, we could experience annual economic damage from coast wide flooding ranging from \$5.3 billion at year 25 to \$12 billion at year 50, as shown on Figure 4.7. In contrast, if we take steps to restore and protect our coast, we could prevent \$3 billion

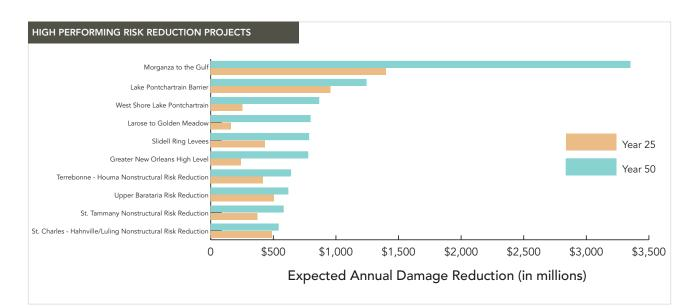
at year 25 and \$8.3 billion at year 50 in direct asset damage to individuals, communities, and industry with implementation of the 2017 Coastal Master Plan. Over the course of 50 years, the plan could reduce damage by more than a total of \$150 billion. These estimates do not account for natural disaster response and recovery costs, which during the 2005 hurricane season alone totaled more than \$250 billion.



▲ FIGURE 4.5

Projects in the 2017 Coastal Master Plan would reduce expected annual damage from flooding throughout Louisiana's coast. For example, at year 50, the plan could reduce expected annual damage by up to \$8.3 billion annually under the Medium Environmental Scenario as compared to Future Without Action. Over the course of 50 years, the plan could reduce damage by more than a total of \$150 billion under the Medium Environmental Scenario.

The 2017 Coastal Master Plan includes projects that will effectively reduce flood damage coast wide by varying levels. Communities along the rim of Lake Pontchartrain and Lake Borgne, especially Slidell, Lacombe, Mandeville, Madisonville, and Ruddock; and communities associated with the Upper Barataria Basin, especially Des Allemands, Kraemer, and Chackbay, will benefit from implementation of structural protection projects. Coastal communities and areas outside of the major levee systems, such as Lafitte, Lower Terrebonne, the west bank of Plaquemines and St. Bernard Parishes, the Chenier Plain, Cameron, Pecan Island, Hackberry, Sulphur,



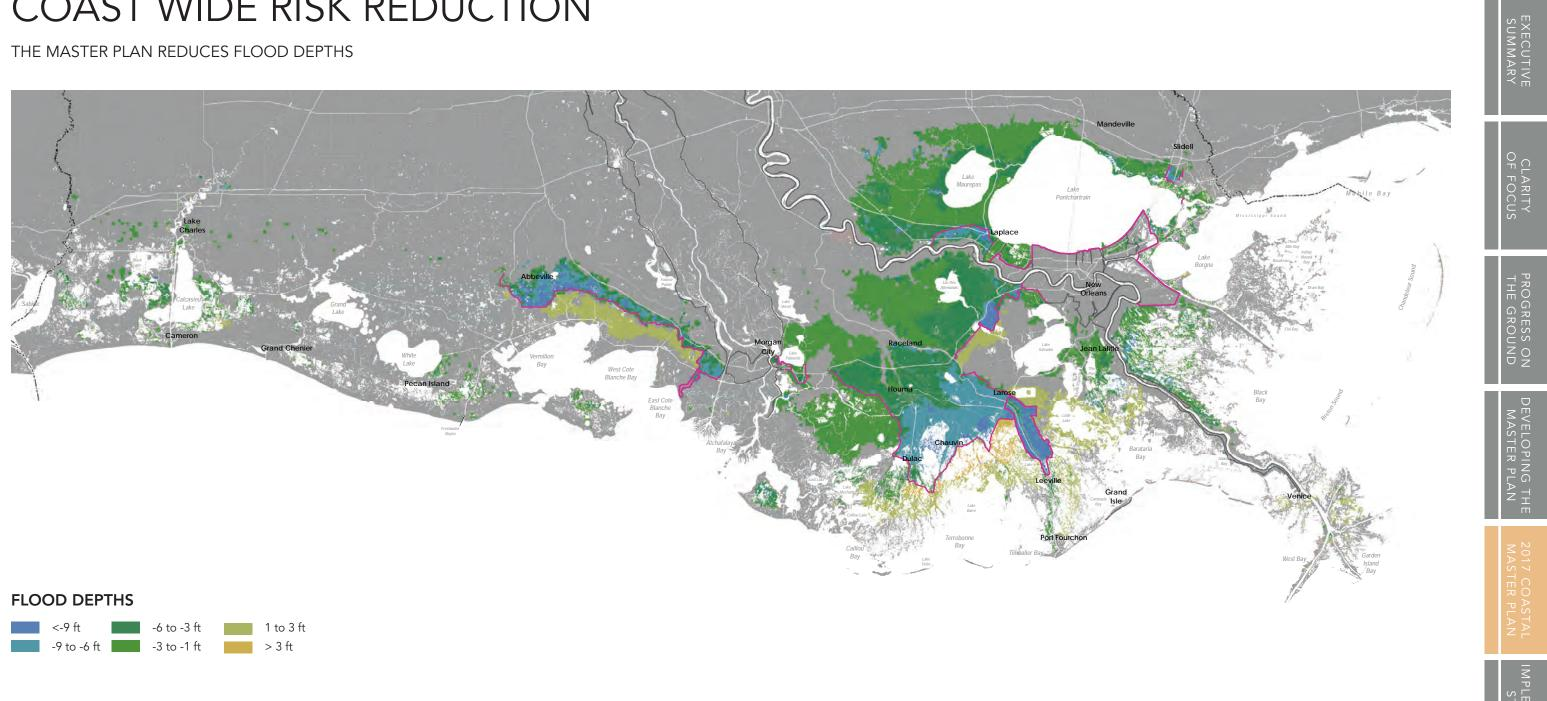
▲ FIGURE 4.6

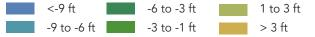
The 2017 Coastal Master Plan includes key, high-performing risk reduction projects that reduce damage both in the near and long term. These projects are shown here with predicted expected annual damage reduced at year 25 and year 50.

and Lake Charles, will benefit from implementation of nonstructural risk reduction measures. Additionally, the 2017 Coastal Master Plan identifies many locations where structural and nonstructural projects will be implemented in concert to provide risk reduction.

The risk reduction projects that performed best in terms of their ability to reduce storm surge based flood risk in the near term or the long term are identified on Figure 4.8. Both structural and nonstructural projects are included in this list of the highest performing projects.

COAST WIDE RISK REDUCTION





▲ FIGURE 4.7

Outcomes of master plan projects on flood depths at year 50 under the Medium Environmental Scenario by comparing the master plan's projects to a future where we take no further action to improve our flood defenses. For instance, flood depths could be reduced by 5 feet in Houma, and as much as 5 to 10 feet in areas like Laplace, Des Allemands, Larose, Golden Meadow, and along the Hwy 90 corridor from Delcambre to Franklin.

MASTER PLAN PROJECTS COULD REDUCE FLOOD DEPTHS BY UP TO 10 FEET IN SOME COMMUNITIES.

LOUISIANA'S COMPREHENSIVE MASTER PLAN FOR A SUSTAINABLE COAST 103

WHAT THE PLAN DELIVERS

- The plan dedicates nearly \$18 billion to marsh creation using dredged material, \$5 billion to sediment diversions, and more than \$2 billion to other types of restoration projects - providing land building benefits of more than 800 square miles, compared to a Future Without Action.
- The plan dedicates \$19 billion for structural protection and \$6 billion for nonstructural risk reduction; these projects will reduce expected annual damage by more than \$8.3 billion by year 50 as compared to Future Without Action and are expected to pay for themselves three times over the course of implementing the plan.
- We know our risk will increase into the future, but through a combination of structural and nonstructural risk reduction projects, we estimate that we can reduce the expected annual damage we would face from storm surge by more than 75% for the Houma, Slidell, Franklin and Charenton, Edgard, Kenner and Metairie, and Garyville regions, and by more than 90% for the Ama, Laplace and Reserve, Hahnville and Luling, Montz, Donaldsonville, Convent, Vacherie, Larose and Golden Meadow, Morgan City, Abbeville and Delcambre, and Iberia regions.
- The Flood Risk and Resilience Program focuses on proactive investments to make our communities more resilient. It recommends floodproofing more than 1,400 structures, elevating more than 22,400 structures, and the acquisition of approximately 2,400 structures in areas that are most at risk.
- The ecosystem benefits provided by the plan will support commercial and recreational fisheries and wildlife coast wide, along with other ecosystem outcomes that benefit our communities.
- The plan improves coast wide habitat for wild crawfish, largemouth bass, alligator, and mottled duck, as compared to Future Without Action conditions.
- The plan results in increased suitable habitat coast wide for species like adult bay anchovy and spotted seatrout, small juvenile white and brown shrimp, oyster, and green-winged teal, as compared to initial conditions, but reduced suitable habitat as compared to Future Without Action conditions at year 50.
- The plan results in similar coast wide suitable habitat for blue crabs, juvenile gulf menhaden, and gadwall at year 50 when compared to current or Future Without Action conditions.
- The plan provides a blueprint for action that is consistent with and supportive of other efforts like the Mabus Report, the Gulf Coast Ecosystem Restoration Task Force's Regional Ecosystem Restoration Strategy, the RESTORE Act multi-year implementation plan, the NRDA Programmatic Damage Assessment and Restoration Plan, and the mission of the NFWF. Additionally, the plan well positions Louisiana for continued state and federal investment.
- The plan provides tremendous economic development opportunities for Louisiana and its citizens. Our investment in coastal research has spurred the growth of related fields. For example, learning to live with water is central to our wetland restoration and flood risk reduction strategies. The state's interest in this subject has created a welcoming business climate for water managers who help communities reduce flooding and promote effective water management strategies.

BENEFITS AS MEASURED BY METRICS

fisheries resources used by each community.

Support for Oil and Gas Activities and Communities. Flood Protection of Strategic Assets. The The master plan benefits all communities identified master plan reduces flooding by 28% for strategic as being associated with the oil and gas industry. assets that are subject to flooding from a 50-year Expected annual damage will be reduced and storm event. more land is maintained than if we do nothing more than we have done to date.

Support for Agricultural Communities. Master plan benefits for communities like Larose/Cut Off/ Galliano/Golden Meadow, Houma, Raceland, Pecan Island, Luling/Boutte, Hahnville, and Franklin include a reduction in expected annual damage and a reduction in flooding that will help maintain appropriate salinities in agricultural areas.



Photos courtesy of Louisiana Sea Grant and Lindsey Janies Photography, respectively. Left: Shrimp boats in Dulac; Right: Agriculture production in coastal Louisiana

Support for Traditional Fishing Communities.
Master plan benefits for communities like Dulac,
Isle de Jean Charles, Chauvin, Pointe Aux Chenes,
Larose/Cut Off/Galliano/Golden Meadow, Belle
Chasse, Empire, Port Sulphur, Buras, and Venice
include a reduction in expected annual damage
and an improvement in habitat suitability for the

Use of Natural Processes. The benefits of master plan projects that promote the use of natural processes are more significant than the impacts of those that might impede natural processes.

Flood Protection of Historic Properties. The master plan reduces flooding by 33% for properties registered with the National Register of Historic Places that are subject to flooding from a 50-year storm event.

Social Vulnerability. The master plan does not disproportionately affect communities identified as vulnerable, whether that vulnerability is based on income levels; where people live (rural or urban); whether residents are very young, elderly, or non-English speaking; or whether people depend on a single natural resource for employment or sustenance.

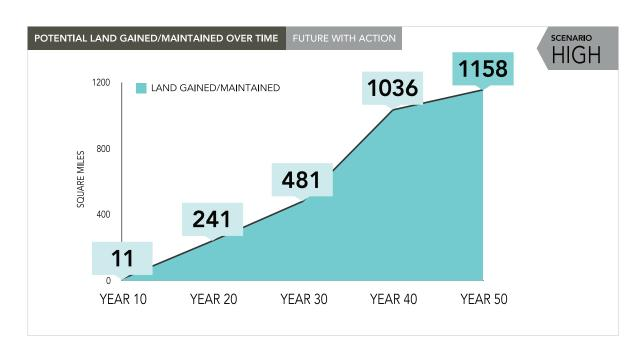


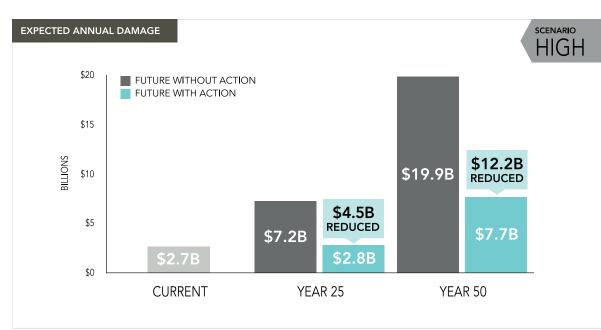


HIGH SCENARIO BENEFITS

MASTER PLAN LAND LOSS AND FLOOD RISK UNDER THE HIGH **ENVIRONMENTAL SCENARIO**

As described in Chapter 3, CPRA included three environmental scenarios in its evaluation of the predicted future landscape and the effects of master plan projects. If the predicted future landscape is similar to the High Environmental Scenario, master plan projects will provide benefits as shown on Figures 4.10 – 4.13.





▲ FIGURES 4.8 & 4.9

By the end of 50 years, restoration projects have the potential to build and maintain more than 1,100 square miles under the High Environmental Scenario as compared to Future Without Action, and risk reduction projects in the 2017 Coastal Master Plan have the potential to reduce expected annual damage by more than \$12.2 billion at year 50 under the High Environmental Scenario as compared to Future Without Action.

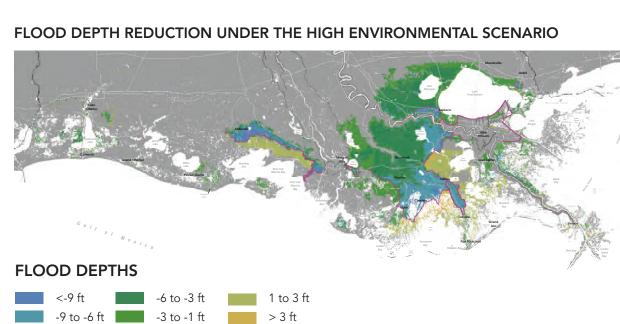
LAND GAINED AND MAINTAINED UNDER THE HIGH ENVIRONMENTAL SCENARIO



▲ FIGURE 4.10

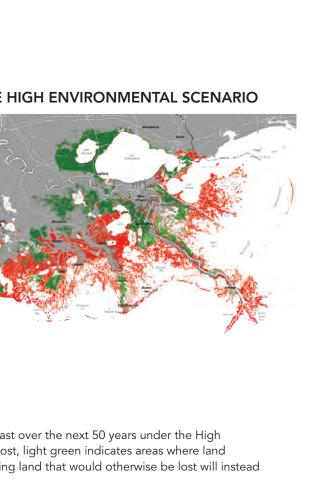
Predicted land gained and maintained along the Louisiana coast over the next 50 years under the High Environmental Scenario. Red indicates areas predicted to be lost, light green indicates areas where land would be created, and dark green indicates areas where existing land that would otherwise be lost will instead be maintained.

FLOOD DEPTH REDUCTION UNDER THE HIGH ENVIRONMENTAL SCENARIO

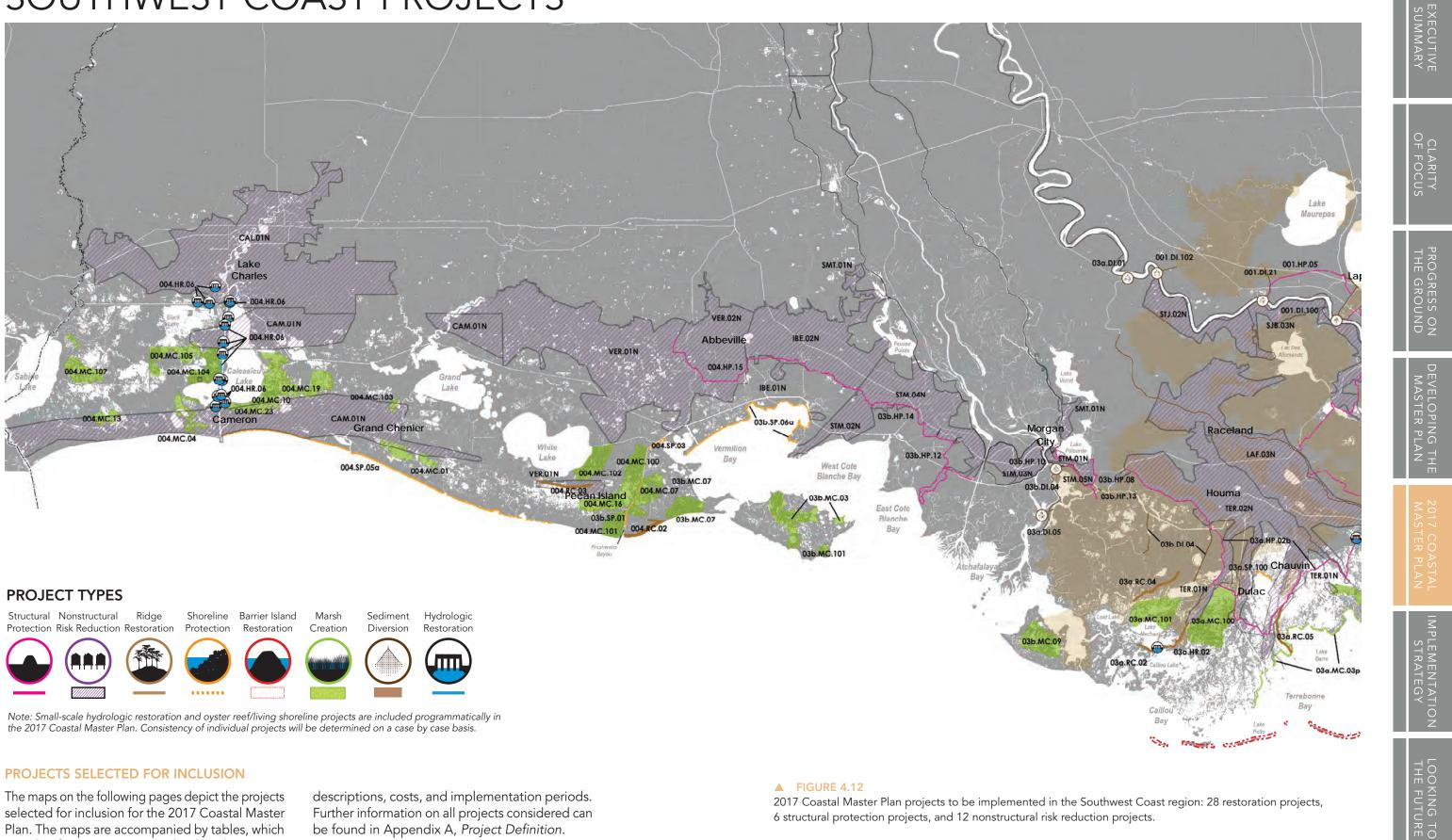


▲ **FIGURE 4.11**

Outcomes of master plan projects on flood depths at year 50 under the High Environmental Scenario by comparing the master plan's projects to a future where we take no further action on improving our flood defenses.



SOUTHWEST COAST PROJECTS





PROJECTS SELECTED FOR INCLUSION

The maps on the following pages depict the projects selected for inclusion for the 2017 Coastal Master Plan. The maps are accompanied by tables, which provide information on project details such as project

descriptions, costs, and implementation periods. Further information on all projects considered can be found in Appendix A, Project Definition.

▲ **FIGURE 4.12**

2017 Coastal Master Plan projects to be implemented in the Southwest Coast region: 28 restoration projects, 6 structural protection projects, and 12 nonstructural risk reduction projects.

Southwest Coast Projects

Project Type	Project No.	Project Description	Implementation Period	Project Costs
Hydrologic Restoration	004.HR.06	Calcasieu Ship Channel Salinity Control Measures: Construction of sill and wall structures in West Pass, East Pass, Lake Wall, Long Point Lake, Nine Mile Cut, Dugas Cut 1, Dugas Cut 2, Texaco Cut, Turner's Bay, Salt Ditch, Drainage Canal, and Choupique Bayou to prevent saltwater intrusion into the Calcasieu Ship Channel.	Years 1-10	\$262,300,000
	03b.MC.07	East Rainey Marsh Creation: Creation of approximately 6,300 acres of marsh in the eastern portion of Rainey Marsh to create new wetland habitat and restore degraded marsh.	Years 1-10	\$101,500,000
Marsh Creation	004.MC.100	Freshwater Bayou North Marsh Creation: Creation of approximately 8,900 acres of marsh in Vermilion Parish west of Freshwater Bayou to create new wetland habitat and restore degraded marsh.	Years 1-10	\$226,100,000
	004.MC.101	Freshwater Bayou South Marsh Creation: Creation of approximately 6,800 acres of marsh in Vermilion Parish west of Freshwater Bayou to create new wetland habitat and restore degraded marsh.	Years 1-10	\$87,300,000
Sediment	03a.DI.05	Atchafalaya River Diversion: Sediment diversion off the Atchafalaya River to benefit the Penchant Basin and southwest Terrebonne marshes with 30,000 cfs capacity (modeled at 26% of the Atchafalaya River flow upstream of the confluence with Bayou Shaffer).	Years 1-10	\$282,900,000
Diversion	03b.DI.04	Increase Atchafalaya Flow to Terrebonne: Dredging of the Gulf Intracoastal Waterway (GIWW) and construction of a bypass structure at the Bayou Boeuf Lock from the Atchafalaya River to Terrebonne marshes with 20,000 cfs capacity.	Years 1-10	\$397,900,000
	03b.SP.01	Freshwater Bayou Shoreline Protection (Belle Isle Canal to Lock): Shoreline protection through rock breakwaters designed to an elevation of 3.5 feet NAVD88 along approximately 36,000 feet of the east bank of Freshwater Bayou Canal from Belle Isle Canal to Freshwater Bayou Lock to preserve shoreline integrity and reduce wetland degradation from wave erosion.	Years 1-10	\$71,800,000
Shoreline	03b.SP.06a	Vermilion Bay and West Cote Blanche Bay Shoreline Protection (Critical Areas): Shoreline protection through rock breakwaters of critical areas on the east shoreline of Vermilion Bay to preserve shoreline integrity and reduce wetland degradation from wave erosion.	Years 1-10	\$155,600,000
Protection	004.SP.03	Freshwater Bayou Canal Shoreline Protection: Shoreline protection through rock breakwaters designed to an elevation of 3.5 feet NAVD88 along approximately 7,500 feet of the south bank of Freshwater Bayou Canal at Little Vermilion Bay to preserve shoreline integrity and reduce wetland degradation from wave erosion.	Years 1-10	\$14,900,000
	004.SP.05a	Gulf Shoreline Protection (Calcasieu River to Rockefeller): Shoreline protection through rock breakwaters of critical areas designed to an elevation of 3.5 feet NAVD88 along the Gulf shoreline between Calcasieu River and Freshwater Bayou to preserve shoreline integrity and reduce wetland degradation from wave erosion.	Years 1-10	\$495,400,000
Nonstructural Risk Reduction	CAL.01N	Calcasieu Nonstructural Risk Reduction: Project includes floodproofing non-residential properties where 100-year flood depths are 1-3 feet, elevating residential properties where 100-year flood depths are 3-14 feet, and acquiring residential properties where 100-year flood depths are greater than 14 feet.	Years 1-30	\$69,800,000
	CAM.01N	Cameron Nonstructural Risk Reduction: Project includes floodproofing non-residential properties where 100-year flood depths are 1-3 feet, elevating residential properties where 100-year flood depths are 3-14 feet, and acquiring residential properties where 100-year flood depths are greater than 14 feet.	Years 1-30	\$127,000,000

Project Type	Project No.	Project Description	Implementation Period	Project Costs
	IBE.01N	Iberia - Lower Nonstructural Risk Reduction: Project includes floodproofing non-residential properties where 100-year flood depths are 1-3 feet, elevating residential properties where 100-year flood depths are 3-14 feet, and acquiring residential properties where 100-year flood depths are greater than 14 feet.	Years 1-30	\$1,000,000
	IBE.02N	Iberia - Atchafalaya Nonstructural Risk Reduction: Project includes floodproofing non-residential properties where 100-year flood depths are 1-3 feet, elevating residential properties where 100-year flood depths are 3-14 feet, and acquiring residential properties where 100-year flood depths are greater than 14 feet.	Years 1-30	\$289,400,000
	SMT.01N	St. Martin Nonstructural Risk Reduction: Project includes floodproofing non-residential properties where 100-year flood depths are 1-3 feet, elevating residential properties where 100-year flood depths are 3-14 feet, and acquiring residential properties where 100-year flood depths are greater than 14 feet.	Years 1-30	\$13,200,000
Nonstructural Risk Reduction (continued)	STM.04N	St. Mary - Franklin/Charenton Nonstructural Risk Reduction: Project includes floodproofing non-residential properties where 100-year flood depths are 1-3 feet, elevating residential properties where 100-year flood depths are 3-14 feet, and acquiring residential properties where 100-year flood depths are greater than 14 feet.	Years 1-30	\$80,400,000
	STM.05N	St. Mary - Lower Nonstructural Risk Reduction: Project includes floodproofing non-residential properties where 100-year flood depths are 1-3 feet, elevating residential properties where 100-year flood depths are 3-14 feet, and acquiring residential properties where 100-year flood depths are greater than 14 feet.	Years 1-30	\$7,200,000
	VER.01N	Vermilion Nonstructural Risk Reduction: Project includes floodproofing non-residential properties where 100-year flood depths are 1-3 feet, elevating residential properties where 100-year flood depths are 3-14 feet, and acquiring residential properties where 100-year flood depths are greater than 14 feet.	Years 1-30	\$109,900,000
	VER.02N	Vermilion - Abbeville/Delcambre Nonstructural Risk Reduction: Project includes floodproofing non-residential properties where 100-year flood depths are 1-3 feet, elevating residential properties where 100-year flood depths are 3-14 feet, and acquiring residential properties where 100-year flood depths are greater than 14 feet.	Years 1-30	\$190,600,000
	03b.HP.13	Bayou Chene: Construction of a structure across Bayou Chene near Amelia.	Years 1-30	\$80,000,000
Structural	03b.HP.08	Amelia Levee Improvements: Construction of a levee to an elevation of 18 feet NAVD88 along the GIWW between Lake Palourde and the Bayou Boeuf Lock near Amelia. Project features approximately 46,400 feet of earthen levee, approximately 13,400 feet of T-wall, (4) 40-foot roller gates, (1) 250-foot barge gate, (1) 110-foot barge gate, and a 5,000 cfs pump station.	Years 1-30	\$1,051,700,000
Protection	03b.HP.14	Iberia/St. Mary Upland Levee: Construction of a levee to an elevation between 15.5 to 20 feet NAVD88 in Iberia and St. Mary Parishes between the Delcambre Canal and the Charenton Canal. Project features approximately 158,300 feet of earthen levee, approximately 15,100 feet of T-wall, (3) 110-foot barge gates, (5) 30-foot barge gates, (8) 24-foot sluice gates, (11) 16-foot sluice gates, (11) 8-foot sluice gates, (2) 40-foot swing gates, (2) 40-foot roller gates, and (7) pump stations with a total capacity of 16,320 cfs.	Years 1-30	\$1,482,100,000
Marsh Creation	03b.MC.03	Marsh Island Marsh Creation: Creation of approximately 13,500 acres of marsh on Marsh Island to create new wetland habitat and restore degraded marsh.	Years 11-30	\$503,500,000



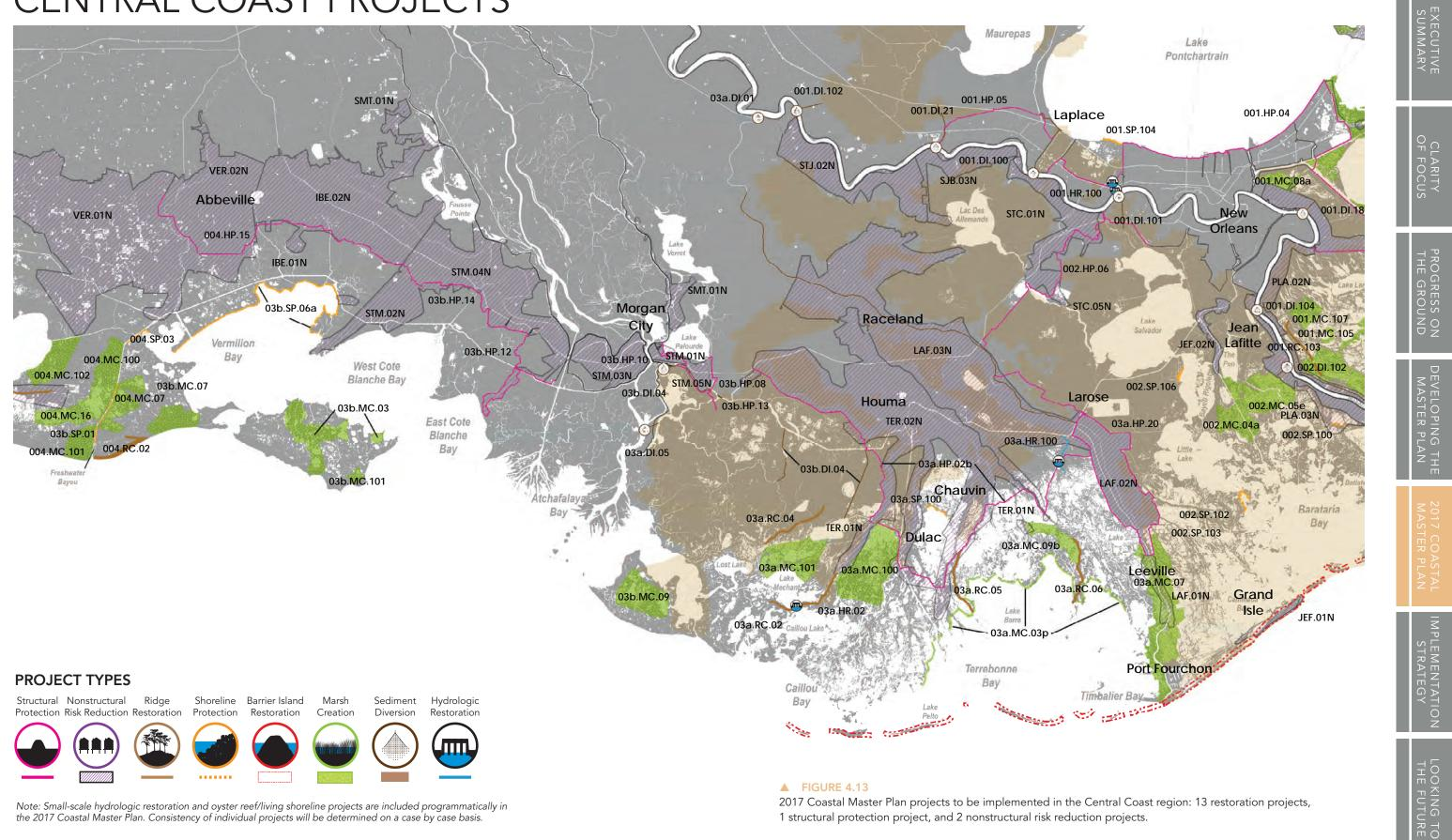
Southwest Coast Projects – continued

Project Type	Project No.	Project Description	Implementation Period	Project Costs
	03b.MC.101	Southeast Marsh Island Marsh Creation: Creation of approximately 1,200 acres of marsh on the eastern tip of Marsh Island to create new wetland habitat and restore degraded marsh.	Years 11-30	\$36,000,000
	004.MC.01	South Grand Chenier Marsh Creation: Creation of approximately 6,600 acres of marsh south of Highway LA 82 near Grand Chenier to create new wetland habitat and restore degraded marsh.	Years 11-30	\$349,800,000
	004.MC.04	Mud Lake Marsh Creation: Creation of approximately 5,200 acres of marsh at Mud Lake south of West Cove, Calcasieu Lake to create new wetland habitat and restore degraded marsh.	Years 11-30	\$197,300,000
	004.MC.07	West Rainey Marsh Creation: Creation of approximately 9,700 acres of marsh at Rainey Marsh near the southeast bank of the Freshwater Bayou Canal to create new wetland habitat and restore degraded marsh.	Years 11-30	\$271,200,000
Marsh Creation	004.MC.10	Southeast Calcasieu Lake Marsh Creation: Creation of approximately 9,000 acres of marsh southeast of Calcasieu Lake to create new wetland habitat and restore degraded marsh.	Years 11-30	\$373,900,000
(continued)	004.MC.13	Cameron Meadows Marsh Creation: Creation of approximately 3,700 acres of marsh at Cameron Meadows north of Johnsons Bayou to create new wetland habitat and restore degraded marsh.	Years 11-30	\$120,000,000
	004.MC.16	East Pecan Island Marsh Creation: Creation of approximately 10,200 acres of marsh between Pecan Island and the west bank of the Freshwater Bayou Canal to create new wetland habitat and restore degraded marsh.	Years 11-30	\$472,400,000
	004.MC.23	Calcasieu Ship Channel Marsh Creation: Creation of approximately 3,100 acres of marsh south of Calcasieu Lake near Cameron to create new wetland habitat and restore degraded marsh.	Years 11-30	\$116,900,000
	004.MC.102	White Lake Marsh Creation: Creation of approximately 10,600 acres of marsh in Vermilion Parish east of White Lake to create new wetland habitat and restore degraded marsh.	Years 11-30	\$436,200,000
	004.MC.107	West Sabine Refuge Marsh Creation: Creation of approximately 7,000 acres of marsh east of Sabine Lake to create new wetland habitat and restore degraded marsh.	Years 11-30	\$403,300,000
	STM.01N	St. Mary - Morgan City Nonstructural Risk Reduction: Project includes floodproofing non-residential properties where 100-year flood depths are 1-3 feet, elevating residential properties where 100-year flood depths are 3-14 feet, and acquiring residential properties where 100-year flood depths are greater than 14 feet.	Years 31-50	\$4,200,000
Nonstructural Risk Reduction	STM.02N	St. Mary - Glencoe Nonstructural Risk Reduction: Project includes floodproofing non-residential properties where 100-year flood depths are 1-3 feet, elevating residential properties where 100-year flood depths are 3-14 feet, and acquiring residential properties where 100-year flood depths are greater than 14 feet.	Years 31-50	\$15,800,000
	STM.03N	St. Mary - Patterson Nonstructural Risk Reduction: Project includes floodproofing non-residential properties where 100-year flood depths are 1-3 feet, elevating residential properties where 100-year flood depths are 3-14 feet, and acquiring residential properties where 100-year flood depths are greater than 14 feet.	Years 31-50	\$3,000,000
Structural Protection	03b.HP.10	Morgan City Back Levee: Construction of a levee to an elevation between 10 and 12 feet NAVD88 to protect the northern side of Morgan City. Project features approximately 30,600 feet of earthen levee, approximately 4,600 feet of T-wall, (1) 40- foot swing gate, (1) 30-foot barge gate, and (1) pump station with a total capacity of 1,604 cfs.	Years 31-50	\$140,500,000

Project Type	Project No.	Project Description	Implementation Period	Project Costs
Structural Protection (continued)	03b.HP.12	Franklin and Vicinity: Improvements of existing levees to an elevation between 12.5 and 18 feet NAVD88 from the Wax Lake Outlet to the Charenton Canal as well as the Bayou Sale polder. Project features approximately 204,600 feet of earthen levee, approximately 8,700 feet of T-wall, (2) 16-foot sluice gates, and (1) 40-foot roller gate.	Years 31-50	\$380,600,000
	004.HP.15	Abbeville and Vicinity: Construction of a levee to an elevation of 23.5 feet NAVD88 in the area south of Delcambre, Erath, and Abbeville roughly following Highway 330. Project features approximately 102,700 feet of earthen levee, approximately 2,800 feet of T-wall, (2) 56-foot sector gates, (3) 30-foot stop logs, (1) 20-foot stop log, and (1) 20-foot sluice gate.	Years 31-50	\$755,300,000
	03b.MC.09	Point Au Fer Island Marsh Creation: Creation of approximately 13,000 acres of marsh on Point Au Fer Island to create new wetland habitat and restore degraded marsh.	Years 31-50	\$728,100,000
	004.MC.19	East Calcasieu Lake Marsh Creation: Creation of approximately 16,800 acres of marsh in the eastern Cameron-Creole watershed to create new wetland habitat and restore degraded marsh.	Years 31-50	\$1,069,600,00
Marsh Creation	004.MC.103	Little Chenier Marsh Creation: Creation of approximately 900 acres of marsh in Cameron Parish south of Grand Lake to create new wetland habitat and restore degraded marsh.	Years 31-50	\$59,200,000
Creation	004.MC.104	Calcasieu Lake West Bank Marsh Creation: Creation of approximately 8,900 acres of marsh in Cameron Parish west of Calcasieu Lake to create new wetland habitat and restore degraded marsh.	Years 31-50	\$336,500,000
	004.MC.105	West Brown Lake Marsh Creation: Creation of approximately 8,400 acres of marsh in Cameron Parish south of Black Lake to create new wetland habitat and restore degraded marsh.	Years 31-50	\$580,300,000
	004.MC.107	West Sabine Refuge Marsh Creation: Creation of approximately 3,300 acres of marsh east of Sabine Lake to create new wetland habitat and restore degraded marsh.	Years 31-50	\$250,500,000
Ridge	004.RC.02	Cheniere au Tigre Ridge Restoration: Restoration of approximately 77,800 feet of Bill and Cheniere au Tigre Ridges to an elevation of 5 feet NAVD88 to provide coastal upland habitat, restore natural hydrology, and provide wave and storm surge attenuation.	Years 31-50	\$8,500,000
Restoration	004.RC.03	Pecan Island Ridge Restoration: Restoration of approximately 43,800 feet of Pecan Island Ridge to an elevation of 5 feet NAVD88 to provide coastal upland habitat, restore natural hydrology, and provide wave and storm surge attenuation.	Years 31-50	\$6,800,000



CENTRAL COAST PROJECTS



Note: Small-scale hydrologic restoration and oyster reef/living shoreline projects are included programmatically in the 2017 Coastal Master Plan. Consistency of individual projects will be determined on a case by case basis.

1 structural protection project, and 2 nonstructural risk reduction projects.

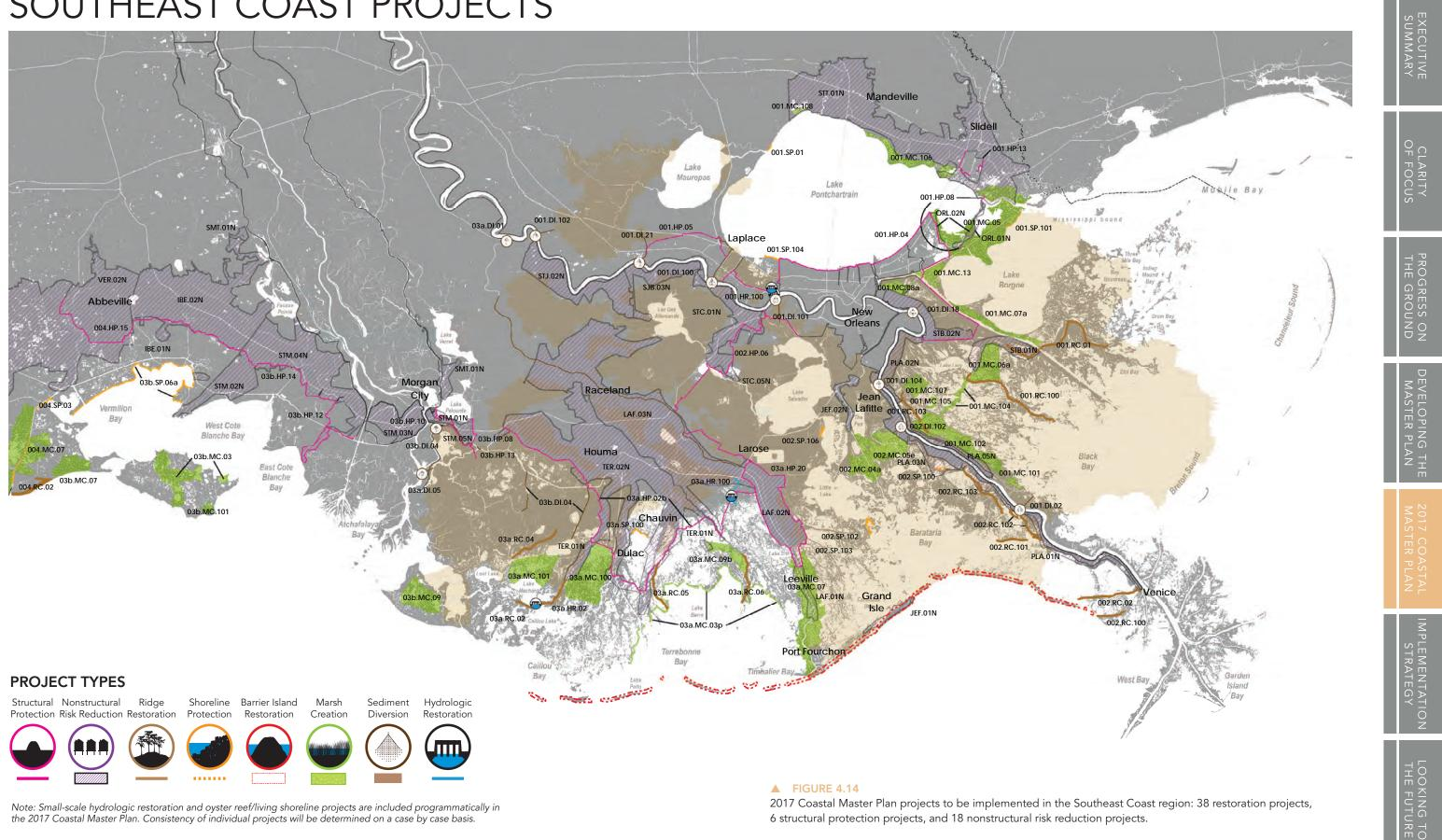
Central Coast Projects

Project Type	Project No.	Project Description	Implementation Period	Project Costs
Hydrologic Restoration	03a.HR.02	Central Terrebonne Hydrologic Restoration: Construction of a rock plug in Grand Pass with a 150- foot by 15-foot navigable section to prevent saltwater intrusion from Caillou Lake into Lake Mechant.	Years 1-10	\$19,000,000
Marsh Creation	03a.MC.03p	Terrebone Bay Rim Marsh Creation Study: Planning, engineering, and design of marsh creation features to provide benefits to communities in Terrebonne Parish and the Morganza to the Gulf protection system.	Years 1-10	\$90,600,000
Pidao	03a.RC.04	Mauvais Bois Ridge Restoration: Restoration of approximately 43,400 feet of historic ridge to an elevation of 5 feet NAVD88 at Mauvais Bois to provide coastal upland habitat, restore natural hydrology, and provide wave and storm surge attenuation.	Years 1-10	\$9,900,000
Ridge Restoration	03a.RC.06	Bayou Pointe Aux Chenes Ridge Restoration: Restoration of approximately 43,600 feet of historic ridge to an elevation of 5 feet NAVD88 to provide coastal upland habitat, restore natural hydrology, and provide wave and storm surge attenuation along the southern portions of Bayou Pointe Aux Chenes.	Years 1-10	\$10,600,000
Sediment Diversion	03a.DI.01	Bayou Lafourche Diversion: Diversion of the Mississippi River into Bayou Lafourche to increase freshwater flow down Bayou Lafourche with 1,000 cfs capacity (modeled with continuous operation at 1,000 cfs, independent of Mississippi River flow).	Years 1-10	\$196,100,000
Nonstructural Risk	TER.01N	Terrebonne - Lower Nonstructural Risk Reduction: Project includes floodproofing non-residential properties where 100-year flood depths are 1-3 feet, elevating residential properties where 100-year flood depths are 3-14 feet, and acquiring residential properties where 100-year flood depths are greater than 14 feet.	Years 1-30	\$87,700,000
Reduction	TER.02N	Terrebonne - Houma Nonstructural Risk Reduction: Project includes floodproofing non-residential properties where 100-year flood depths are 1-3 feet, elevating residential properties where 100-year flood depths are 3-14 feet, and acquiring residential properties where 100-year flood depths are greater than 14 feet.	Years 1-30	\$1,264,000,000
Structural Protection	03a.HP.02b	Morganza to the Gulf: Construction of a levee to an elevation between 15 and 26.5 feet NAVD88 around Houma and Terrebonne Ridge communities from Larose to Humphreys Canal. Project features 471,500 feet of earthen levee, 39,600 feet of T-wall, (22) 6-foot sluice gates, (1) 30-foot stop log, (2) 20-foot stop logs, (13) 56- foot sector gates, (1) 250-foot sector gate, (1) 175-foot sector gate, (1) 125-foot sector gate, (1) 110-foot sector gate, (1) 30-foot sector gate, (1) 110-foot lock gate, (1) 30-foot roller gate, (4) 40-foot roller gates, (1) 56-foot barge gate, (1) 30-foot barge gate, and (4) pump stations.	Years 1-30	\$8,281,900,000
Hydrologic Restoration	03a.HR.100	Grand Bayou Hydrologic Restoration: Dredging of Margaret's Bayou and Grand Bayou in conjunction with the construction of a fixed crest structure at Grand Bayou and the installation of (5) 48-inch flap- gated culverts on the western bank of Grand Bayou.	Years 11-30	\$8,700,000
Marsh Creation	03a.MC.07	Belle Pass-Golden Meadow Marsh Creation: Creation of approximately 23,200 acres of marsh from Belle Pass to Golden Meadow to create new wetland habitat and restore degraded marsh.	Years 11-30	\$1,625,800,000
	03a.MC.09b	North Terrebonne Bay Marsh Creation - Component B: Creation of approximately 5,400 acres of marsh south of Montegut between Bayou St. Jean Charles and Bayou Pointe Aux Chenes to create new wetland habitat and restore degraded marsh.	Years 11-30	\$299,200,000
	03a.MC.100	South Terrebonne Marsh Creation: Creation of approximately 23,600 acres of marsh south of Dulac between Bayou Dularge and Houma Navigation Canal to create new wetland habitat and restore degraded marsh.	Years 11-30	\$1,813,300,000

Project Type	Project No.	Project Description	Implementation Period	Project Costs
Marsh Creation (continued)	03a.MC.101	North Lake Mechant Marsh Creation: Creation of approximately 12,100 acres of marsh between Lake Decade and Lake Mechant to create new wetland habitat and restore degraded marsh.	Years 11-30	\$1,023,400,000
Pidao	03a.RC.02	Bayou Dularge Ridge Restoration: Restoration of approximately 53,200 feet of historic ridge to an elevation of 5 feet NAVD88 to provide coastal upland habitat, restore natural hydrology, and provide wave and storm surge attenuation along Bayou Dularge.	Years 11-30	\$9,600,000
Ridge Restoration	03a.RC.05	Bayou Terrebonne Ridge Restoration: Restoration of approximately 40,700 feet of historic ridge to an elevation of 5 feet NAVD88 to provide coastal upland habitat, restore natural hydrology, and provide wave and storm surge attenuation along the southern portions of Bayou Terrebonne.	Years 11-30	\$8,800,000
Shoreline Protection	03a.SP.100	North Lake Boudreaux Shoreline Protection: Shoreline protection through rock breakwaters designed to an elevation of 3.5 feet NAVD88 along approximately 15,400 feet of the northern shore of Lake Boudreaux east of Hog Point to preserve shoreline integrity and reduce wetland degradation from wave erosion.	Years 11-30	\$29,300,000



SOUTHEAST COAST PROJECTS



the 2017 Coastal Master Plan. Consistency of individual projects will be determined on a case by case basis.

Southeast Coast Projects

Project Type	Project No.	Project Description	Implementation Period	Project Costs
Hydrologic Restoration	001.HR.100	LaBranche Hydrologic Restoration: Construction of a 750 cfs hybrid pump-siphon structure, intake structure, and an approximately 1 mile long conveyance system to LaBranche wetlands via the Mississippi River to restore the historically fresh to intermediate marshes. Features also include a conveyance channel, roadway, and railroad crossings.	Years 1-10	\$80,900,000
	001.MC.05	New Orleans East Landbridge Restoration: Creation of approximately 11,600 acres of marsh in New Orleans East Landbridge to create new wetland habitat and restore degraded marsh.	Years 1-10	\$396,500,000
Marsh Creation	001.MC.13	Golden Triangle Marsh Creation: Creation of approximately 3,900 acres of marsh in Golden Triangle Marsh between the MRGO and GIWW to create new wetland habitat and restore degraded marsh.	Years 1-10	\$273,700,000
	001.MC.108	Guste Island Marsh Creation: Creation of approximately 700 acres of marsh in St. Tammany Parish along the northwest Lake Pontchartrain shoreline to create new wetland habitat and restore degraded marsh.	Years 1-10	\$64,400,000
	001.RC.100	Bayou Terre aux Boeufs Ridge Restoration: Restoration of approximately 91,200 feet of historic ridge to an elevation of 5 feet NAVD88 to provide coastal upland habitat, restore natural hydrology, and provide wave and storm surge attenuation along Bayou Terre aux Boeufs.	Years 1-10	\$15,200,000
	001.RC.103	Carlisle Ridge Restoration: Restoration of approximately 38,200 feet of historic ridge to an elevation of 5 feet NAVD88 to provide coastal upland habitat, restore natural hydrology, and provide wave and storm surge attenuation near Carlisle.	Years 1-10	\$9,300,000
Ridge Restoration	002.RC.101	Adams Bay Ridge Restoration: Restoration of approximately 31,600 feet of historic ridge to an elevation of 5 feet NAVD88 to provide coastal upland habitat, restore natural hydrology, and provide wave and storm surge attenuation along Adams Bay.	Years 1-10	\$7,200,000
	002.RC.102	Bayou Eau Noire Ridge Restoration: Restoration of approximately 34,800 feet of historic ridge to an elevation of 5 feet NAVD88 to provide coastal upland habitat, restore natural hydrology, and provide wave and storm surge attenuation along Bayou Eau Noire.	Years 1-10	\$9,800,000
	002.RC.103	Grand Bayou Ridge Restoration: Restoration of approximately 48,100 feet of historic ridge to an elevation of 5 feet NAVD88 to provide coastal upland habitat, restore natural hydrology, and provide wave and storm surge attenuation along Grand Bayou.	Years 1-10	\$10,300,000
Sediment Diversion	001.DI.02	Lower Breton Diversion: Sediment diversion of 50,000 cfs into Lower Breton Sound to build and maintain land (modeled at 50,000 cfs for river flows at 1,000,000 cfs; variable flows above 200,000 cfs calculated using a linear function up to 1,000,000 cfs; and open with variable flow rate [larger than 50,000 cfs, estimated using linear extrapolation] for river flow above 1,000,000 cfs. No operation below 200,000 cfs).	Years 1-10	\$383,200,000
	001.DI.18	Central Wetlands Diversion: Diversion into Central Wetlands near Violet to provide sediment for emergent marsh creation and freshwater to sustain existing wetlands, 5,000 cfs capacity (modeled at a constant flow of 5,000 cfs, independent of the Mississippi River flow).	Years 1-10	\$231,000,000
	001.DI.21	East Maurepas Diversion: Diversion into East Maurepas near Angelina to provide sediment for emergent marsh creation and freshwater to sustain existing wetlands, 2,000 cfs capacity (modeled at a constant flow of 2,000 cfs, independent of the Mississippi River flow).	Years 1-10	\$184,900,000

Project Type	Project No.	Project Description	Implementation Period	Project Cost
Sediment Diversion (continued)	001.DI.100	Manchac Landbridge Diversion: A structure in the existing western spillway guide levee to divert 2,000 cfs thereby increasing freshwater exchange with adjacent wetlands.	Years 1-10	\$148,200,000
	001.DI.102	Union Freshwater Diversion: Diversion into West Maurepas swamp near Burnside to provide sediment for emergent marsh creation and freshwater and fine sediment to sustain existing wetlands, 25,000 cfs capacity (modeled at 25,000 cfs when Mississippi River flow equals 400,000 cfs; closed when river flow is below 200,000 cfs or above 600,000 cfs; a variable flow rate calculated using a linear function from 0 to 25,000 cfs for river flow between 200,000 cfs and 400,000 cfs and held constant at 25,000 cfs for river flow between 400,000 cfs and 600,000 cfs).	Years 1-10	\$876,700,000
	001.DI.104	Mid-Breton Sound Diversion: Sediment diversion into Mid-Breton Sound in the vicinity of White's Ditch to build and maintain land, 35,000 cfs capacity (modeled at 35,000 cfs when the Mississippi River flow equals 1,000,000 cfs; flow rate calculated using a linear function for river flow from 200,000 cfs to 1,000,000 cfs; flows variable above 1,000,000 cfs; 5,000 cfs minimum flow maintained when Mississippi River flow is below 200,000 cfs).	Years 1-10	\$479,100,000
	002.DI.102	Mid-Barataria Diversion: Sediment diversion into Mid- Barataria near Myrtle Grove to build and maintain land, 75,000 cfs capacity (modeled at 5,000 cfs for Mississippi River flows below 200,000 cfs; variable flows to capacity between 200,000 and 1,250,000 cfs calculated using a linear function; diverts exactly 75,000 cfs when flows are at 1,250,000 cfs).	Years 1-10	\$998,800,000
	001.SP.01	Manchac Landbridge Shoreline Protection: Shoreline protection through rock breakwaters designed to an elevation of 3.5 feet NAVD88 along approximately 5,500 feet of the west side of Lake Pontchartrain north of Pass Manchac near Stinking Bayou to preserve shoreline integrity and reduce wetland degradation from wave erosion.	Years 1-10	\$11,600,000
	001.SP.101	Unknown Pass to Rigolets Shoreline Protection: Shoreline protection through rock breakwaters designed to an elevation of 3.5 feet NAVD88 along approximately 2,000 feet of the east side of the New Orleans Landbridge from Unknown Pass to the Rigolets to preserve shoreline integrity and reduce wetland degradation from wave erosion.	Years 1-10	\$5,200,000
Shoreline Protection	001.SP.104	LaBranche Wetlands Shoreline Protection: Shoreline protection through rock breakwaters designed to an elevation of 3.5 feet NAVD88 along approximately 11,100 feet of the southern shore of Lake Pontchartrain near the LaBranche wetlands to preserve shoreline integrity and reduce wetland degradation from wave erosion.	Years 1-10	\$23,100,000
	002.SP.100	Lake Hermitage Shoreline Protection: Shoreline protection through rock breakwaters designed to an elevation of 3.5 feet NAVD88 along approximately 6,500 feet around the southern shore of Lake Hermitage to preserve shoreline integrity and reduce wetland degradation from wave erosion.	Years 1-10	\$14,500,000
	002.SP.102	East Snail Bay Shoreline Protection: Shoreline protection through rock breakwaters designed to an elevation of 3.5 feet NAVD88 along approximately 7,300 feet of the northeastern shore of Snail Bay south of Little Lake to preserve shoreline integrity and reduce wetland degradation from wave erosion.	Years 1-10	\$15,400,000

EXECUTIVE SUMMARY CLARITY OF FOCUS PROGRESS ON THE GROUND DEVELOPING THE MASTER PLAN IMPLEMENTATION STRATEGY LOOKING TO THE FUTURE

Southeast Coast Projects – continued

Project Type	Project No.	Project Description	Implementation Period	Project Costs
Shoreline Protection (continued)	002.SP.106	Bayou Perot Shoreline Protection: Shoreline protection through rock breakwaters designed to an elevation of 3.5 feet NAVD88 along approximately 5,900 feet of the western shore of Bayou Perot to preserve shoreline integrity and reduce wetland degradation from wave erosion.	Years 1-10	\$13,400,000
Nonstructural Risk Reduction	JEF.01N	Jefferson - Grand Isle Nonstructural Risk Reduction: Project includes floodproofing non-residential properties where 100-year flood depths are 1-3 feet, elevating residential properties where 100-year flood depths are 3-14 feet, and acquiring residential properties where 100-year flood depths are greater than 14 feet.	Years 1-30	\$98,200,000
	JEF.02N	Jefferson - Lafitte/Barataria Nonstructural Risk Reduction: Project includes floodproofing non-residential properties where 100-year flood depths are 1-3 feet, elevating residential properties where 100-year flood depths are 3-14 feet, and acquiring residential properties where 100-year flood depths are greater than 14 feet.	Years 1-30	\$200,800,000
	LAF.01N	Lafourche - Lower Nonstructural Risk Reduction: Project includes floodproofing non-residential properties where 100-year flood depths are 1-3 feet, elevating residential properties where 100-year flood depths are 3-14 feet, and acquiring residential properties where 100-year flood depths are greater than 14 feet.	Years 1-30	\$1,700,000
	LAF.02N	Lafourche - Larose/Golden Meadow Nonstructural Risk Reduction: Project includes floodproofing non-residential properties where 100-year flood depths are 1-3 feet, elevating residential properties where 100-year flood depths are 3-14 feet, and acquiring residential properties where 100-year flood depths are greater than 14 feet.	Years 1-30	\$32,600,000
	LAF.03N	Lafourche - Raceland Nonstructural Risk Reduction: Project includes floodproofing non-residential properties where 100-year flood depths are 1-3 feet, elevating residential properties where 100-year flood depths are 3-14 feet, and acquiring residential properties where 100-year flood depths are greater than 14 feet.	Years 1-30	\$363,500,000
	ORL.01N	Orleans - Rigolets Nonstructural Risk Reduction: Project includes floodproofing non-residential properties where 100-year flood depths are 1-3 feet, elevating residential properties where 100-year flood depths are 3-14 feet, and acquiring residential properties where 100-year flood depths are greater than 14 feet.	Years 1-30	\$18,000,000
	ORL.02N	Orleans - Lake Catherine Nonstructural Risk Reduction: Project includes floodproofing non-residential properties where 100-year flood depths are 1-3 feet, elevating residential properties where 100-year flood depths are 3-14 feet, and acquiring residential properties where 100-year flood depths are greater than 14 feet.	Years 1-30	\$135,600,000
	PLA.01N	Plaquemines - West Bank Nonstructural Risk Reduction: Project includes floodproofing non-residential properties where 100-year flood depths are 1-3 feet, elevating residential properties where 100-year flood depths are 3-14 feet, and acquiring residential properties where 100-year flood depths are greater than 14 feet.	Years 1-30	\$264,700,000
	PLA.02N	Plaquemines - Braithwaite Nonstructural Risk Reduction: Project includes floodproofing non-residential properties where 100-year flood depths are 1-3 feet, elevating residential properties where 100-year flood depths are 3-14 feet, and acquiring residential properties where 100-year flood depths are greater than 14 feet.	Years 1-30	\$56,200,000

Project Type	Project No.	Project Description	Implementation Period	Project Costs
	PLA.03N	Plaquemines - Grand Bayou Nonstructural Risk Reduction: Project includes floodproofing non-residential properties where 100-year flood depths are 1-3 feet, elevating residential properties where 100-year flood depths are 3-14 feet, and acquiring residential properties where 100-year flood depths are greater than 14 feet.	Years 1-30	\$3,000,000
	PLA.05N	Plaquemines - Phoenix/Pointe A La Hache Nonstructural Risk Reduction: Project includes floodproofing non-residential properties where 100- year flood depths are 1-3 feet, elevating residential properties where 100-year flood depths are 3-14 feet, and acquiring residential properties where 100-year flood depths are greater than 14 feet.	Years 1-30	\$38,300,000
	STB.01N	St. Bernard - Yscloskey/Delacroix Nonstructural Risk Reduction: Project includes floodproofing non-residential properties where 100-year flood depths are 1-3 feet, elevating residential properties where 100-year flood depths are 3-14 feet, and acquiring residential properties where 100-year flood depths are greater than 14 feet.	Years 1-30	\$70,400,000
Nonstructural Risk Reduction (continued)	STB.02N	St. Bernard Nonstructural Risk Reduction: Project includes floodproofing non-residential properties where 100-year flood depths are 1-3 feet, elevating residential properties where 100-year flood depths are 3-14 feet, and acquiring residential properties where 100-year flood depths are greater than 14 feet.	Years 1-30	\$2,400,000
	STC.05N	St. Charles - Salvador Nonstructural Risk Reduction: Project includes floodproofing non-residential properties where 100-year flood depths are 1-3 feet, elevating residential properties where 100-year flood depths are 3-14 feet, and acquiring residential properties where 100-year flood depths are greater than 14 feet.	Years 1-30	\$2,300,000
	SJB.03N	St. John the Baptist - Edgard Nonstructural Risk Reduction: Project includes floodproofing non-residential properties where 100-year flood depths are 1-3 feet, elevating residential properties where 100-year flood depths are 3-14 feet, and acquiring residential properties where 100-year flood depths are greater than 14 feet.	Years 1-30	\$7,800,000
	STT.01N	St. Tammany Nonstructural Risk Reduction: Project includes floodproofing non-residential properties where 100-year flood depths are 1-3 feet, elevating residential properties where 100-year flood depths are 3-14 feet, and acquiring residential properties where 100-year flood depths are greater than 14 feet.	Years 1-30	\$1,611,300,000
Structural Protection	001.HP.05	West Shore Lake Pontchartrain: Construction of a levee to an elevation between 16 and 19 feet NAVD88 in the Laplace area. Project features approximately 91,000 feet of earthen levee, approximately 5,000 feet of T-wall, (1) 18-foot sluice gate, (1) 25-foot sluice gate, (2) 25-foot swing gates, (1) 150-foot roller gate, and (4) pump stations with a total capacity of 2,150 cfs.	Years 1-30	\$730,400,000
	001.HP.08	Lake Pontchartrain Barrier: Construction of closure gates and weirs to an elevation of 2 feet NAVD88 across the passes at Chef Menteur and the Rigolets for storm surge risk reduction within the Lake Pontchartrain Basin. Project features approximately 5,200 feet of earthen levee, 630 feet of a combi-wall weir constructed to 2 feet, a 150-foot closure gate at each pass for navigation, and multiple vertical lift gates to maintain tidal exchange through the passes.	Years 1-30	\$2,409,600,000
	001.HP.13	Slidell Ring Levees: Construction of a levee to an elevation of 16 feet NAVD88 for storm surge risk reduction around Slidell. Project features approximately 31,000 feet of earthen levee and 14,500 feet of T-wall.	Years 1-30	\$181,300,000




Southeast Coast Projects – continued

Project Type	Project No.	Project Description	Implementation Period	
Structural Protection (continued)	002.HP.06	Upper Barataria Risk Reduction: Construction of a levee to an elevation between 12.5 and 15 feet NAVD88 along Highway 90 between the West Bank and Larose. Project includes 204,300 feet of earthen levee, 8,200 feet of T-wall, (4) 10-foot sluice gates, (1) 250-foot barge gate, (2) 40-foot swing gates, and (8) pump stations with a total capacity of 6,837 cfs.	Years 1-30	\$940,900,000
	03a.HP.20	Larose to Golden Meadow: Improvements to the existing Larose to Golden Meadow levee system, including raising to an elevation between 12 and 21 feet NAVD88. Project features approximately 249,900 feet of earthen levee and approximately 6,700 feet of T-wall.	Years 1-30	\$355,500,000
Marsh Creation	001.MC.05	New Orleans East Landbridge Restoration: Creation of approximately 21,800 acres of marsh in New Orleans East Landbridge to create new wetland habitat and restore degraded marsh.	Years 11-30	\$1,106,700,000
	001.MC.06a	Breton Marsh Creation - Component A: Creation of approximately 12,000 acres of marsh in the Breton Marsh east of Delacroix Island to create new wetland habitat and restore degraded marsh.	Years 11-30	\$982,400,000
	001.MC.07a	Lake Borgne Marsh Creation - Component A: Creation of approximately 5,900 acres of marsh along the south shoreline of Lake Borgne near Proctors Point to create new wetland habitat and restore degraded marsh.	Years 11-30	\$271,700,000
	001.MC.08a	Central Wetlands Marsh Creation - Component A: Creation of approximately 2,800 acres of marsh in Central Wetlands near Bayou Bienvenue to create new wetland habitat and restore degraded marsh.	Years 11-30	\$122,300,000
	001.MC.102	Pointe a la Hache Marsh Creation: Creation of approximately 13,700 acres of marsh on the eastbank of Plaquemines Parish near Pointe a la Hache to create new wetland habitat and restore degraded marsh.	Years 11-30	\$647,800,000
	001.MC.104	East Bank Land Bridge Marsh Creation: Creation of approximately 2,300 acres of marsh in Plaquemines Parish between Grand Lake and Lake Lery to create new wetland habitat and restore degraded marsh.	Years 11-30	\$154,200,000
	001.MC.105	Spanish Lake Marsh Creation: Creation of approximately 800 acres of marsh in Plaquemines Parish along the eastern shore of Spanish Lake to create new wetland habitat and restore degraded marsh.	Years 11-30	\$59,900,000
	001.MC.106	St. Tammany Marsh Creation: Creation of approximately 6,700 acres of marsh in St. Tammany Parish along the northern shore of Lake Pontchartrain to create new wetland habitat and restore degraded marsh.	Years 11-30	\$199,300,000
	001.MC.107	Tiger Ridge/Maple Knoll Marsh Creation: Creation of approximately 4,700 acres of marsh in Plaquemines Parish near Tiger Ridge to create new wetland habitat and restore degraded marsh.	Years 11-30	\$214,600,000
	002.MC.05e	Large-Scale Barataria Marsh Creation - Component E: Creation of approximately 12,900 acres of marsh in the Barataria Basin south of the Pen to the Barataria Landbridge to create new wetland habitat and restore degraded marsh.	Years 11-30	\$674,500,000
Ridge Restoration	001.RC.01	Bayou LaLoutre Ridge Restoration: Restoration of approximately 108,900 feet of historic ridge to an elevation of 5 feet NAVD88 to provide coastal upland habitat, restore natural hydrology, and provide wave and storm surge attenuation along Bayou LaLoutre.	Years 11-30	\$20,200,000
	002.RC.02	Spanish Pass Ridge Restoration: Restoration of approximately 46,300 feet of historic ridge to an elevation of 5 feet NAVD88 to provide coastal upland habitat, restore natural hydrology, and provide wave and storm surge attenuation west of Venice along the banks of Spanish Pass.	Years 11-30	\$11,600,000

Project Type	Project No.	Project Description	Implementation Period	Project Costs
Ridge Restoration (continued)	002.RC.100	Red Pass Ridge Restoration: Restoration of approximately 23,000 feet of historic ridge southwest of Venice to provide coastal upland habitat, restore natural hydrology, and provide wave and storm surge attenuation along the banks of Red Pass.	Years 11-30	\$3,500,000
Sediment Diversion	001.DI.101	Ama Diversion: Sediment diversion into Upper Barataria near Ama to provide sediment for emergent marsh creation and freshwater to sustain existing wetlands, 50,000 cfs capacity (modeled at 50,0000 cfs when the Mississippi River flow equals 1,000,000 cfs; open with a variable flow rate calculated using a linear function from 0 to 50,000 cfs for river flow between 200,000 cfs and 1,000,000 cfs, diverts exactly 50,000 cfs when the Mississippi River flow is 1,000,000 cfs; and open with a variable flow rate [larger than 50,000 cfs, estimated using linear extrapolation] for river flow above 1,000,000 cfs. No operation below 200,000 cfs).	Years 11-30	\$882,400,000
Shoreline Protection	002.SP.103	West Snail Bay Shoreline Protection: Shoreline protection through rock breakwaters designed to an elevation of 3.5 feet NAVD88 along approximately 16,600 feet of the western shoreline of Snail Bay south of Little Lake to preserve shoreline integrity and reduce wetland degradation from wave erosion.	Years 11-30	\$30,000,000
Nonstructural Risk Reduction	STC.01N	St. Charles - Hahnville/Luling Nonstructural Risk Reduction: Project includes floodproofing non-residential properties where 100-year flood depths are 1-3 feet, elevating residential properties where 100-year flood depths are 3-14 feet, and acquiring residential properties where 100-year flood depths are greater than 14 feet.	Years 31-50	\$829,500,000
	STJ.02N	St. James - Vacherie Nonstructural Risk Reduction: Project includes floodproofing non-residential properties where 100-year flood depths are 1-3 feet, elevating residential properties where 100-year flood depths are 3-14 feet, and acquiring residential properties where 100-year flood depths are greater than 14 feet.	Years 31-50	\$3,900,000
Structural Protection	001.HP.04	Greater New Orleans High Level: Improvements of existing Hurricane and Storm Damage Risk Reduction System levees surrounding the East Bank of Greater New Orleans to elevations between 19 and 35 feet NAVD88. Project features approximately 202,000 feet of earthen levee and approximately 242,100 feet of T-wall.	Years 31-50	\$2,222,700,000
Marsh Creation	001.MC.101	Uhlan Bay Marsh Creation: Creation of approximately 700 acres of marsh on the east bank of Plaquemines Parish around Uhlan Bay to create new wetland habitat and restore degraded marsh.	Years 31-50	\$29,000,000
	001.MC.102	Pointe a la Hache Marsh Creation: Creation of approximately 5,400 acres of marsh on the east bank of Plaquemines Parish near Pointe a la Hache to create new wetland habitat and restore degraded marsh.	Years 31-50	\$353,700,000
	002.MC.04a	Lower Barataria Marsh Creation - Component A: Creation of approximately 7,400 acres of marsh in Jefferson Parish on the east shore of Little Lake and Turtle Bay to create new wetland habitat and restore degraded marsh.	Years 31-50	\$709,500,000





- POLICY TOOLS

Photo courtesy of Monsour's Photography Dredge boat and sediment pipeline along Cameron Parish shoreline

Chapter 5 IMPLEMENTATION STRATEGY

• FUNDING & IMPLEMENTATION • USING THE MISSISSIPPI RIVER • FLOOD RISK & RESILIENCE • 2017 NONSTRUCTURAL PROJECTS • STRUCTURAL PROTECTION

FUNDING & IMPLEMENTATION

NEAR-TERM FUNDING SOURCES SUPPORT THE 2017 COASTAL MASTER PLAN

CPRA's Integrated Ecosystem Restoration & Hurricane Protection in Coastal Louisiana: Fiscal Year Annual Plan identifies available funding for a three year period and the programs and projects that funding will support.

The annual plan provides details on CPRA expenditures and revenues for the next three years and is used to track the progress of CPRA projects in different phases of implementation. The majority of resources available in a typical fiscal year are focused on engineering and design and construction of coastal projects. The implementation plan and funding projections presented in the annual plan represent a snapshot in time based on available funding sources. The state actively explores new sources of funding to ensure that the coastal program maintains its current momentum.

Louisiana anticipates using funding associated with the Deepwater Horizon Oil Spill settlement, which includes funds administered under the RESTORE Act, NFWF, and the Oil Pollution Act (NRDA). Other important sources of funding include the Gulf of Mexico Energy and Security Act (GOMESA), the Coastal Protection and Restoration (CPR) Trust Fund, the CWPPRA, the Water Resource Development Act (WRDA)/Energy & Water Appropriation Act, State Capital Outlay funds, disaster-based funding, and grants to support implementation of the 2017 Coastal Master Plan.

THE ANNUAL PLAN **PROVIDES AN UPDATE ON RECENT PROGRESS AND PROJECTED REVENUES AND EXPENDITURES FOR THE NEXT** THREE FISCAL YEARS.

CONSENT DECREE FOR DEEPWATER HORIZON **OIL SPILL SETTLEMENT FUNDS**

On April 4, 2016, the United States District Court for the Eastern District of Louisiana entered a Consent Decree resolving civil claims against British Petroleum (BP) by the United States and the five Gulf states arising from the 2010 Deepwater Horizon Oil Spill disaster. The global settlement is worth more than \$20 billion and will be paid out over a 15-year period beginning in 2017 and ending in 2031, with interest and additional payments paid no later than 2032. Louisiana is anticipated to receive a minimum of \$6.8 billion for claims related to natural resource damages under the Oil Pollution Act, Clean Water Act civil penalties, and the state's various economic claims.

The Consent Decree also contained an agreement to allocate \$8.1 billion in natural resource damages, including a minimum of \$5 billion specifically for Louisiana, among five different restoration goals and 13 different restoration categories designed to meet those goals. This amount includes the \$1 billion BP previously committed to pay for early restoration projects.

Under the Consent Decree, BP must pay the following:

- Up to \$8.8 billion for natural resource damages, which includes \$1 billion in early restoration projects
- \$5.5 billion (plus interest) for Clean Water Act civil penalties (subject to the **RESTORE** Act)
- \$600 million for other claims

Additionally, BP has entered into a separate agreement to pay \$4.9 billion to the five Gulf states, and up to a total of \$1 billion to several hundred local governmental bodies to settle claims for economic damage suffered as a result of the spill.

A breakdown of the Louisiana share of these funds is as follows:

- A minimum of \$5 billion for natural resource damages, which includes \$368 million previously allocated for early restoration projects
- A minimum of approximately \$787 million for Clean Water Act civil penalties (subject to the RESTORE Act)
- \$1 billion for state economic damages

Combined Settlements. This settlement, combined with prior Deepwater Horizon Oil Spill-related settlements and recoveries, totals approximately \$8.7 billion over 15 years for Louisiana coastal restoration and economic damage. Entry of the Consent Decree and completion of the Final Programmatic Damage Assessment and Restoration Plan and Final Programmatic Environmental Impact Statement, which governs the use of the NRDA settlement funds, has allowed the state to move forward with identifying and implementing critical restoration projects.

OTHER SIGNIFICANT FUNDING SOURCES

The **RESTORE** Act was signed into law on July 6, 2012 and creates a Gulf Coast Ecosystem Restoration Council (RESTORE Council), consisting of the governors of the five Gulf Coast states and the heads of six federal agencies. The Council's Gulf Coast Restoration Trust Fund (RESTORE Trust Fund) will receive 80% of the Deepwater Horizon Oil Spill Clean Water Act civil penalties for purposes of restoring the long-term health of the natural ecosystems and economy of the Gulf Coast region. These funds will be received over the 15-year period ending April 4, 2031.

Louisiana's share of the RESTORE Trust Fund over 15 years is as follows:

- Direct Component approximately \$260.4 million
- Spill Impact Component approximately \$551.5 million
- Centers of Excellence Funding Component approximately \$26.6 million

PUBLIC ENGAGEMENT AND RESTORATION PLANNING

In order to expend Direct Component or Spill Impact Component funds, CPRA is required to submit a plan describing how it will use those funds. On January 18, 2017, the state's First Amended RESTORE Plan (Plan), which describes how the state will use these funds over 15 years, was approved by the CPRA Board for submission to the U.S. Department of Treasury (Treasury) for expenditure of Direct Component funds and to the RESTORE Council for expenditure of Spill Impact Component funds. The Plan has been accepted by the Treasury and approved by the RESTORE Council as a prerequisite to CPRA submitting grant applications to fund projects under the Plan. Under this Plan, the state committed to funding two projects and two programs for a total of approximately \$811.9 million:

- Direct Component (~\$260.4 million):
 - Calcasieu Ship Channel Salinity Control _ Measures project (~\$260.4 million)
- Spill Impact Component (~\$551.5 million):
 - Houma Navigation Canal Lock _ Complex project (~\$366 million)
 - Adaptive Management Program (~\$60.9 million)
 - Parish Matching Program (up to \$100 million)
 - Contingency funds (~\$24.6 million)

CPRA also has five projects totaling \$38.3 million that have been selected for funding under the Council-Selected Restoration Component as part of the Council's Initial Funded Priorities List (FPL) approved December 15, 2015. Planning activities for the following projects and programs will be funded under the Initial FPL:

- River Reintroduction into Maurepas Swamp project (\$14.2 million)
- Golden Triangle Marsh Creation project (\$4.3 million)
- Biloxi Marsh Living Shoreline project (\$3.2 million)

- West Grand Terre Beach Nourishment project (\$7.3 million)
- Lowermost Mississippi River Management Program (\$9.3 million)

CPRA will submit additional projects for funding once the RESTORE Council opens subsequent solicitations for project proposals under the Council-Selected Restoration Component.

The NFWF Gulf Environmental Benefit Fund (GEBF) was established in early 2013 as an outcome of plea agreements for the Deepwater Horizon Oil Spill. A total of \$2.544 billion will be directed to NFWF over a five year period to support projects that remedy harm to natural resources that were affected by the spill.

In Louisiana, the funds must be allocated solely to barrier island restoration projects and river diversion projects along the Mississippi and Atchafalaya Rivers. NFWF must give appropriate consideration to Louisiana's master plan and the LCA River and Delta Study. Under the allocation formula and other provisions contained in the plea agreements, the GEBF will receive \$1.272 billion over a five year period for project expenditures in Louisiana.

To date, NFWF has awarded over \$465 million from the GEBF for 12 projects in Louisiana that were selected for funding following consultation with CPRA, the FWS, and NOAA. The projects reflect the fundamental components of the master plan and focus on actions to restore barrier islands and implement river diversions, in accordance with the terms of the plea agreements. These investments in planning, engineering and design, and construction are critical to the implementation of the master plan and to the long-term sustainability of one of the most productive, unique, and imperiled coastal and estuarine ecosystems in the world.

NFWF is engaged in consultation with CPRA, FWS, and NOAA to identify priority projects for future consideration under the GEBF. Review of the 2017 cycle proposals is expected to begin in the spring of 2017.

NRDA restoration efforts were further refined when Louisiana released the final version of its first post-settlement project-specific restoration plan in January 2017. This plan informs the public about Deepwater Horizon Oil Spill NRDA restoration planning efforts and approves approximately \$22.3 million in engineering and design work for six restoration projects. These projects would restore wetlands, coastal, and near-shore habitats; habitat on federally managed lands; and habitat for birds. The six projects are as follows:

- Terrebonne Basin Ridge and Marsh Creation Project: Bayou Terrebonne Increment
- Barataria Basin Ridge and Marsh Creation: Spanish Pass Increment
- Lake Borgne Marsh Creation: Increment One
- Queen Bess Island Restoration
- Rabbit Island Restoration
- Shoreline Protection at Jean Lafitte National Historical Park and Preserve

Once engineering and design work is completed, Louisiana will evaluate the feasibility of these projects and develop a restoration plan for the construction of the projects. If all six projects are feasible, construction is estimated to cost over \$460 million.

GOMESA established a program in 2006 to create a dedicated funding stream for coastal restoration and risk reduction activities for the four Gulf States that permit outer continental shelf (OCS) exploration. Beginning in 2017, these states will receive 37.5% of all qualified OCS revenues. Louisiana is estimated to receive the largest allotted portion among the states.

GOMESA funds may be used for five purposes:

- 1. Projects and activities for coastal restoration, by a 15% state cost share through the end of the risk reduction, or conservation program's current authorization. Because of the importance of the program, CPRA is working to 2. Mitigation of damage to fish, wildlife, or ensure re-authorization beyond 2019.
- natural resources

3.	Implementation of a federally-approved marine, coastal, or comprehensive conservation management plan
ŀ.	Mitigation of the impact of OCS activities by funding onshore infrastructure projects
ō.	Planning assistance and administrative costs of compliance, not to exceed 3%
by i anc ⁻ ur ong	iisiana's CPR Trust Fund is largely supported mineral revenues and severance taxes on oil gas production on state lands. The CPR Trust of provides funding for the coastal program's going operating expenses and for continued orts in coastal restoration and risk reduction.
Nor Cor hre or pro ha s 9 do 201 ha s 9 do 201 vith are eng 201	(PPRA was originally authorized as part of the nindigenous Aquatic Nuisance Prevention and atrol Act of 1990 and has since been reauthorized be times through 2019. CWPPRA funds are used blanning and implementing projects that create, tect, restore, and enhance wetlands in coastal isiana. The current net Louisiana wetland area to CWPPRA has protected, created, or restored 6,806 acres. In addition, more than 355,647 litional acres have been enhanced. As of October 6, the program has authorized 210 projects to 108 currently constructed. Another 23 projects currently under construction, 23 are in the pineering and design phase, and 57 have been authorized or transferred to other programs. (PPRA projects are operated, maintained, and haged for a 20-year project lifespan.
Spo ev cha circ anc o r	/PPRA currently receives a 13.07% share of ort Fish Restoration and Boating Trust Fund enues, so the total amount of funds can inge on an annual basis depending on umstances related to the state of the economy d consumer spending. Louisiana is expected eceive between \$75 million and \$80 million year through the program, which is matched

Title VII of the 2007 WRDA/Energy and Water **Appropriation Act** authorizes USACE to address the problem of coastal land loss in the Louisiana Coastal Area and to take measures to restore coastal ecosystems and reestablish flood and storm surge risk reduction for the local population. Funding for WRDA projects through the Energy and Water Appropriation Act largely depends on projects being approved by USACE's Chief Engineer, on the availability of federal funds, and on political support. CPRA is following the development of USACE draft implementation plans for consistency with the 2017 Coastal Master Plan and to determine where there may be overlap or potential funding opportunities for nonstructural projects in areas where USACE authorizes mitigation measures and appropriates funds for those measures.

Capital Outlay budget generated by the Louisiana Office of the Governor grants cash and non-cash lines of credit for state and non-state projects. CPRA anticipates receiving \$10 million per year over the next three years in Capital Outlay funding to supplement implementation of 12 projects.

Future disaster-based funding will be applied toward projects like nonstructural mitigation that remediate damage from the precipitating event. CPRA will coordinate closely with other state agencies to direct applicable future disaster funds toward implementation of nonstructural projects identified in the 2017 Coastal Master Plan.

Grants from businesses, industry, large corporations, and national philanthropic organizations are also a potential future funding source for projects.

PHASING IN PROJECTS: PREPARATIONS FOR THE FIRST **IMPLEMENTATION PERIOD**

USING THE MISSISSIPPI RIVER

SEDIMENT DIVERSIONS AND MANAGEMENT OF THE MISSISSIPPI RIVER

For decades, sediment diversion projects have been models to support project implementation in a cornerstone of every coastal plan in Louisiana. Barataria and Breton Basins. We have examined not just whether we should The 2012 Coastal Master Plan called for eight build them, but how and where to build them, how sediment diversions along the Mississippi to pay for them, and how to operate them once River. Over the past several years, CPRA has built. After the 2012 Coastal Master Plan stated conducted in-depth analyses on the Lower that sediment diversions must be a part of our Breton (50,000 cfs), Lower Barataria (50,000 cfs), overall restoration strategy, these projects have Mid-Breton (35,000 cfs), and Mid-Barataria (50,000 moved from being seen as debatable concepts cfs) diversion projects in order to determine which to vital parts of the coastal landscape. This shift projects should be prioritized for engineering and was supported by the Deepwater Horizon Oil Spill design and construction. Each project was modeled settlement, which made funding for sediment to predict project effects on variables, such as land diversions more certain. building, salinity, sediment transport, nutrients, and water levels. As part of this analysis, the state Since these projects are new, not just to Louisiana also considered innovative marsh creation projects that could be implemented in conjunction with sediment diversion projects in order to enhance sediment capture and build more land.

but to coastal residents worldwide, we have pressed hard to learn more about how to carefully redirect portions of the Mississippi River's flow. CPRA and USACE have worked together since the 2012 Coastal Master Plan on the LCA River and Delta This modeling effort helped inform CPRA's decision Study to develop cutting edge technical models in fall 2015 to recommend that the Mid-Breton and to better understand and predict the effects of Mid-Barataria diversions move forward to preliminary using river resources for large-scale restoration engineering and design. Over the next several projects, such as Mississippi River sediment years, CPRA will work to optimize operations, diversions as well as projects in adjacent basins. formulate the final project design, and apply These models have led to improvements in our for appropriate construction permits in order understanding of river and estuarine dynamics to construct these foundational projects for the and to the development of river and basin wide



Rendering courtesy of LSU Coastal Sustainability Studio

Mid-Barataria Sediment Diversion rendering showing how the diversion could build land over time LOUISIANA'S COMPREHENSIVE MASTER PLAN FOR A SUSTAINABLE COAST 133

master plan. At the same time, planning efforts will continue to evaluate additional diversions.

Our models, as well as advanced planning and engineering and design of sediment diversions, have taught us a lot about how to operate sediment diversions in a way that builds and sustains land without producing excessive flooding, as well as how to optimize the delivery of sediment to the wetland basins. Some of this learning was incorporated into projects included in the 2017 Coastal Master Plan (e.g., incorporating a base flow into the operating regimes of the Mid-Barataria and Mid-Breton sediment diversions).

Additionally, synergistic activities provide opportunities to assess options for the use of Mississippi River water and sediment resources. These include the Lowermost Mississippi Management study, funded by the Gulf Coast Ecosystem Restoration Council, and private initiatives such as Changing Course. As these efforts unfold and as CPRA moves forward with design of the Mid-Barataria and Mid-Breton diversions, we will learn more about how to effectively utilize river water and sediment to rejuvenate our estuarine basins and build and sustain land. We will use all available tools to identify areas with the greatest need for river sediment and water, and we are open to innovative solutions. Our analyses will consider river management options under variable relative sea level rise and Mississippi River water and sediment discharge scenarios.

Our cumulative knowledge will provide the foundation of Mississippi River management projects in the 2022 Coastal Master Plan. CPRA is committed to sediment diversions and to fully exploring how to maximize use of riverine freshwater and sediment resources to produce a functioning deltaic system that also supports navigation and resilient coastal communities. We see this work as essential to successful restoration and protection efforts in Louisiana.

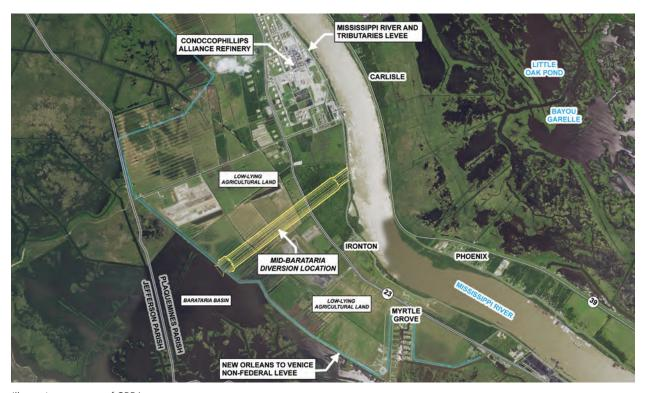


Illustration courtesy of CPRA **Mid-Barataria Project illustration**

FLOOD RISK & RESILIENCE

AN IN-DEPTH LOOK AT FLOOD RISK AND RESILIENCE PROGRAM IMPLEMENTATION

CPRA's Flood Risk and Resilience Program focuses the CPRA Board, Resiliency TAC, Flood Risk and on implementing nonstructural projects, increasing Resilience Stakeholder Group, and Floodplain flood risk awareness, and supporting state-level Manager's Group. policies that promote wise development and greater More in-depth policy recommendations. CPRA has enhanced its policy recommendations to better promote the programmatic measures needed to reduce flood risk and enhance community resilience. Key policy recommendations pertain to: planning (including comprehensive, multi-jurisdictional, land use, and recovery plans); hazard mitigation planning; regulatory tools (including local ordinances, the National Flood Insurance Program, and Coastal Zone Management Program); infrastructure and building standards; and capital improvement plans and incentives. These recommendations aim to augment project implementation, and to promote flood risk reduction measures in local and state planning efforts. They also take into consideration recent federal guidance promoting increased flood risk management standards. The holistic approach summarizes current state and parish activities, notes areas for improvement, and identifies specific recommendations for other state agencies, parish governments, local academics, and NGOs.

resilience across the Louisiana coast. Building upon past efforts, CPRA has expanded and refined the nonstructural projects, programmatic details, and policy recommendations first introduced in the 2012 Coastal Master Plan. As part of the 2017 Coastal Master Plan, the Flood Risk and Resilience Program creates a comprehensive strategy to identify and prioritize nonstructural projects and provides a robust program framework to implement recommended projects. Key advances include: Updated modeling and analysis for nonstructural project implementation. An increased focus on effective implementation has led to more refined nonstructural project areas. Advances in the simulation of storm surge based flooding have enabled the identification of the most-at-risk communities both today and over the next 50 years. Lastly, newer datasets about the building stock and assets at risk, as well as added population growth scenarios, have improved the assessment of potential future economic damages and aided in the evaluation CPRA's Flood Risk and Resilience Program builds of nonstructural projects.

upon the great progress carried out by other state agencies and local parishes across coastal Louisiana More robust program framework. The Flood Risk and Resilience Program's framework, developed over the last decade. The devastation of Hurricanes in coordination with key stakeholder groups and Katrina and Rita in 2005 led to the nation's largest partners, has been improved to promote a more home elevation program. Subsequent hurricanes coordinated coast wide approach to project have created the impetus to implement many types of flood risk reduction projects and to develop implementation. Key elements of this framework local community plans. Several state agencies have include: the methodology for analyzing and been working to increase community resilience, prioritizing nonstructural projects; nonstructural including OCD-DRU, GOHSEP, and DOTD. CPRA application process for parishes; program policies and procedures; project specific policies and procedures; recognizes these agencies' tremendous efforts to and identification of potential funding sources for help coastal Louisiana communities rebuild from storms more safely and to promote smarter future nonstructural projects. development. As the Flood Risk and Resilience Expanded resilience-focused collaborations. Program is implemented, CPRA is proactively To better develop and implement the Flood partnering with other agencies to incorporate Risk and Resilience Program, various groups lessons learned, share data, leverage institutional have been assembled to promote interagency expertise, and develop closer interagency coordination and cross-sector dialogue. These groups include and collaboration.

the Flood Risk and Resilience Subcommittee of

2017 NONSTRUCTURAL RISK REDUCTION **PROJECT RECOMMENDATIONS**

Nonstructural mitigation measures may include non-residential structure floodproofing, residential structure elevation, or residential structure acquisition. In total, 32 project areas were recommended for nonstructural mitigation in the 2017 Coastal Master Plan. The 2017 nonstructural risk reduction projects include over 26,000 structures recommended for mitigation at a cost of \$6 billion. This includes approximately 1,400 floodproofings, 22,400 elevations, and 2,400 voluntary acquisitions.

Selected in conjunction with structural protection projects, nonstructural risk reduction projects were recommended primarily based on their ability to reduce expected annual damage and to provide benefits to areas with high vulnerability to future flood depths. However, 10 nonstructural risk reduction projects were also identified as prerequisites to proposed structural protection projects that resulted in increased flood depths outside the levee system.

In coordination with recent federal resilience policy recommendations, the 2017 nonstructural risk reduction project recommendations employ the state's best available climate science and include mitigation standards that are not tied to a static FEMA Base Flood Elevation (BFE). Projects slated for the initial implementation period (years 1 to 30) are designed to reduce economic damage due to 100-year flood depths occurring 10 years into the future, while projects selected in the last implementation period (years 31 to 50) are designed to reduce economic damage due to flood depths occurring 25 years into the future. These recommendations are intended to provide planning level estimates rather than a list of specific structures to be mitigated, which will be determined by the parish.

OVERVIEW OF THE PROGRAM AND PARISH APPLICATION PROCESS

The Flood Risk and Resilience Program is an important component of CPRA's objective to reduce storm surge based flood risk across coastal Louisiana. It aims to reduce coastal flood risk through the development and implementation of nonstructural risk reduction projects and related polices over the next 50 years.

The program sets forth the process and requirements for parishes to implement the nonstructural mitigation measures recommended in the 2017 Coastal Master Plan. Development of the program was influenced by extensive outreach efforts that focused on integration of federal and state agency best practices, while recognizing the local context of coastal communities and the robust knowledge of parishes that have implemented mitigation measures to support effective, locally appropriate solutions.

An in-depth assessment of future flood risk and vulnerability paired with consideration of existing and recommended structural protection projects allows the program to focus on the set of projects that most effectively reduced future flood risk and to direct resources to areas of highest need. The Flood Risk and Resilience Program is designed to fill existing gaps, offer greater flexibility to parish grant administrators, streamline programmatic requirements, encourage wider participation from vulnerable communities, and focus on areas of critical need and greatest storm surge flood risk. The program is also designed to adaptively respond to local needs by enabling parishes to further develop and refine nonstructural projects. All nonstructural risk reduction projects are considered voluntary. It may be necessary to divide CPRA's nonstructural project areas into smaller subprojects to accommodate limits in available funding and implementation capacity. The parishes will need

to determine which specific structures within the project area can be mitigated first with the available funding. Parishes will need to prioritize properties in the following order of importance: (1) structures benefitting Low to Moderate Income households; (2) properties that are owner occupied/primary residences; (3) properties contiguous to one another (or that complete an area of contiguous mitigation); and (4) properties with the highest flood depths. Parishes may also want to consider prioritizing based on repetitive or historical flood loss (with or without insurance). See Appendix E, *Flood Risk* and Resilience Program Framework, to read more about CPRA's nonstructural project development and an overview of the application process. For more details on the application process, see Attachment E4, Parish Applicant's Handbook.

POLICY RECOMMENDATIONS

While a major component of the Flood Risk and Resilience Program is to determine effective nonstructural projects and to support project implementation, focusing on the mitigation of structures alone is not sufficient to meet the challenges of increasing flood risk and coastal climate adaptation. There are a wide range of policies and programmatic measures that can be undertaken to reduce flood risk to individuals and communities. These policy recommendations aim to further the progress made by GOHSEP, OCD, DOTD, and coastal parishes, and to support and enhance these entities' ongoing resiliency efforts. Programmatic measures, such as land use planning, hazard mitigation planning, flood ordinances, and building codes can reduce risk to future community development and, therefore, are integral elements of achieving risk reduction goals across coastal Louisiana. Attachment E1, Policy Recommendations, describes key policy recommendations that can advance communities' collective ability to reduce flood risk through methods beyond the mitigation of individual structures.

FLOOD RISK OUTREACH AND EDUCATION

2017 NONSTRUCTURAL PROJECTS



RELATED INITIATIVES

In addition to the Flood Risk and Resilience Program, CPRA coordinates with other state and federal initiatives to leverage resources and promote consistency across state agencies and federal programs.

National Disaster Resilience Competition. In 2014, HUD, in conjunction with the Rockefeller Foundation, launched the NDRC to allocate \$1 billion in CDBG funds. The competition challenged applicants to brainstorm effective and innovative resilience-building strategies in disaster affected areas. OCD-DRU worked with CPRA and local parishes to submit a proposal for the competition, and the state was awarded \$92.6 million at its conclusion. These funds will support two programs: the LA SAFE Fund and the Community Resettlement of Isle de Jean Charles. CPRA's future flood risk and economic damage data and datasets outlining areas that may experience minimal future flood risk were instrumental in developing the state's application and resilience-building strategies.

LA SAFE. The LA SAFE Framework complements the master plan and promotes the advancement of community planning and risk reduction goals across the coast. LA SAFE notes that, "while the Coastal Master Plan focuses on techniques to reverse negative environmental trends while remaining mindful of the cultural and social uniqueness of our communities and our way of life, LA SAFE takes a people-driven approach to maintain that unique way of life while remaining mindful of the future risk projections at the state's disposal." LA SAFE's policy framework takes "a three pronged approach to the future of our coastal parishes," with a development strategy that will: "depart from our most vulnerable geographies, fortify economic assets and maintain a community development footprint to service those assets, and finally, maximize underdeveloped areas - in which minimal risk is projected - as a catalyst for thoughtful, high-quality community development in our high-ground territories." As OCD-DRU's LA SAFE and CPRA's Flood Risk and Resilience Program continue to advance, the two entities

will coordinate and collaborate across initiatives to maintain a consistent approach to resilience planning and nonstructural risk reduction project implementation across coastal Louisiana.

In early 2017, OCD-DRU will launch a planning process to commence LA SAFE Fund activities. This process will pilot in six initial parishes – Jefferson, Lafourche, Plaquemines, St. John the Baptist, St. Tammany, and Terrebonne. The goal of this initial planning effort is to work directly with communities to develop a resilience strategy mitigating current and future environmental, social, and economic risks and vulnerabilities. Once the six parish strategies are completed, OCD-DRU, along with its partners, will work to implement the programs, projects, and policies proposed within.

Southwest Coastal Louisiana Feasibility Study.

The Southwest Coastal Louisiana Feasibility Study recommends nonstructural hurricane and storm surge damage risk reduction measures and ecosystem restoration projects in Calcasieu, Cameron, and Vermilion Parishes in southwest Louisiana. CPRA and USACE have worked together to develop the project, and the National Economic Development (NED) Plan supports master plan recommendations requiring the inclusion of climate change and sea level rise in the evaluation of potential nonstructural risk reduction measures.

Recommended nonstructural risk reduction measures are 100% voluntary, and 3,961 residential and nonresidential structures meet the initial eligibility criteria. The project cost for initial implementation is \$906 million, and the expected annual benefits for addressing all structures within the 25-year floodplain are approximately \$204 million. Recommendations for this study are an essential part of an overall strategy to reduce risks associated with hurricanes and storm surge damage to the communities in southwest Louisiana. The nonstructural risk reduction projects recommended in the 2017 Coastal Master Plan are consistent with the areas and measures that were explored in the NED plan, and CPRA supports the ongoing work of this study to further reduce risk in these communities.

STRUCTURAL PROTECTION

AN IN-DEPTH LOOK AT HOW STRUCTURAL PROTECTION PROJECTS **ARE IMPLEMENTED**



Photo courtesy of CPRA Morganza to the Gulf Floodgate

CPRA is moving forward with planning, engineering which incorporated new project costs and updated and design, and construction of multiple risk economic benefits. The overall project system is designed through 2085. The updated plan consists reduction efforts throughout coastal Louisiana. In some cases, like Morganza to the Gulf, the state of approximately 98 miles of earthen levee (the has contributed funding and works with the local eastern extent of the authorized levee alignment levee district to implement project features. In other ties into Larose to Golden Meadow levee south of cases, CPRA has funded additional planning level the GIWW); 22 floodgates on navigable waterways; efforts to advance risk reduction efforts around 23 environmental water control structures; and a Lake Pontchartrain, southcentral Louisiana, and lock complex consisting of a lock in the Houma Navigation Canal measuring 110 feet wide by in the Upper Barataria region. 800 feet long, an adjoining floodgate measuring 250 feet wide, and a dam closure.

Morganza to the Gulf HSDRRS. Since 2004 when Morganza to the Gulf was authorized, USACE, the State of Louisiana, and the Terrebonne Levee and Lake Pontchartrain Barrier. The 2012 Coastal Conservation District (TLCD) have partnered to Master Plan included consideration of a project develop and implement a hurricane protection to build a protective barrier across the mouth of system for Terrebonne and Lafourche parishes. The Lake Pontchartrain. With increasing flood risk to project was designed to provide hurricane and storm the adjacent communities along Lake Pontchartrain surge risk reduction benefits while ensuring there due to storm surge, and with no tangible barrier would be no drawbacks to navigational passage currently erected to protect these communities, and tidal exchange. CPRA and TLCD have been the continued analysis into this project's feasibility handling construction aspects of the project. TLCD was approved to move forward. One of the missing has self-imposed a sales tax bond to ensure project components of the initial project design and stages are completed. analysis was the incorporation of data pertaining to potential impacts along the Mississippi coast. The Hurricanes Katrina and Rita prompted updates to initial project provided potential cost-effective risk overall construction standards that aim to provide reduction between \$2.1 billion and \$10.4 billion. protection up to a 100-year level storm event. Even with this potential positive impact on the Changes to the original project design were included Louisiana coast, a considerable investigation to in USACE's Post Authorization Change Report, discover whether engineering and design would,

in fact, return these benefits while safeguarding the State of Mississippi was imperative.

Through collaboration with USACE at the Mississippi Coastal Improvement Program, strategic assets for the State of Mississippi were incorporated into overall project modeling analysis, along with land features and existing protection structures. A number of storms of varying intensities were optimized specifically for this project to mimic the effects of a 100-year level storm event. Extensive modeling analysis has confirmed the storm surge and damage reduction benefits of the project.

Southcentral Coastal Hurricane Protection Study.

The proposed implementation of a 100-year level hurricane risk reduction system for the southcentral portion of coastal Louisiana has now progressed to a feasibility stage. New storm surge and wave modeling data has been generated since the 2012 Coastal Master Plan to help determine the 100-year storm surge level, the level of risk reduction needed, and which existing levees provide sufficient risk reduction. Primarily focused on St. Mary and Iberia Parishes, significant progress has been made to develop future expected costs associated with the risk reduction system, in addition to assuring that any proposed construction alleviates any potential impacts to coastal wetlands. With a more accurate prediction of expected construction costs now

available, the next phases of project planning and development can proceed.

Although local planning efforts were incorporated into this study, a more formal public participation process will be conducted to ensure that project preferences meet the interests of the affected communities. Additionally, CPRA's Real Estate and Land Rights Division will work with St. Mary and Iberia Parishes to determine actual property acquisition costs, which will provide further clarity on the scope of the projects.

Upper Barataria Risk Reduction. Stormwater runoff from St. James, St. Charles, St. John the Baptist, and portions of Lafourche Parishes feeds into the wetland areas west of Highway 90 in the Upper Barataria Basin. During a major storm event, the combination of stormwater runoff and infiltrating storm surge can cause an increase in flood risk to the adjacent communities. For the 2012 Coastal Master Plan, a conceptual project was evaluated that would build a storm surge protection barrier along Highway 90 to reduce the affects from storm surge. More detailed evaluation of the combined effects of storm surge and rainfall was conducted following the 2012 plan to identify a preferred alignment and estimate project costs, while ensuring that the project can proceed to construction.

PARISH SUPPORT FOR MORGANZA TO THE GULF **HELPS DRIVE FUNDING AND IMPLEMENTATION**

POLICY TOOLS

FEDERAL AND STATE POLICIES SUPPORT SUCCESSFUL IMPLEMENTATION

FEDERAL POLICIES

Executive Order 13690. In response to recent Plan Data Viewer. devastating flood events and the ongoing challenges facing the National Flood Insurance Program, there Mid-Barataria Sediment Diversion Project on the Federal Permitting Dashboard. In January 2017, the White House Federal Permitting Improvement Steering Council rendered approval to Gov. John Bel Edwards' request to include the Mid-Barataria Sediment Diversion project on the Federal Permitting Dashboard, a government-wide effort to streamline the federal permitting and review process while increasing transparency. The dashboard is just one tool within a larger strategy to facilitate enhanced interagency coordination for any infrastructure project of size, complexity, and significance that might experience a lengthy federal environmental review and permitting process.

has been an increased focus across the nation on lowering communities' future flood risk in order to lower future disaster recovery costs. In January 2015, President Obama issued Executive Order 13690, which proposed a new Federal Flood Risk Management Standard. The goal of the policy is to lessen the impacts of climate change and to increase the resilience of communities. Federal agencies are afforded flexibility in determining how to implement the recommended standards, which include several methods for determining the floodplain:

- Utilizing data and methods informed by best available, actionable climate science that integrates current and future changes in flooding
- Building 2 feet above the 100-year (1% annual chance) BFE for most standard projects and 3 feet above BFE for critical buildings, such as hospitals and evacuation centers
- Building to the 500-year (0.2% annual chance) flood elevation for critical infrastructure

Additionally, the executive order directs federal Department of Transportation and Development. DOTD works to implement flood control projects and support programmatic measures that reduce the impact of flooding through the National Flood Insurance Program (NFIP). The Statewide Flood Control Program reduces flood risk to areas experiencing structural damage or agricultural losses through a range of projects, including channel enlargement, levees, pump stations, relocation of homes and businesses, retention ponds, and other measures. With an average of \$10 million in available funds, the program emphasizes a state wide approach where 55% of funds are allocated to rural areas and 45% to urban areas.

agencies to use, where possible, natural systems, ecosystem processes, and nature-based approaches when developing design alternatives for consideration. This executive order applies to all federal agencies and associated grants and, therefore, CPRA is aligning state practices to be consistent with federal programs and standards. CPRA recommends that local parish and municipal governments adopt higher freeboard requirements, such as the FEMA Flood Insurance Rate Map (FIRM) BFE +2 for standard projects and BFE +3 for critical infrastructure, or building to the 500-year flood elevation as recommended by federal policy. CPRA also encourages local elevation requirements to be based on the best available climate science, such

as 100-year flood depths derived from the 2017 CLARA model as available through the Master

STATE POLICIES AND PROGRAMS

CPRA collaborates with a number of state agencies and other entities to ensure that information developed through the master plan is available to support planning efforts coast wide. The State Steering Committee provides an opportunity for representatives from state departments and agencies to receive regular updates from CPRA and share their input. By working together, CPRA and its partners ensure that information is shared and used to inform refinements to the master plan, projects, and programs led by CPRA.

Additionally, DOTD acts as the State Coordinating Agency for the NFIP and Community Rating System (CRS) to promote implementation of and compliance with NFIP regulations to prevent the loss of life and property due to flooding. DOTD supports parish and municipal jurisdictions by performing field audits in the floodplains and educating officials and citizens to reduce risk; remain compliant; and maintain availability of flood insurance, disaster assistance, SBA, VA, and FHA loans. Almost all federal dollars require NFIP compliance. DOTD also works to support local parishes and communities to go beyond minimum NFIP requirements by enrolling in the CRS program. Communities can build more safely and substantially reduce flood insurance premiums as they improve their CRS score. DOTD supports these activities by providing education and state coordination with FEMA and local communities to adopt higher standards. DOTD has also been appointed as Louisiana's Cooperating Technical Partner to assist FEMA in the development of Louisiana's FIRMs, delivering high-quality risk data, increasing awareness of flood risk, and promoting community mitigation actions. Additionally, DOTD's Public Works and Water Resources Division supports other Water Resources Development Programs, such as the USACE Water Development Program, NRCS Watershed Development Program, Levee Districts of Louisiana Technical Assistance Program, and the Cooperative Program with USGS.

For more information on these DOTD programs, visit http://wwwsp.dotd.la.gov/Inside LaDOTD/ Divisions/Engineering/Public Works/

Department of Natural Resources/Consistency.

DNR-OCM is responsible for the maintenance and protection of the state's coastal wetlands and is charged with implementing the Louisiana Coastal Resources Program and the Coastal Zone Management Program in order to balance natural resource conservation and coastal development. As part of these management duties, DNR-OCM oversees the Coastal Use Permit (CUP) process and works to ensure that any new development avoids or minimizes impacts to wetlands. As compensatory wetland creation, enhancement, restoration, and risk reduction projects are at times necessary in

the CUP process, these projects must also be consistent with the master plan.

Beneficial Use. Beneficially using dredged material to rebuild wetlands is a strategy whose widespread adoption is universally supported and long overdue. Since 2009, the state, through DNR-OCM, has required private applicants who dredge more than 25,000 cubic yards of sediment to place the dredged material in a coastal restoration project or pay a fee. However, the state's regulations do not apply to USACE. Because USACE maintains federal navigation channels, they dredge more sediment than any other entity in Louisiana, averaging about 80 million cubic yards per year. Some of the material is used beneficially, but much of it is disposed of in upland disposal sites or in the Gulf of Mexico. Additional funding in USACE's dredging budget or from external sources, such as the Federal Harbor Maintenance Trust Fund, could be used to supplement the USACE budget for this purpose. The state recommends that this and other options be fully explored. Bringing in sediment from outside the system and using renewable sediment sources are fundamental principles of the master plan.

CPRA fully supports beneficial use of dredged material and has financed many beneficial use projects in the past, including projects utilizing sediment from the Calcasieu Ship Channel, the Mississippi River Navigation Channel, the Houma Navigation Canal, and the Atchafalaya River. As the state implements the large-scale marsh creation projects laid out in the master plan, it is imperative that we use the sediment from all applicable dredging activities.

State Hazard Mitigation Plan. GOHSEP produces the State Hazard Mitigation Plan (SHMP), which analyzes a range of climatological, geological, and human-influenced hazards, and assesses the relative risk they pose to parishes. CPRA offers support by sharing sea level rise, subsidence, and future flood risk information used to develop the master plan. For instance, in the most recent 2014 SHMP discussion of climate change and future coastal conditions, there is extensive information in the land loss profile about projections of future land

loss and economic damage in various coastal Louisiana parishes due to global sea level rise and subsidence between 2014 and 2024.

Hypoxia Task Force. The Mississippi River/Gulf of Mexico Watershed Nutrient Task Force, or "Hypoxia Task Force," was established in 1997 to understand the causes and effects of eutrophication in the Gulf of Mexico and to coordinate management activities throughout the Mississippi-Atchafalaya River Basin to reduce its impacts. These activities include improvements in management of both point sources and nonpoint sources of nutrient pollution to reduce inputs into the river system. Every five years, the Hypoxia Task Force updates its Gulf Hypoxia Action Plan to assess actions taken, discuss success stories, and prioritize future efforts.

A critical component to the state aligning to the goals of the Gulf Hypoxia Action Plan has been development of the 2014 Louisiana Nutrient Management Strategy. The implementation strategy focuses on six key areas: river diversions, nonpoint source pollution management, point source pollution management, incentives, leveraging opportunities, and new science-based technologies and applications.

The Louisiana Nutrient Management Strategy is being implemented by an interagency team with members from CPRA, DEQ, the Department of Agriculture and Forestry, and DNR. Also, with the development of the System-Wide Assessment and Monitoring Program (SWAMP), numerous additional water quality monitoring stations will be added throughout Barataria Basin and Breton Sound to improve our spatial and temporal understanding



Photo courtesy of Lindsey Janies Photography Fucich Bayou (where it meets Breton Sound)

EXECUTIVE SUMMARY PROGRESS ON THE GROUND

DEVELOPING THE MASTER PLAN

2017 COASTAL MASTER PLAN

While these areas are technically outside of the role of CPRA today, this type of integrated approach will be crucial to achieving the goals and objectives of the master plan. As Louisiana continues to evolve its understanding of flood risk to be even more comprehensive, needs may arise for additional coordination, new or enhanced efforts, and possibly legislation so that the state's ability to evaluate, plan for, and respond to flood risk matches the water's power to flow over existing lines of political subdivisions and agency responsibility.

of water quality within our coastal waters. These

additional monitoring sites will not only provide

improved baseline water quality data but will also help

inform master plan models and measure proposed

Comprehensive Watershed Management. Any

resident of Louisiana can tell you that flood risks are

not limited to surge from tropical weather events.

Louisiana is a state of rivers and distributaries,

bayous and streams, and among the states with

the greatest amount of precipitation in the nation.

When water emergencies occur, floodwaters follow

hydrologic and watershed boundaries without regard

for political borders or agency jurisdiction. The 2016

rainfall-induced flood events, for example, led to

federal disaster declarations in 22 parishes and

many were outside the coastal zone. It is clearer

than ever that future calculations of flood risk

across Louisiana will need to take a comprehensive,

watershed approach. It will need to consider


coastal threats, rainfall events, and even internal

drainage and stormwater management concerns in a

holistic manner.

changes to water quality in coastal Louisiana.

LOUISIANA'S COMPREHENSIVE MASTER PLAN FOR A SUSTAINABLE COAST 145



Chapter 6 LOOKING TO THE FUTURE

Photo courtesy of CPRA Shrimp boat at sunset

 ADAPTIVE MANAGEMENT • INFORMATION ACCESS • LEADING THE NATION CONTINUOUS EVOLUTION

ADAPTIVE MANAGEMENT

CPRA'S ADAPTIVE MANAGEMENT PLAN CONTINUALLY IMPROVES DECISION MAKING BY REDUCING UNCERTAINTY OVER TIME

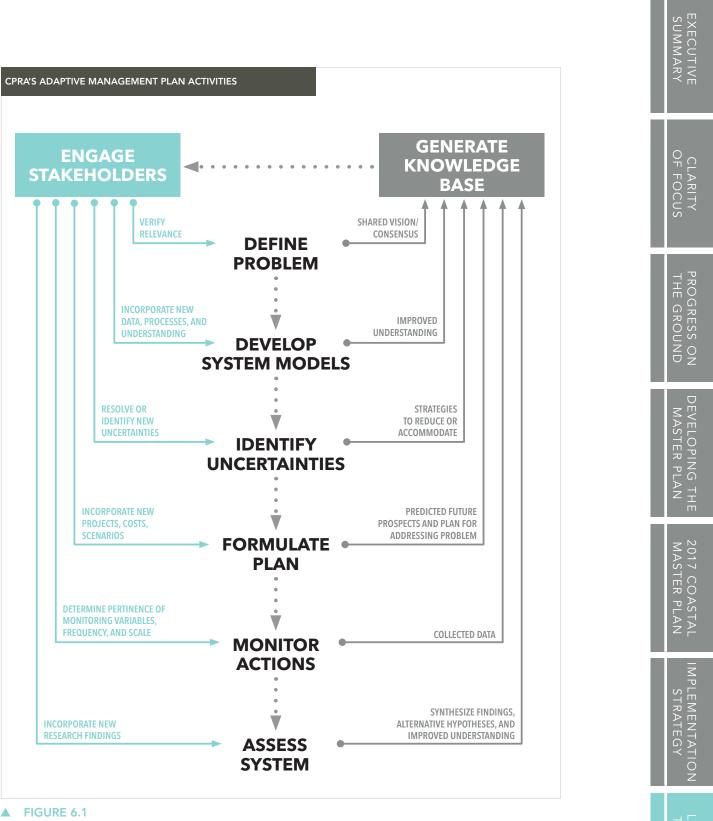
Future conditions of coastal Louisiana are highly uncertain due to the dynamics of riverine and marine processes, storm events, climate change, population growth, economic activity, and ongoing human reliance on the natural resources the coast provides. Managing such a complex system in which the natural and socio-economic systems are highly integrated is inherently difficult. In addition, coastal environments are uniquely challenged due to the interdependence and delicate balance of water, land, and economic systems and the future uncertainties associated with the magnitude and rate of climate change impacts. Adaptive management is a relatively recent science and encourages the integrated and flexible approach to land and water management that considers risk and uncertainty. It promotes solutions that are sustainable, even if conditions change, by providing a mechanism for robust decision making. Connecting short-term investments with long-term challenges and the selection of action pathways that allow for maximum flexibility of future decisions are two of the key concepts of adaptive management.

Another key concept of adaptive management is building institutional knowledge as we learn from our projects and as science evolves. It is one thing to build personal experience and knowledge at the individual level, but it is even more important to ensure that experience and knowledge does not leave the organization when people leave the organization. Adaptive management formalizes the lines of communication and institutionalizes the continual growth of knowledge as lessons are learned and as uncertainties are resolved.

Adaptive management is a management tool to link learning with policy and implementation. Adaptive management reduces the uncertainty associated with a complex program through regular system monitoring and evaluation. A structured, iterative process is used to evaluate monitoring results at regular intervals and to adjust management actions based on what has been learned. In this way, adaptive management gathers information and uses it to gain new knowledge, reduce uncertainties, and improve future management decisions.

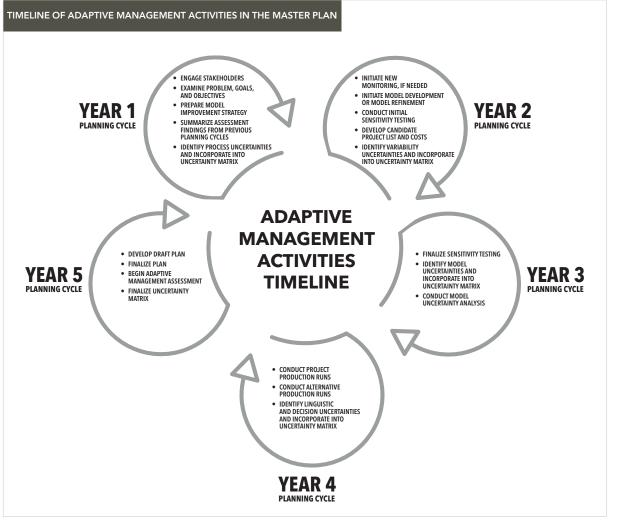
CPRA uses adaptive management in varying levels of project and program management – from the project level, to the larger hydrologic basin, to the overall master plan. CPRA incorporates all lessons learned every five years to establish an updated master plan. These five year updates are themselves adaptive management. The goal is to weave together an Adaptive Management Plan with an overarching framework that governs the master plan; all other CPRA planning efforts; and all other CPRA engineering, design, and operations activities. See Appendix F, Adaptive Management, to read more details.

As shown on Figure 6.1, CPRA is developing an Adaptive Management Plan that consists of seven activities at the program-scale: engaging stakeholders, defining the management problem, developing an existing understanding through system models, identifying uncertainties and alternate hypotheses based on experience, formulating a plan to allow continued action while learning, monitoring the effect of implementing new projects, and assessing and updating the system. These activities are incorporated into the five year master plan cycle, as shown on Figure 6.2.



CPRA's Adaptive Management Plan consists of seven activities, from engaging stakeholders to assessing and updating the system. Throughout the master plan process, stakeholder engagement is integrally connected.





▲ FIGURE 6.2

The Adaptive Management Plan includes a formal, structured approach that identifies pathways and mechanisms for integrating information into the five year master plan cycle.

ADAPTIVE MANAGEMENT AT THE PROJECT LEVEL

Adaptive management is employed at the project level to identify, develop, monitor, and evaluate projects on a repeated cycle. The master plan's goals and objectives drive the need for development of a project and determine the project's goals. If a project is actively managed, an Operational Strategy for the project will be designed and implemented. The Operations Management Team will monitor the project while the Adaptive Management Team will assess the monitoring adequacy and prepare an annual assessment of the project's performance. The two groups will continually provide feedback

to one another on the project's status, and the Operations Management Team will periodically refine the operations plan based on input and feedback from the Adaptive Management Team. On a routine and recurring basis, the performance of actively managed projects will be reviewed. CPRA will solicit input from several key perspectives: an Advisory Panel consisting of landholders, stakeholders, and other groups; the Operations Management Team; the Adaptive Management Team; and the Science and Technical Subject Matter Experts. Input from these groups will be considered as routine updates

to the project's Operational Strategy. The CPRA Board and the Louisiana Legislature approve the revised project's Operational Strategy th the annual plan. Once approved, the up project's Operational Strategy is launched a project's adaptive management cycle starts Operational changes and lessons learned active projects will be incorporated into th master plan's predictive models to reflect the science available, providing a link between p level and program-level adaptive manage Figure 6.3 summarizes the adaptive manag activities at the project level. If a project being designed when the next master issued, then the project's design is used master plan process. If a project has already

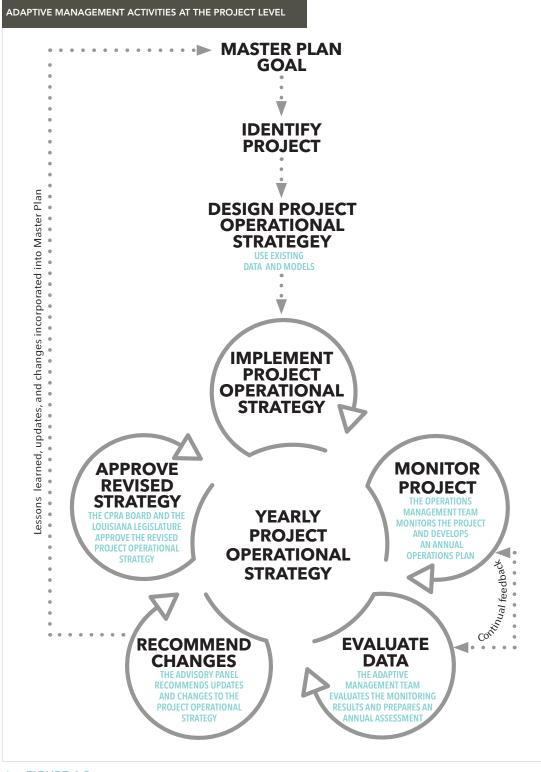
SYSTEM-WIDE ASSESSMENT AND MONITORING PROGRAM

hrough	are incorporated into the Future Without Action
odated	and into future project planning since the project
and the	and its effects are part of initial conditions by that
s anew.	time.
ed from	Adaptive management can be either active or passive.
the next	In the discussion above, adaptive management is
the latest	considered active if there are ongoing operational
project-	requirements. Active projects are more controllable
ement	and can be adjusted easily after they have been
gement	established. The system can be used differently
t is still	to obtain different outcomes. As a result, learning
plan is	can be designed into the operational strategy of
d in the	active projects to deliberately resolve uncertainties
dy been	in an experimental manner.

constructed and operated when the next master

plan is issued, then lessons learned from the project





▲ FIGURE 6.3

Adaptive management at the project level includes monitoring, evaluating, and revising the project on a yearly basis. Updates are communicated to the overall master plan to make the plan stronger and more effective.

Passive projects, on the other hand, are not actively located along the west bank of the Mississippi operated, and less controllable and less adaptable River in St. Charles Parish. Scientists learned to change. Passive projects may need to be adjusted that the Mississippi River levees, while providing or maintained for an extended period of time, necessary flood control, were also preventing and lessons learned as a result of monitoring freshwater from entering the Barataria Basin and may result in corrections to the project; however, thus contributing to wetland loss. USACE and the there is no provision for active operations. Once state (through the Water Resources Development project performance evaluations are conducted, Act) constructed the Davis Pond Freshwater Diversion managers will consider if the project or system structure in 2002 to provide a controlled flow of should have been built differently, in a different freshwater, sediments, and nutrients from the place, or with different equipment or materials, Mississippi River to the Barataria Basin. The goals and whether there are lessons learned that would of this project are to maintain favorable salinity benefit future projects of similar type. As a result, conditions in the estuary, to foster emergent marsh changes and learning happen over an extended vegetation growth, to reduce marsh loss, and to increase commercial and recreational fisheries and period of time. wildlife productivity.

Lake Hermitage Marsh Creation: A Passive Project Example. An example of a passive project is the The Davis Pond structure includes four iron-gated Lake Hermitage Marsh Creation within the Barataria 14 foot by 14 foot box culverts built into the Mississippi River levee, an inflow channel to direct Hydrologic Basin in Plaquemines Parish. The goal river water into the structure, and an outflow channel of this project is to restore brackish marsh habitat in Barataria Bay to compensate for damage caused to divert freshwater to the Barataria Basin. The by the Deepwater Horizon Oil Spill. structure also includes 19 miles of guide levees, 1.8 miles of rock weir, a pumping station, and a Once the project was researched and designed, settling basin. The total project area comprises construction began in March 2012. Sediment was 10,084 acres, including 9,300 acres of settling basin.

hydraulically dredged from a borrow area in the Mississippi River and pumped via pipeline to create approximately 104 acres of brackish marsh. The area was then planted with native vegetation.

After the marsh and plants were established in October 2015, the project has since been monitored following a prescribed monitoring plan. The five year evaluation will take place in the fall of 2020. At this time, the evaluation will determine the overall success and stability of the project based on the size of the marsh (spatial extent), the elevation of the marsh, the plant survival rate, the amount of vegetation cover of plantings, and the presence of invasive species. The trends observed and lessons learned from this project (and from other similar marsh creation projects) will be used to plan the construction of other marsh creation projects.

Davis Pond Freshwater Diversion: An Active Project Example. An example of an active project is the Davis Pond Freshwater Diversion structure

CPRA operates, monitors, and evaluates the Davis Pond Freshwater Diversion structure on a daily basis. CPRA uses the salinity readings from established monitoring stations in the Barataria Basin to adjust freshwater flow levels so that optimal salinity levels in the basin are maintained. CPRA monitors the basin's fish and wildlife populations as indicators of a healthy ecosystem and tracks land change with periodic aerial photography.



Photo courtesy of USACE **Davis Pond Freshwater Diversion**

INFORMATION ACCESS

ADVANCES IN TECHNOLOGIES HELP CONNECT PEOPLE WITH INFORMATION

LOUISIANA SAND/SEDIMENT RESOURCES DATABASE

LASARD was implemented prior to the 2012 Coastal Master Plan. Since that time, data availability has expanded to best serve the interests of coastal project managers and coastal communities, and data inputs have been organized into a comprehensive database. These advances have also improved coordination between project partners.

LASARD is part of the Louisiana Sediment Management Plan (LASMP), which is the overarching framework finalized in 2013 to help guide sediment resource inventory and applicability toward master plan project implementation. LASMP manages coordinated efforts with such stakeholders as the Bureau of Ocean Energy Management, USACE, the Gulf of Mexico Alliance, CWPPRA, and associated state agencies to avoid duplication of functions, to share sediment resource data, and to ensure compliance with environmental concerns.

Surficial sediment distribution maps have been developed for offshore coastal Louisiana and the Lower Mississippi River to help locate potential sand deposits and allow further investigation for borrow area development in the future. Through development of these maps, key sediment deposits can now be protected for future coastal restoration projects and utilized more effectively in coordination with supporting state and federal agencies.

In conjunction with LASMP, the Borrow Area Monitoring and Management (BAMM) program helps determine how best to manage sediment borrow areas for optimum usage while incurring the least environmental impact. The goals of BAMM are to develop general guidelines for developing criteria for location, delineation, and design of potential borrow areas in inland, riverine, and offshore environments for coastal restoration and

risk reduction projects in Louisiana. Another useful aspect of the BAMM program is to investigate the restrictions and regulations governing sediment borrow area design to determine their justification and ensure that restoration costs are managed effectively and efficiently.

COASTAL INFORMATION MANAGEMENT SYSTEM

Prior to the 2017 Coastal Master Plan update, an online and public accessible, geographic information system (GIS)-enabled data portal, called the Strategic Online Natural Resources Information System, functioned as CPRA's data management system. However, because data management needs have increased due to expanding responsibilities and improvements in data gathering capabilities, CPRA needed to significantly improve its data management and delivery capabilities. In 2013, through a partnership with The Water Institute of the Gulf, a Data Management Plan was formulated to address CPRA's data concerns. CPRA partnered with the USGS Wetland and Aquatic Research Center to produce the CIMS in an effort to redesign its data management and delivery capabilities. The new system is user friendly, improves agency transparency, and contains up-to-date information. CIMS provides users:

- Spatial, GIS-based access to CPRA's suite of projects, data, and information available through an interactive project map viewer
- Tabular database access to various information, such as hydrographic and surface elevation data from coastal monitoring stations
- Downloadable CPRA project reports library

Access CIMS at http://cims.coastal.la.gov/

One of the most recent additions to CIMS ha CIMS team continually updates the Master Plan been the Master Plan Data Viewer. This interactive Data Viewer as new data and other information tool enables the user to view potential flood risl to their community, in addition to viewing how becomes available. land loss affects coastal Louisiana under differen Access the Master Plan Data Viewer at master plan scenarios. There are also resource http://cims.coastal.louisiana.gov/masterplan/ to view 2017 Coastal Master Plan projects, socioeconomic data, and download documentation to



▲ FIGURE 6.4

Through our improved ability to synthesize and compile project information, CPRA has developed an interactive project map that includes information about coastal projects that are either completed or funded. Users can click on an individual project to access information about its estimated cost and acres of land benefited, and funding sources. The interactive map tool provides transparency about project information and enables residents to track the status of projects near their communities. Access the CIMS Interactive Project Map at http://cims.coastal.la.gov/MapHome.aspx

IS	
е	
k	
N	
۱t	
s	
<u>-</u>	

assist homeowners with steps to reduce risk. The

EXECUTIVE SUMMARY
CLARITY OF FOCUS
PROGRESS ON THE GROUND
DEVELOPING THE MASTER PLAN
2017 COASTAL MASTER PLAN
IMPLEMENTATION STRATEGY
LOOKING TO THE FUTURE

LEADING THE NATION

LOUISIANA IS A LEADER IN WATER RESOURCES AND PLANNING

THE WATER CAMPUS

Through a partnership between the State of Louisiana, the City of Baton Rouge, and the Baton Rouge Area Foundation, the Water Campus is being built on 35 acres along the Mississippi River, adjacent to downtown Baton Rouge. In only a few years' time, the number of researchers and support staff employed at the facility will expand to more than 4,000 from public, private, nonprofit, and academic sectors, including CPRA and many coastal researchers. More than 1.2 million square feet of laboratories, research facilities, and commercial space will enable them to carry out vital work – collaborating and developing innovative solutions for challenges that affect Louisiana's coastal communities and wetlands and then replicating successes to other coastal areas and communities across the world.

The initial phase of development includes the investment of \$45 million for the construction

of three facilities: the new office building for CPRA, a new headquarters for The Water Institute of the Gulf that is under construction, and the LSU Center for River Studies, which features one of the largest and most accurate physical river models in the world.

The Water Campus will be for more than science and engineering. Other types of firms are expected to occupy the space, taking advantage of its riverfront location along Nicholson Drive between downtown Baton Rouge and LSU and next to existing employment centers, alternative transportation, and an unburdened road network. In fact, the site was selected to further enrich Baton Rouge's cityscape by stimulating new growth downtown, which has already seen more than \$2 billion in comeback investments.

Learn more about the Water Campus at www.thewatercampus.org



Rendering courtesy of Commercial Properties Realty Trust Water Campus

CENTER FOR RIVER STUDIES

CPRA's new location at the Water Campus features Under the RESTORE Act, 80% of Deepwater the 45,000 square foot Center for River Studies Horizon Oil Spill civil penalties paid under the Federal Water Pollution Control Act after July 6, that is expected to open in 2017. Developed through a collaborative partnership between 2012 are directed to the Gulf Coast Restoration CPRA and LSU, the Center for River Studies is Trust Fund. The Trust Fund will dedicate 2.5% of an unprecedented effort to showcase Louisiana's those funds to the establishment of Centers of working delta, the state's coastal program, and Excellence in each of the five Gulf States. research dedicated to coastal restoration and The Water Institute of the Gulf, in collaboration river management. An exhibit hall includes with academic partners from Louisiana, submitted illustrations and interactive features to visualize a competitive proposal to CPRA and was selected and communicate the importance of the Mississippi as Louisiana's Center of Excellence, which is now River Delta, the impacts of Louisiana's coastal a separate program within the Institute's existing crisis, and the integrated restoration and risk organizational structure. The primary functions of reduction strategies being developed. The primary The Water Institute are to systematically develop focus of the Center for River Studies is to operate and implement the Center of Excellence program, one of the world's largest physical models of the administer a competitive grant program that rewards Mississippi River, which simulates approximately the best and most relevant research proposals, 14,000 square miles of the Lower Mississippi River and provide the appropriate coordination and from Donaldsonville to the mouth of the river and oversight to ensure success metrics are tracked the Gulf of Mexico. Engineers, coastal scientists, and achieved. and other researchers will be able to utilize this physical model to improve our understanding Through the Center of Excellence, more than \$10 of how natural systems function and to generate million will be available over the next decade information that will further help decision makers to support research focused on advancing identify river and delta management strategies. implementation of the master plan, specifically research projects that relate to coastal sustainability, ecosystem research, monitoring, and economic arowth.



Rendering courtesy of Mougeot Architecture **Mississippi River Model**

CENTER OF EXCELLENCE

Learn more about the Center of Excellence at www.la-coe.org



COASTAL INNOVATIVE PARTNERSHIP PROGRAM

In 2013, CPRA launched a collaborative program administered by The Water Institute of the Gulf to provide an avenue for identification of coastal innovations. The Coastal Innovative Partnership Program (CIPP) solicits and evaluates innovative concepts, technologies, and techniques that are intended to support master plan projects. CPRA looks for innovations that are shovel-ready and would improve existing project methods, technologies or strategies, and overall project performance. This program allows interested participants to submit proposals to be screened by an expert panel of engineers and scientists through a two-tiered application process. In total, 91 innovative concepts have been submitted through the CIPP program in its brief three year history, with eight proposals receiving full endorsement - for example, oyster reef building techniques, floating breakwaters, and vegetation shields to protect levees and embankments.

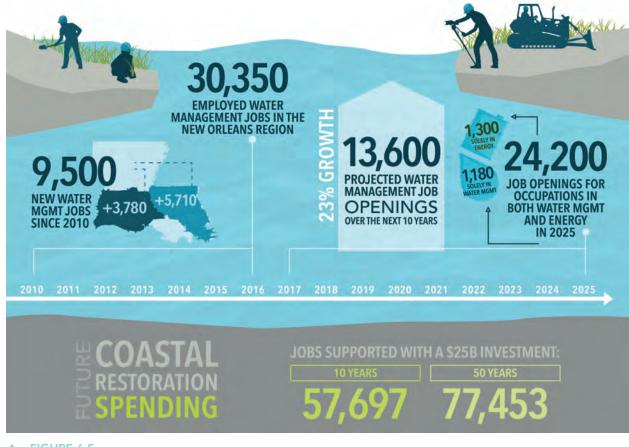
Learn more about CIPP at http://thewaterinstitute. org/innovation

COASTAL SCIENCE ASSISTANTSHIP PROGRAM

The Coastal Science Assistantship Program (CSAP) was originally formed in 2008 as an avenue to improve applied coastal ecosystem restoration research while also providing potential job applicants with relevant work experience. Administered for CPRA by Louisiana Sea Grant, CSAP annually awards up to four assistantships to support Master of Science students for up to three years whom are both enrolled full-time at Louisiana colleges/universities and involved in science or engineering research relevant to Louisiana coastal protection and restoration efforts. Some of the current priority research needs include project engineering and design, decision-support tools, predictive models, and uncertainties in future environmental conditions. Students must complete 240 hours of internship, provide a copy of their completed thesis, and deliver a presentation on their research findings to CPRA staff upon completion of their research. Since 2008, 35 Louisiana Master of Science students have been supported and over 6,000 internship hours completed. In addition to financial assistance, students are also rewarded with valuable on-the-job training that will help contribute to their future professional success.

Learn more about CSAP at http://www.laseagrant. org/research/student-research/csap/

GENERATING A WORKFORCE There are two main job sectors in Louisiana that will see an increase in available job opportunities Louisiana's master plan not only impacts coastal in the near-future: water management and energy. protection and restoration activities but also benefits Within the New Orleans region alone, an estimated Louisiana's coastal workforce. A 2011 Louisiana 24,000 job opportunities will be created in these Workforce Commission report on coastal restoration two job sectors by 2025. Water management alone spending in Louisiana found that coastal restoration is projected to see 13,632 job openings over the expenditures in 2010 directly created 4,880 jobs next 10 years ranging from civil engineers and and indirectly created an additional 4,020 jobs. operations managers to analysts and construction The study also examined both the direct and laborers. Additionally, out of those 24,000 job indirect economic benefits of coastal restoration openings, nearly 6,600 will be middle-skill water spending against an annual future low spending management jobs. Middle-skill jobs are those that estimate of \$400 million and a high spending generally require some education and training estimate of \$750 million. Including indirect jobs, beyond high school but less than a bachelor's the future spending estimates reported a range degree.⁴ The 2015 Coastal Index published by the of total employment impact from 5,510 to 10,320 Data Center noted that within the New Orleans jobs annually. The total economic output from this region, more than 9,500 water management jobs projected employment, including wages and value were gained from 2010 to 2014. added, ranged from \$700 million to \$1.3 billion.



▲ FIGURE 6.5

As CPRA and other partners continue to increase coastal restoration and protection activities, the attributable economic benefits in jobs, spending, and value will continue to increase.^{20, 21, 22}

IN FEBRUARY 2016, A PUBLICATION FROM RESTORE THE **MISSISSIPPI RIVER DELTA INDICATED THAT WATER MANAGEMENT** NOW REPRESENTS THE LARGEST INDUSTRY DRIVER IN SOUTHEAST LOUISIANA AND IS ONLY SECOND TO THE OIL AND GAS INDUSTRY IN SOUTHWEST LOUISIANA. COMBINED, THESE TWO REGIONS REPRESENT 76% OF THE STATE'S ECONOMY IN SHEER NUMBER OF JOBS.

EXECUTIVE SUMMARY

PROGRESS ON THE GROUND

IMPLEMENT

CONTINUOUS EVOLUTION

THE ONGOING EVOLUTION OF THE MASTER PLAN PROCESS

The master plan is Louisiana's comprehensive framework for implementing large-scale restoration and risk reduction projects that provide benefits to the coast wide landscape. The plan focuses largely on key issues over which the State of Louisiana has authority and jurisdiction; however, we realize that bolder actions are needed to improve the sustainability and resilience of our coast. The 2017 Coastal Master Plan builds on what has come before and sets a path for the future. Through the collaborative partnerships and adaptive management processes described in this plan, we will continue to advance our understanding, tools, and strategies.

THE IMPORTANCE OF MANAGING THE **MISSISSIPPI RIVER**

We believe a healthy deltaic system supports all river uses and the river should be managed for ecosystem restoration, navigation, and flood risk reduction holistically. Also, we need a management plan that does not simply identify points of conflict as they arise, but anticipates them, and proactively seeks to implement mutually beneficial solutions. A holistic management plan for the Mississippi River that equally considers all river uses is only possible with the collaboration of all relevant stakeholder groups and local, state, and federal government agencies.

The Future Without Action conditions illustrated in this master plan present important questions about the future of some key activities on the coast. The long-term viability of the river as a navigation channel has been in active discussion, and many are thinking about how the river can be used to meet multiple purposes. As described in Chapter 5, CPRA and various public, private, and academic institutions have interest in developing ways to maximize restoration of a functioning deltaic

system (land building and natural habitats) in areas adjacent to the Mississippi River while continuing to meet the needs of navigation, flood risk reduction, and coastal industries and communities. As those efforts proceed and we learn more about the design of sediment diversions, the relationship between Mississippi River management and the future of our coastal ecosystems, communities, and economies will become more clear.

NEW INITIATIVE: LOWERMOST MISSISSIPPI **RIVER MANAGEMENT**

This large-scale three year program was selected by the Gulf Coast Ecosystem Restoration Council in 2015 as part of its first Funding Priorities List. The goal of the planning effort, to be undertaken jointly by the State of Louisiana and USACE, is to build the technical knowledge base needed to develop a plan that moves the nation toward a more holistic management scheme for the Lower Mississippi River. The idea is to advance the science developed under the LCA River and Delta Study to form the foundation for future river management analysis by creating an integrated science-based management strategy for the Lower Mississippi River with the goal of improving navigation, reducing flood risk, and providing for a more sustainable deltaic ecosystem.

This initiative is one of the ways CPRA and its partners, including USACE and The Water Institute of the Gulf, will continue to maintain and develop a suite of river models to further investigate and inform decisions for beneficial future river management. We aim to improve upon landscape analysis in relation to storm surge impacts, enhance capabilities to measure subsidence, and further evaluate the use of channel maintenance dredging. The predictive modeling tools will also be used to continuously evaluate suites of projects, including additional diversions, dedicated dredging, and navigation projects.

THE CHANGING COURSE COMPETITION

Course can be found at http://changingcourse.us/



IDENTIFYING INNOVATIVE PROJECT CONCEPTS AND A BIGGER BOLDER EFFORT TO RESTORE **OUR COAST**

The restoration and risk reduction projects evaluated for the master plan are either those that have been proposed through existing plans and programs such as CWPPRA or those that were submitted directly to CPRA as part of the 2017 Coastal Master Plan project development process. We realize that new information may become available that alters the effectiveness of some of those projects and that there are potentially other innovative project concepts that have not yet been considered. Identifying these projects and concepts is an important next step in the master planning process. To that end, those concepts and certain elements of this plan need to be further refined to assist areas of the coast with recognized critical needs. One example is in upper Plaquemines Parish where some information suggests the Oakville to La Reussite (Jesuit Bend) project may be less costly than originally thought. There is not universal agreement on this, but the concept warrants further evaluation. Another involves the Biloxi Marsh Complex for which recently evaluated specific information suggests local factors (e.g., subsidence, accretion) may result in the area performing better and lasting longer than current estimates suggest. As such, CPRA will continue the Project Development and Implementation Program coordinated with our adaptive management program through which projects like this can be further developed using refined and improved information. This was done for the Lake Pontchartrain Barrier and Upper Barataria Risk Reduction projects, which were developed for consideration in the 2017 Coastal Master Plan. A radical shift in the coastal landscape resulting from a major hurricane, for example, may also require changes to the master plan. Any such projects, whether dictated by new information, technical innovation, or natural disaster, will be thoroughly and adequately analyzed, closely adhere to the guidelines presented in this plan, and be subject to approval by the CPRA Board.

To date, the way we think about projects and solutions has been contingent upon our understanding of

past and present conditions. Each new study on global sea level rise projections seems to report a more dire future than the previous study. We acknowledge we need to adapt the ways we frame our thinking on projects and their attributes to address what are anticipated to be drastically changing future conditions. We will continue work with our partners to identify innovative project concepts that have not yet been considered. In analyzing past trends of land loss, subsidence, and sea level rise, and in looking at future predictions, we must look at bigger and bolder projects to effect meaningful change on our coast. We must use all available tools to improve the sustainability of our coast while maximizing the use of our major river sediment resources.

PLANNING AHEAD FOR CHANGING RISK

CPRA's Flood Risk and Resilience Program developed a risk reduction strategy that coordinates state resources and prioritizes areas of high risk, while allowing parishes to play a lead role in implementing projects and selecting specific structures to be mitigated. The program is intended to take advantage of nonstructural project funding outside federal grant programs in order to maximize flexibility and speed the implementation of shovel-ready projects that further comprehensive coastal risk reduction goals. The program considers future estimates of sea level rise and increases in flood depths in its design of nonstructural projects. Nonstructural projects recommended for the initial implementation period (years 1 to 30) are designed to mitigate the impacts of flood depths occurring 10 years into the future, while nonstructural projects selected in the last implementation period (years 31 to 50) are designed to mitigate the impacts of flood depths occurring 25 years into the future. Thus, nonstructural projects are designed to consider future flood depths and environmental conditions so that our communities are planning ahead and mitigating their homes to the highest standards.

In some cases, communities may want to consider retreating from flood prone areas, and analysis from the master plan can greatly assist those communities in planning for near-term and longterm decisions on how best to adapt. Planning for, finding funding solutions, and execution of evolving. Furthermore, the landscapes, populations, efforts like community-scale relocation will require and industries whose futures we seek to preserve are also continually evolving. Our efforts do not end collaboration and close coordination between with approval of this document by the Louisiana community members, state and local agencies, funding entities, and other stakeholders. It must Legislature. In fact, our efforts will continue in earnest – this is a plan of action. We work with be driven from the community-level up and be supported with data, financing, and management. urgency to implement master plan projects and CPRA is committed to working with communities, programs, but we will continue to engage and other state agencies, and foundations to understand listen to our communities so that their challenges their needs and to identify appropriate adaptive and concerns are better understood, and proposed solutions to meet those needs. solutions are developed to specifically address those concerns. It is how we ensure each master THE 2022 COASTAL MASTER PLAN plan evolves to meet the changing needs of our coast.

This document is the five year update of the master plan. It is a living document and we recognize that the science upon which it is based is continually



Photo courtesy of Lindsey Janies Photography Grand Isle, LA

State of the second



ACKNOWLEDGEMENTS

We would like to offer our thanks to the participants of the 2017 Coastal Master Plan Framework Development Team; the Communities, Fisheries, Landowner, Energy and Industry, and Navigation Focus Groups; the Science and Engineering Board; the Predictive Models and Resiliency Technical Advisory Committees; and the Predictive Modeling Team who shared their expertise and perspectives on Louisiana's coastal protection and restoration issues.

Framework Development Team

Todd Baker, Louisiana Department of Wildlife and Fisheries – Wildlife Andrew Barron, Barataria-Terrebonne National Estuary Program Sam Bentley, Louisiana State University Coastal Studies Institute Cary Bergeron, Parish Representative - Central Mart Black, Parish Representative - Central Dan Borne, Louisiana Chemical Association Dwayne Bourgeois, Levee District Representative Ryan Bourriaque, Parish Representative – West Ron Boustany, U.S. Department of Agriculture – Natural Resources Conservation Service Mike Carloss, Ducks Unlimited Stephen Carville, Louisiana Mid-Continent Oil and Gas Association Darryl Clark, U.S. Fish and Wildlife Service Sidney Coffee, America's Wetland Foundation Laurie Cormier, Parish Representative - West David Cresson, Coastal Conservation Association Louisiana Lanor Curole, United Houma Nation Cynthia Duet, National Audubon Society Paul Frey, Louisiana Landowners Association Karen Gautreaux, The Nature Conservancy Henry Graham, Louisiana Chemical Association Tyler Gray, Louisiana Mid-Continent Oil and Gas Association Matt Gresham, Port of New Orleans Clint Guidry, Louisiana Shrimp Association Billy Guste, Louisiana Department of Wildlife and Fisheries – Fisheries * Richard Hartman, National Oceanic and Atmospheric Administration - National Marine **Fisheries Services**

Brad Inman, U.S. Army Corps of Engineers Quin Kinler, U.S. Department of Agriculture -Natural Resources Conservation Service Scott Kirkpatrick, Coast Builders Coalition Alexander Kolker, Tulane University Ryan Lambert, Louisiana Charter Boat Association Mel Landry, National Oceanic and Atmospheric Administration - Habitat Restoration Division Merritt Lane, Canal Barge Co., Inc. Greg Linscombe, Continental Land and Fur John Lopez, Lake Pontchartrain Basin Foundation Keith Lovell, Louisiana Department of Natural Resources - Office of Coastal Management Simone Maloz, South Louisiana Economic Council Michael Massimi, Barataria-Terrebonne National Estuary Program Sherri McConnell, Louisiana Economic Development Earl Melancon, Louisiana Sea Grant Mandi Mitchell, Louisiana Economic Development Spencer Murphy, Canal Barge Co., Inc. David Muth, National Wildlife Federation Ken Naguin, Louisiana Association of General Contractors Donna O'Dell, Parish Representative - East Ronald Paille, U.S. Fish and Wildlife Service George Ramseur, Mississippi Department of Marine Resources - Coastal Restoration and **Resilience** Office Larry Rase, Louisiana River Pilots Association

Mark Riley, Governor's Office of Homeland Security and Emergency Preparedness deEtte Smythe, Parish Representative - East Jim Stark, Gulf Intracoastal Canal Association Leslie Suazo, Ducks Unlimited Glenn Thomas, Louisiana Department of Wildlife and Fisheries – Fisheries Jim Tripp, Environmental Defense Fund Robert Twilley, Louisiana Sea Grant Patty Whitney, Bayou History Center Steve Wilson, Association of Levee Boards of Louisiana Mark Wingate, U.S. Army Corps of Engineers Marnie Winter, Parish Representative - East

Focus Groups

Community Focus Group

Mary Biegler, Bayou Grace Community Services Lanor Curole, United Houma Nation Theresa Dardar, Pointe-au-Chien Indian Tribe Chief Thomas Dardar, United Houma Nation Bette Billiot, United Houma Nation Rob Gorman, Catholic Charities of the Diocese of Houma-Thibodaux Rosa Herrin, Oxfam Telley Madina, Oxfam Diem Nguyen, Mary Queen of Vietnam **Community Development Corporation** Sandy Nguyen, Coastal Communities Consulting, Inc. Chief Shirell Parfait-Dardar, Grand Caillou/Dulac Band of Biloxi-Chitimacha-Choctaw Rachel Pickens, Lower 9th Ward Center for Sustainable Engagement and Development Stephanie Rodrigue, Cameron Community Representative Patty Whitney, Bayou History Center Maryal Mewherter, Bayou Interfaith Shared Community Organizing

Fisheries Focus Group

George Barisich, United Commercial Fisherman's
Association
Daryl Carpenter, Recreational Saltwater Fishing
Task Force
David Cresson, Coastal Conservation Association
Louisiana
Daniel Edgar, Wild Caught Crawfish Industry
Clint Guidry, Louisiana Shrimp Association
Billy Guste, Louisiana Department of Wildlife and
Fisheries *
Richard Hartman, National Oceanic and
Atmospheric Administration – National Marine
Fisheries Service
Ryan Lambert, Louisiana Charter Boat Association
Ronald Paille, U.S. Fish and Wildlife Service
Brad Robin, Oyster Task Force
John Tesvich, Oyster Task Force
Glenn Thomas, Louisiana Department of Wildlife
and Fisheries
Borden Wallace, Menhaden Industry

Landowner Focus Group

Tim Allen, Apache Louisiana Minerals LLC
Todd Baker, Louisiana Department of Wildlife and
Fisheries
Mike Benge, Delacroix Corporation
James Caillouet, Caillouet Land Corporation
Jay Caillouet, Caillouet Land Corporation
Chad Courville, Miami Corporation
Cynthia Duet, Audubon/Rainey Alliance
Paul Frey, Louisiana Landowners Association
James Harris, U.S. Fish and Wildlife Service
JP Hebert, St. Mary Soil and Water Conservation
District
Quin Kinler, Natural Resources Conservation
Service
Greg Lier, Rathborne Land Company
Greg Linscombe, Continental Land and Fur
Doug Miller, Sweetlake Land & Oil

Martin Miller, Miller Properties Randy Moertle, McIlhenny Corp./Biloxi Marsh Amanda Phillips, Edward Wisner Donation Phil Precht, Conoco-Phillips David Richard, Stream Family Ltd. Sherrill Sagrera, Sagrera Property John Stacy, Lacassane Company Rudy Sparks, Williams, Inc. Glenn Vice, The J.M. Burguires Co.

Energy and Industry Focus Group

David Ayers, Cheniere Gifford Briggs, Louisiana Oil and Gas Association Dave Cagnolatti, Phillips 66 Stephen Carville, Louisiana Mid-Continent Oil and Gas Association Tim Croxdale, Strategic Petroleum Reserve Dennis Dawsey, Entergy Rochelle Dugas, LOOP LLC Felicia Frederick, Chevron Justin Furnace, Hilcorp Henry Graham, Louisiana Chemical Association Tyler Gray, Louisiana Mid-Continent Oil and Gas Association Hugo Gutierrez, Marathon Oil Mike Hayes, Sasol Phyllis Holifield, Citgo Brian Landry, Louisiana Association of Business and Industry Chip Little, Colonial Pipeline Thomas McNulty, Spectra Will Nipper, Dow Fred Palmer, Shell Phil Precht, Conoco Phillips Lisa Reed, Strategic Petroleum Reserve Ian Voparil, Shell

Navigation Focus Group

Joe Accardo, Ports Association of Louisiana David Allain, Port of West St. Mary Sharon Balfour, Department of Transportation and Development – Intermodal Transportation

Chett Chaisson, Greater Lafourche Port Commission Z. David Deloach, Louisiana Association of Waterways and Shipyards Sean Duffy, Louisiana Maritime Users Association A.J. Gibbs, Crescent Port Pilots Karl Gonzales, Greater New Orleans Barge Fleeting Association Matt Gresham, Port of New Orleans Steve Hathorn, New Orleans-Baton Rouge Steamship Pilots Association Channing Hayden, Port of Lake Charles Lynn Hohensee, Port of West Calcasieu Merritt Lane, Canal Barge Company Michael Miller, Associated Branch Pilots Spencer Murphy, Canal Barge Company Steve Paquette, Federal Pilots Mike Park, U.S. Army Corps of Engineers -Mississippi Valley Division John Pennison, Plaquemines Port Craig Romero, Port of Iberia Jim Stark, Gulf Intracoastal Canal Association Mac Wade, Port of Morgan City

Science & Engineering Board

Dan Childers, Arizona State University Margaret Davidson Carl Friedrichs, Virginia Institute of Marine Science, William & Mary William Fulton, Rice University Ed Houde, University of Maryland Jen Irish, Virginia Tech Sandra Knight, WaterWonks, LLC Mike Orbach, Duke University Len Shabman (Chair), Resources for the Future Marius Sokolewicz, Royal Haskoning

Technical Advisory Committees

Predictive Models

John Callaway, University of San Francisco Scott Hagen, Louisiana State University Courtney Harris, Virginia Institute of Marine Sciences Wim Kimmerer, San Francisco State University Mike Waldon, U.S. Fish and Wildlife Services (retired)

Resiliency

Daniel Aldrich, Northeastern University Diane Austin, University of Arizona Gavin Smith, University of North Carolina Dan Zarrilli, City of New York, Mayor's Office of **Recovery and Resiliency**

2017 Coastal Master Plan Modeling Team

Angelina Freeman, Coastal Protection & **Restoration Authority** Mandy Green, Coastal Protection & Restoration Authority Ed Haywood, Coastal Protection & Restoration Authority Mark Leadon, Coastal Protection & Restoration Authority David Lindquist, Coastal Protection & Restoration Authority Jim Pahl, Coastal Protection & Restoration Authority Melanie Saucier, Coastal Protection & Restoration Authority Mead Allison, The Water Institute Melissa Baustian, The Water Institute Scott Hemmerling, The Water Institute Ann Hijuelos, The Water Institute * Alaina Owens Grace, The Water Institute Ehab Meselhe, The Water Institute Leland Moss, The Water Institute

Cyndhia Ramatchandirane, The Water Institute Denise Reed, The Water Institute Ben Roth, The Water Institute * Yushi Wang, The Water Institute Eric White, The Water Institute Brendan Yuill, The Water Institute John Atkinson, Arcadis Zach Cobell, Arcadis Brian Lindawson, Arcadis Hugh Roberts, Arcadis Haihong Zhao, Arcadis Rachel Costello, RAND Corporation Jordan Fischbach, RAND Corporation David Johnson, RAND Corporation Kenneth Kuhn, RAND Corporation Ricardo Sanchez, RAND Corporation Chuck Stelzner, RAND Corporation Ioannis Georgiou, University of New Orleans Mark Kulp, University of New Orleans Alex McCorquodale, University of New Orleans Meg O'Connell, University of New Orleans Jeff Shelden, Moffatt & Nichol Holly Beck, United States Geological Survey – National Wetlands Research Center Brady Couvillion, United States Geological Survey - National Wetlands Research Center Bill Sleavin, United States Geological Survey - National Wetlands Research Center Gregg Snedden, United States Geological Survey - National Wetlands Research Center Hardin Waddle, United States Geological Survey - National Wetlands Research Center Hongging Wang, United States Geological Survey - National Wetlands Research Center Q. Jim Chen, Louisiana State University James Cowan, Louisiana State University Jay Geaghan, Louisiana State University Robert Romaire, Louisiana State University AgCenter Michael Poff, Coastal Engineering Consultants Zhifei Dong, Chicago Bridge and Iron

Samantha Danchuk, Chicago Bridge and Iron * Morjana Signorin, Chicago Bridge and Iron Gordon Thomson, Chicago Bridge and Iron * Dirk-Jan Walstra, Deltares

Whitney Broussard, University of Louisiana -Lafayette

Paul Leberg, University of Louisiana – Lafayette Scott Dyke-Sylvester, University of Louisiana -Lafayette

Emad Habib, University of Louisiana – Lafayette Mark Hester, University of Louisiana – Lafayette David Horaist, University of Louisiana – Lafayette Jenneke Visser, University of Louisiana – Lafayette Jonathan Willis, University of Louisiana -

Lafayette *

Gary Shaffer, Southeastern University of Louisiana Stokka Brown, Moffatt and Nichol * Buddy Clairain, Moffatt and Nichol Mark Dortch, Moffatt and Nichol Zhanxian 'Jonathan' Wang, Moffatt and Nichol Shaye Sable, Dynamic Solutions Kristy Lewis, George Mason University * Kim de Mutsert, George Mason University Jeroen Steenbeek, Ecopath Research and Development Consortium Joe Buszowski, Ecopath Research and Development Consortium Scott Milroy, University of Southern Mississippi Mallory Rodrigue, Fenstermaker * Jenni Schindler, Fenstermaker *

Master Plan Delivery Team

The 2017 Coastal Master Plan was developed by an interdisciplinary team from CPRA and the private sector.

Ashley Cobb, Coastal Protection & Restoration Authority Andrea Galinski, Coastal Protection & Restoration Authority Mandy Green, Coastal Protection & Restoration Authority Bren Haase, Coastal Protection & Restoration Authority Raynie Harlan, Coastal Protection & Restoration Authority Zach Rosen, Coastal Protection & Restoration Authority Melanie Saucier, Coastal Protection & Restoration Authority Karim Belhadjali, Coastal Protection & Restoration Authority * Nick Speyrer, Emergent Method David Groves, RAND Corporation Denise Reed, The Water Institute Brett McMann, Arcadis

Additional Contributors

Adaptive Management

Rick Raynie, Coastal Protection & Restoration Authority

Data Management

Ed Haywood, Coastal Protection & Restoration Authority Chuck Villarrubia, Coastal Protection & **Restoration Authority** Marc Comeaux, United States Geological Survey Craig Conzelmann, United States Geological Survey Blaire Hutchison, United States Geological Survey Anthony Kuczynski, United States Geological Survey Rocky Wager, United States Geological Survey

Document Writing/Layout

Amy Clipp, Amy Clipp Consulting Brittany Gentile, Emergent Method Cathy Beynon, Arcadis Margaret Thurston-Coffey, Arcadis Susan Phelps Larcher, Arcadis Susan Tauro, Arcadis

Suggested Citation:

Coastal Protection and Restoration Authority of Louisiana. 2017. Louisiana's Comprehensive Master Plan for a Sustainable Coast. Coastal Protection and Restoration Authority of Louisiana. Baton Rouge, LA.

Flood Risk and Resilience Program

James Cottone, Arcadis Carly Foster, Arcadis Aaron Henderson, Arcadis

Outreach and Engagement

Alyson Gaharan, Emergent Method Phillip LaFargue, Emergent Method

Planning Tool

Christina Panis, RAND Corporation Ricardo Sanchez, RAND Corporation

Project Definition

Kent Bollfrass, Coastal Protection & Restoration Authority Austin Feldbaum, Coastal Protection & Restoration Authority Tye Fitzgerald, Coastal Protection & Restoration Authority Russ Joffrion, Coastal Protection & Restoration Authority Wes Leblanc, Coastal Protection & Restoration Authority Glenn Ledet, Coastal Protection & Restoration Authority Rudy Simoneaux, Coastal Protection & Restoration Authority Jas Singh, Coastal Protection & Restoration Authority Mike Schulze, Arcadis Kerri Smyth, Arcadis Heather Sprague, Arcadis

* Team member is no longer with the company.

TABLES, FIGURES, & CITATIONS

Tables

Chapter 4

Southwest Coast Projects	
Central Coast Projects	
Southeast Coast Projects	

Figures

Executive Su	mmary	
Figure ES.1	Projects Completed or Funded for Construction	ES-4-5
Figure ES.2	Predicted Land Change Over the Next 50 Years With No Additional Action	ES-6-7
Figure ES.3	Predicted Future Risk from a 100-Year Flood Event With No Additional Action	ES-8-9
Figure ES.4	Working Coast Infographic	ES-12
Figure ES.5	2017 Coastal Master Plan	ES-14-15
Figure ES.6	Potential Land Gained/Maintained Over Time: Future With Action, Medium	
	Environmental Scenario	ES-17
Figure ES.7	Expected Annual Damage: Medium Environmental Scenario	ES-17
Figure ES.8	Funding by Project Type	ES-19
Figure ES.9	Master Plan Data Viewer	ES-20
Chapter 1		
Figure 1.1	Our Commitment	30-31
Chapter 2	Consulated On acting and Entropy Presidents	24.20
Figure 2.1	Completed, Ongoing, and Future Projects	
Chapter 3		
Figure 3.1	Outreach and Engagement Infographic.	
Figure 3.2	2017 Coastal Master Plan Development Process	
Figure 3.3	Nonstructural Project Types and Associated Flood Depths	6/
Figure 3.4	Geographic Distribution of Projects Considered for Inclusion in the 2017 Coastal Master	
	Plan	
Figure 3.5	Conceptual Overview of the Integrated Compartment Model	
Figure 3.6	Comparison of Sea Level Rise Predictions Used to Inform the Master Plan	
Figure 3.7	Environmental Drivers and Values Used in Scenarios	
Figure 3.8	Potential Land Loss Over the Next 50 Years	
Figure 3.9	Predicted Land Change Over the Next 50 Years: Low Environmental Scenario	
Figure 3.10	Predicted Land Change Over the Next 50 Years: Medium Environmental Scenario	
Figure 3.11	Predicted Land Change Over the Next 50 Years: High Environmental Scenario	
Figure 3.12	Expected Annual Damage From Flooding Over the Next 50 Years	
Figure 3.13	Predicted Future Risk from a 100-Year Flood Event: Low Environmental Scenario	
Figure 3.14	Predicted Future Risk from a 100-Year Flood Event: Medium Environmental Scenario	
Figure 3.15	Predicted Future Risk from a 100-Year Flood Event: High Environmental Scenario	77
Chapter 4		
Figure 4.1	2017 Coastal Master Plan	
Figure 4.2	Funding by Project Type	
Figure 4.3	Potential Land Gained/Maintained Over Time: Future With Action, Medium Environmental Scenario	97
Figure 4.4	Coast Wide Land Benefits	98-99
Figure 4.5	Expected Annual Damage: Medium Environmental Scenario	100
Figure 4.6	High Performing Risk Reduction Projects	101
Figure 4.7	Coast Wide Risk Reduction	102-103
Figure 4.8	Potential Land Gained/Maintained Over Time: Future With Action, High Environmental	
	Scenario	
Figure 4.9	Expected Annual Damage: High Environmental Scenario	
Figure 4.10	Land Gained and Maintained Under the High Environmental Scenario	

4.11	Flood Depth Reduction Under the High
4.12	Southwest Coast Projects
4.13	Central Coast Projects
4.14	Southeast Coast Projects
r 5	

Chapter 5 Figure 5

Figure

Figure Figure Figure

5.1	2017	Nonstructural	Projects

Chapter 6

Figure 6.1	CPRA's Adaptive Management Plan A
Figure 6.2	Timeline of Adaptive Management Ac
Figure 6.3	Adaptive Management Activities at th
Figure 6.4	CIMS Interactive Project Map
Figure 6.5	Water Management Jobs Infographic

Citations

- ¹ Couvillion, B.R., J.A. Barras, G.D. Stever, W. Sleavin, M. Fischer, H. Beck, N. Trahan, B. Griffin, and D. Heckman. Land Area Change in Coastal Louisiana from 1932 to 2010. U.S. Geological Survey Scientific Investigations Map 3164, scale 1:265,000, 12 p. pamphlet.
- ² Holcomb, S. R., A. Bass, C. Reid, M. Seymour, N. Lorenz, B. Gregory, S. Javed, and K. Balkum. (2015). Louisiana Wildlife Action Plan. Louisiana Department of Wildlife and Fisheries. Baton Rouge, LA.
- ³ Batker, D., I. Torre, R. Costanza, P. Swedeen, J. Day, R. Boumans, and K. Bagstad. (2010). Gaining Ground. Wetlands, Hurricanes and the Economy: The Value of Restoring the Mississippi River Delta. Earth Economics. Tacoma, WA. ⁴ Greater New Orleans, Inc. (2016). State of the Sector: Water Management 2016. Greater New Orleans, Inc. Reginal Economic
- Development. www.gnoinc.org/stateofthesector_water.pdf. ⁵ National Oceanic and Atmospheric Administration. (2015) Fisheries of the United States, 2015, U.S. Commercial Fishery Landings. NOAA Office of Science and Technology, National Marine Fisheries Service. https://www.st.nmfs.noaa.gov/Assets/commercial/ fus/fus15/documents/02_Commercial2015.pdf.
- ⁶ Richardson, J.A., and R.L. Heidelberg. (2012). The Economic Impact of the Ports of Louisiana. Prepared for the Ports Association of Louisiana. Louisiana State University, Baton Rouge, LA.
- ⁷ The Port of New Orleans. (2016). Port Facts. The Port of New Orleans. Accessed 12 December 2016. portno.com/Port_Facts. ⁸ United States Department of Homeland Security. (2011). Louisiana Highway 1/Port Fourchon Study. Office of Infrastructure
- Protection. Washington, D.C. nimsat.org/sites/nimsat/files/Final%20Report.pdf. ⁹ Loren C. Scott & Associates, Inc. (2014). The Economic Impact of Port Fourchon: An Update. Prepared for The Greater Lafourche Port Commission in association with CB&I Government Solutions, Inc. Galliano, LA.
- ¹⁰ Barnes, S., C. Bond, N. Burger, K. Anania, A. Strong, S. Weilant, and S. Virgets. (2015). Economic Evaluation of Coastal Land Loss in Louisiana. Prepared by the Louisiana State University, Economics & Policy Research Group and The RAND Corporation for the Louisiana Coastal Protection and Restoration Authority.
- ¹¹ Louisiana Department of Wildlife and Fisheries. (2011) Louisiana's Commercial and Recreational Coastal Fisheries. ¹² Samuel R. H., B.A. Amity, C.S. Reid, M.A. Seymour, N.F. Lorenz, B.B. Gregory, S.M. Javed, and K.F. Balkum. (2015) Louisiana Wildlife Action Plan. Louisiana Department of Wildlife and Fisheries. Baton Rouge, LA.
- ¹³ Louisiana Seafood. (n.d.). Industry. Louisiana Seafood. Accessed 4 March 2016. http://www.louisianaseafood.com/industry. ¹⁴ U.S. Army Corps of Engineers. (2017) 2014 Waterborne Commerce of the United States. USACE Navigation Data Center, Waterborne Commerce Statistics Center. Accessed 27 March 2017. http://www.navigationdatacenter.us/wcsc/wcsc. htm#2014%20Waterborne%20Commerce%20of%20the%20United%20States%20(WCUS).
- ¹⁵ United States Census Bureau. (2016). Foreign Trade: State Exports from Louisiana. Top 25 6-digit HS Commodities Based on 2015 Dollar Value. Accessed 16 February 2017. http://www.census.gov/foreign-trade/statistics/state/data/la.html. ¹⁶ United States Energy Information Administration. (2017). Louisiana State Profile and Energy Estimates: Profile Overview. Accessed 15 February 2017. http://www.eia.gov/state/?sid=LA.
- ¹⁷ United States Energy Information Administration (2017). Underground Natural Gas Storage Capacity. Total Number of Existing Fields. Accessed 15 February 2017. http://www.eia.gov/dnav/ng/ng_stor_cap_a_EPG0_SAD_Count_a.htm.
- 18 Greater Baton Rouge Business Report. (February 16, 2016). LNG exporting projects in south Louisiana continue to steam ahead. Accessed 15 February 2017. https://www.businessreport.com/business/lng-exporting-projects-continue-steam-ahead. ¹⁹ Greater New Orleans, Inc. (n.d.) Industry Sectors. Greater New Orleans, Inc. Regional Economic Development. Retrieved 4 March
- 2016. http://gnoinc.org/industry-sectors/.
- ²⁰ Louisiana Economic Development. (2016). Louisiana Coastal Parishes Major Projects Projects over \$1 Million 2008-2015. Total Capital Expenditures by Parish. Business Intelligence Division. Baton Rouge, LA. ²¹ Louisiana Workforce Commission. (2011). Coastal Restoration Spending in Louisiana: Economic Impact Analysis. Baton Rouge, LA. business.lsu.edu/Economics-and-Policy-Research-Group/Green%20Jobs%20Project/Coastal%20Restoration%20
- Spending%20in%20Louisiana.pdf. ²² CSRS and Taimerica Management Co. (2015). Economic Impact Study of the Calcasieu Ship Channel. Prepared for the
- Lake Charles Harbor and Terminal District. http://www.portlc.com/wp-content/uploads/2015/10/Economic-Impact-Study_ Final_20151015.pdf.

gh Environmental Scenario	
-	
	138-139
ctivities	
ctivities in the Master Plan	
e Project Level	

LOUISIANA'S COMPREHENSIVE MASTER PLAN FOR A SUSTAINABLE COAST



Coastal Protection and Restoration Authority of Louisiana

coastal.louisiana.gov